

### Strategic Planning Committee

27 January 2021

#### 6a) 20/01938/OUT Land at Semington Road, Melksham, Wiltshire

Outline planning permission for up to 144 dwellings with informal and formal open space, associated landscaping and vehicular and pedestrian accesses off Semington Road. All matters reserved except for principal means of access.

Recommendation: ??







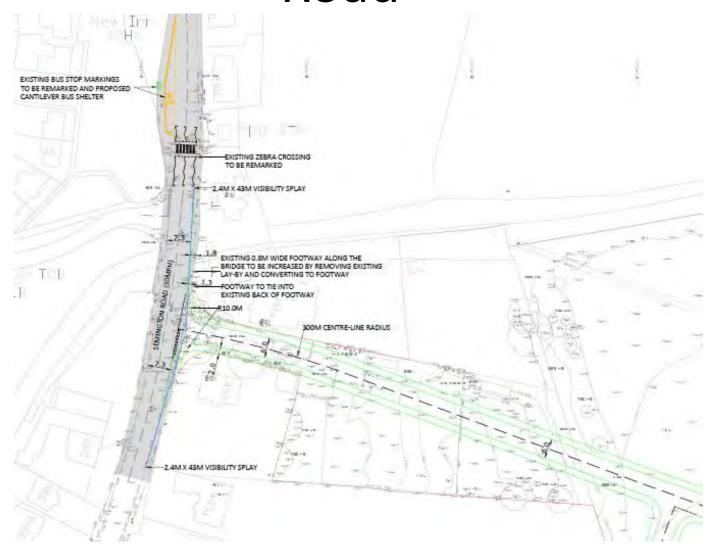
Indicative Layout (A350 at top of picture)




### Parameters Plan



## Proposed Access off Semington Road



### New Site Access Semington Road



### View North from new Access to Bus Stop Semington Road



### View South from new Access Semington Road



## View across field North towards Treatment Plant



## View North towards new development at Semington Lane (17/12514/REM)



### View across field to East



# View across field West towards existing houses fronting Semington Road




### View across field South towards Hampton Park West



## Entrance to Shails Lane from Semington Road



### Eastern section of Shails Lane



## Aerial photo A350 Western Way Roundabout



## Semington Road North Approach to A350 roundabout



## Semington Road North view of Western Crossing Approach A350



### Eastern Crossing A350





### Strategic Planning Committee

27 January 2021