

Road Safety update – Stonehenge Area Board

Thursday 29 February 2024

#FATAL5 education





One of the largest forms of distractions is mobile phone use.

It's illegal to use a handheld mobile phone while driving a motor vehicle on the roads in the UK.

Even using a hands-free option can incur penalties if your driving is deemed to be dangerous.

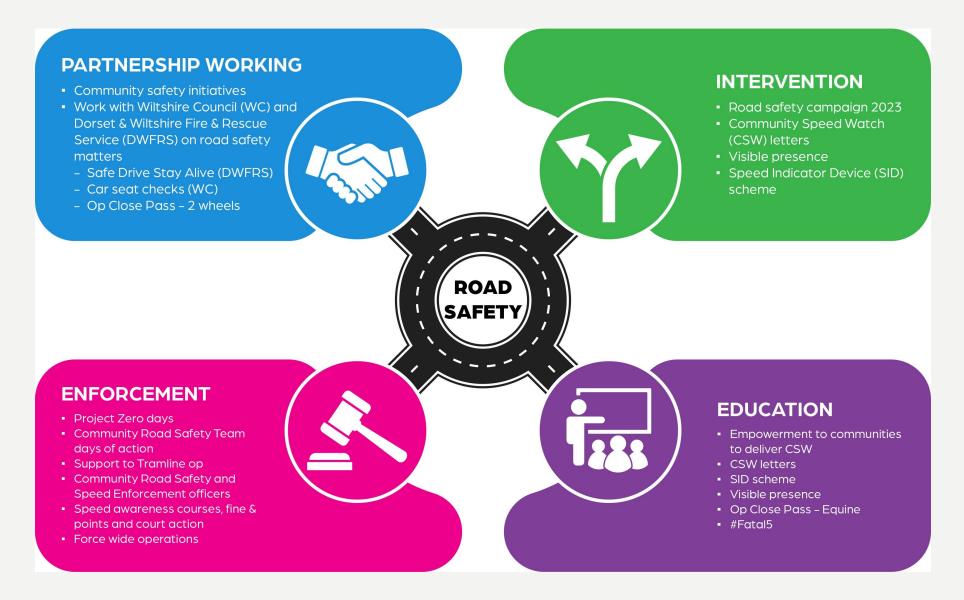
The police have the right to stop you if they think you're distracted and not in control of your vehicle, and you can be prosecuted.

You can use a hand-held phone when:

- you're safely parked and engine off
- you need to call 999 or 112 in an emergency and it's unsafe or impractical to stop
- you're making a contactless payment in a vehicle that is not moving, for example at a drive-through restaurant
- you're using the device to park your vehicle remotely

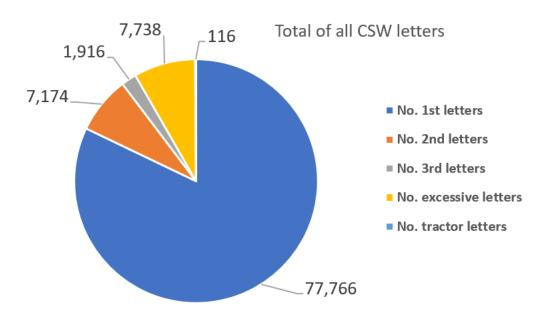


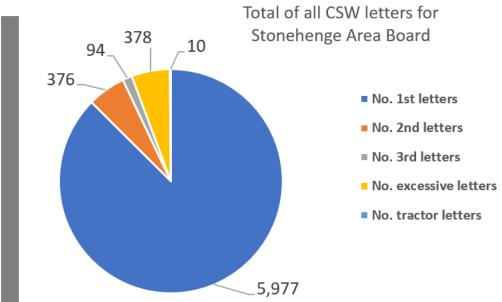
Community Road Safety Team; what we do



• CSW - Stonehenge area - Data since July 2020 to 15 January 2024

Team	No. 1st letters	No. 2nd letters	No. 3rd		No. tractor letters	Total letters		Average speeders %
Berwick St James	194	26	6	18	1	245	175	3.8%
Durrington	1077	52	14	92	0	1235	81	6.4%
Enford	2051	176	50	101	0	2378	219	3.3%
Middle Woodford	168	16	2	8	0	194	132	0.9%
Shrewton	1,794	77	17	116	4	2,008	266	3.5%
Stoford and Newton	693	29	5	43	5	775	133	0.97%
Grand Total	5977	376	94	378	10	6835	1006	3.2%





• Traffic surveys - Stonehenge since October 2020 to date Wiltshire Council

	Survey start		85th	
Title	Result <u></u>	date 💌	Speed lin	percentile 🔼
Amesbury - A345 Countess Road	No further action	21/11/2021	40	39.9
Amesbury - C32 Earls Court Road	No further action	15/05/2023	30	31.6
Amesbury - Stockport Avenue	Police	01/02/2022	40	53.78
Amesbury Main Road	No further action	04/02/2023	30	34.8
Berwick St James	Speed education	21/11/2021	30	36
Netheravon - N of Court Farm Rd	Speed education	08/11/2023	40	47.09
Netheravon - A345 Salisbury Road north of Lower Road	No further action	08/11/2023	40	42.84
Netheravon - A345 Salisbury Road north of Lower Road	No further action	08/11/2023	40	38.92
Netheravon - A345 Salisbury Road south of Lower Road	No further action	08/11/2023	40	42.5
Netton C292 High Post Road	No further action	12/06/2023	60	40.8
Rollestone - Chalk Hill	No further action	14/10/2020	30	23.7
Shrewton - A360 - Maddington Street	No further action	20/09/2023	30	34.3
Shrewton - A360 - Maddington Street (The Common)	No further action	13/09/2023	30	31.2
Shrewton - A360 Maddington Street - Sports club	No further action	20/09/2023	30	33.6
Stoford - Stoford Bottom	No further action	30/06/2022	30	31.55

Wider work recently

Our Roads Policing Unit (RPU) in the last quarter, covering October to December issued over **2071 tickets** to motorists, for numerous road related offences.









Introduction to the Forensic Collision Investigation Unit (FCIU)



What do we do:

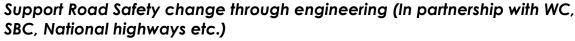
Investigation:

- Forensic investigation of all fatal and likely to prove fatal/life changing injury RTC's
- Support the Major Crime Investigation Team at homicide and major crime scenes.

We attend the scene of a fatal RTC to gather and record evidence by assessing and identifying relevant objects, marks and positions using techniques such as Laser Scanning, Vehicle Telematics downloads, Forensic Photography, Tachograph Analysis, CCTV/Dash Cam analysis, measurement of the coefficient of sliding friction of the road surface using accelerometers, Forensic Vehicle Examination and crush damage analysis. Detailed analysis takes place and a detailed Forensic Collision Reconstruction report and 3D model is prepared for any judicial or coronial proceedings.



- Safe Drive, Safe Alive (DWFRS)
- Drink Drive Roadshows
- Survive the Drive (Military)
- Road Safety events



- Conduct Road Safety Audits, Highway change proposals
- Provision of guidance and requirements for public and private events
- Management of planned events involving the highway



We are a small team of Forensic Collision Investigators and Forensic Vehicle Examiners who deploy 24/7 alongside Roads Policing Teams and are supported by the Vehicle Recovery Team and Traffic Management Office.





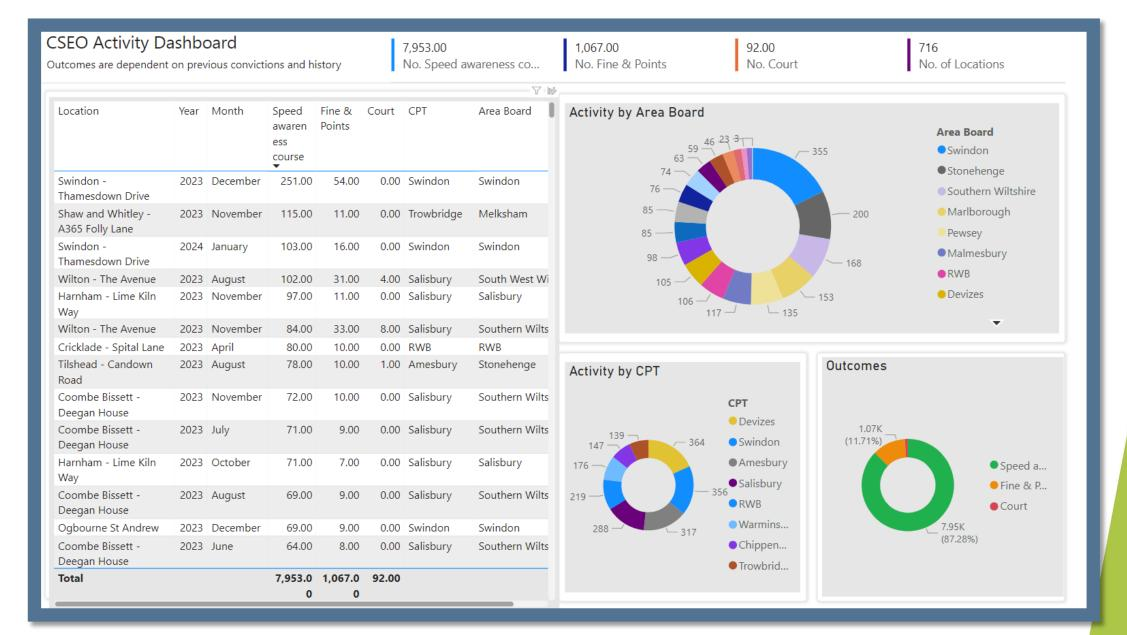
We attend approximately 90 RTC deployments (25-30 fatalities) per year

Community Speed Enforcement Officers

CSEO's



• CSEO - Dashboard - 1 January 2023 to date



• CSEO - Stonehenge Area Board - 1 January 2023 to date

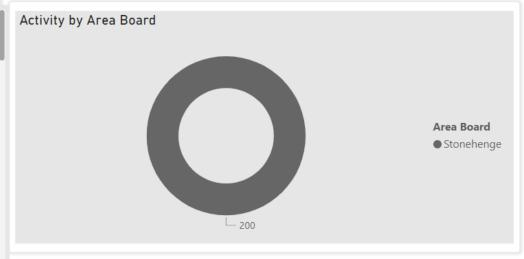
CSEO Activity Dashboard

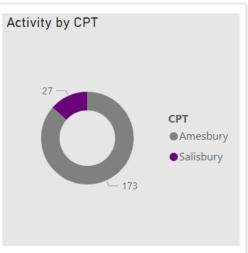
Outcomes are dependent on previous convictions and history

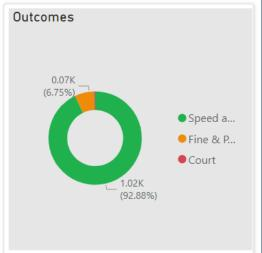
1,018.00 No. Speed awareness co... 74.00 No. Fine & Points 4.00 No. Court

No. of Locations

Tilshead - Candown Road Tilshead - Candown		January June	39.00 38.00	2.00		·	Stonehenge Stonehenge
Road Tilshead - Candown Road		September	35.00	3.00		,	Stonehenge
Tilshead - Candown Road Amesbury - McKie		February August	32.00 26.00	0.00		,	Stonehenge Stonehenge
Road Cholderton - Church Close	2023	March	26.00	1.00	0.00	Amesbury	Stonehenge
Tilshead - Candown Road	2023	October	25.00	2.00	0.00	Amesbury	Stonehenge
Tilshead - Candown Road	2023	March	24.00	3.00	0.00	Amesbury	Stonehenge
Total			1,018.0 0	74.00	4.00		







Your Force | Your Area | Follow us

For information on Road Safety in Wiltshire visit:

Road safety campaign | Wiltshire Police

Road Safety (wiltshire-pcc.gov.uk)



Amesbury Town | Your Area | Wiltshire Police | Wiltshire Police | Amesbury Rural | Your Area | Wiltshire Police | Wiltshire Police



Amesbury Police | Facebook



Wilts Specialist Ops (@WiltsSpecOps) / X (twitter.com)

Wiltshire Specials (@wiltspolicesc) / Twitter