WILTSHIRE POLICE

Road Safety update – Chippenham Area Board

Monday 11 March 2024

Keeping Wiltshire Safe



#FATAL5 education





One of the largest forms of distractions is mobile phone use.

It's illegal to use a handheld mobile phone while driving a motor vehicle on the roads in the UK.

Even using a hands-free option can incur penalties if your driving is deemed to be dangerous.

The police have the right to stop you if they think you're distracted and not in control of your vehicle, and you can be prosecuted.

You can use a hand-held phone when:

- you're safely parked and engine off
- you need to call 999 or 112 in an emergency and it's unsafe or impractical to stop
- you're making a contactless payment in a vehicle that is not moving, for example at a drive-through restaurant
- you're using the device to park your vehicle remotely

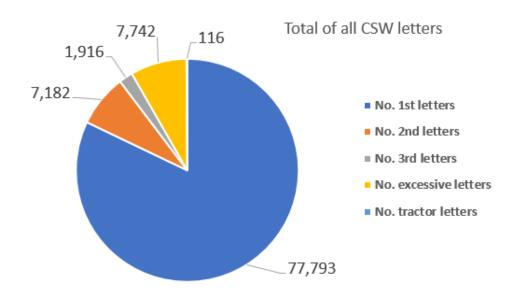


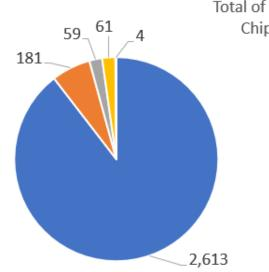
Community Road Safety Team; what we do




• CSW – Chippenham area - Data since July 2020 to 28 February 2024

| | | | | No. | | | | |
|-------------------|---------|---------|---------|-----------|-------------|---------|---------|------------|
| | No. 1st | No. 2nd | No. 3rd | excessive | No. tractor | Total | No. of | Average |
| Team | letters | letters | letters | letters | letters | letters | watches | speeders % |
| Burton | 812 | 38 | 10 | 21 | 2 | 883 | 203 | 2.3% |
| Christian Malford | 102 | 4 | 2 | 12 | C | 120 | 46 | 1.4% |
| Kington Langley | 1490 | 127 | 44 | 21 | C | 1682 | 205 | 4.8% |
| Seagry | 6 | 2 | 0 | 0 | C | 8 | 3 | 2.6% |
| Sutton Benger | 203 | 10 | 3 | 7 | 2 | 225 | 209 | 0.6% |
| Grand Total | 2613 | 181 | 59 | 61 | 4 | 2918 | 666 | 2.3% |





Total of all CSW letters for Chippenham Area



• Traffic surveys – Chippenham since October 2020 to January 2024 Wiltshire Council

| | | Survey start | | 85th | |
|--|-------------------|--------------|-------------|--------------|--|
| Title | Result 💽 | date 📑 | Speed lin 🔻 | percentile 💌 | |
| Bradenstoke Hollow Way | No further action | 16/03/2022 | 30 | 34.0 | |
| Chippenham - B4039 | No further action | 02/11/2020 | 40 | 43.8 | |
| Chippenham - C365 London Road | No further action | 15/05/2023 | 30 | 30.7 | |
| Chippenham - Pew Hill | Speed education | 02/11/2021 | 30 | 35.8 | |
| Grittleton - C72 The Street | No further action | 08/09/2023 | 30 | 31.3 | |
| Kington Langley - Church Road | No further action | 02/11/2020 | 30 | 30.9 | |
| Kington Langley - Days Lane | No further action | 02/11/2020 | 30 | 25.2 | |
| Kington Langley - Middle Common | No further action | 02/11/2020 | 30 | 31.4 | |
| Kington St Michael | No further action | 04/02/2023 | 30 | 30.4 | |
| Langley Burrell - Mauds Heath Causeway | Speed education | 20/03/2023 | 30 | 37.1 | |
| Sutton Benger | No further action | 11/09/2021 | 30 | 32.6 | |
| Sutton Benger - High Street East | No further action | 11/09/2021 | 30 | 32.6 | |
| Sutton Benger - Seagry Road | No further action | 11/09/2021 | 30 | 31.3 | |
| Sutton Benger Seagry Road | No further action | 11/09/2021 | 30 | 31.3 | |
| Upper South Wraxall - C215 (outside Cloverlea) | No further action | 04/02/2023 | 30 | 34.3 | |
| Upper South Wraxall - C215 (South of Churchfields) | No further action | 04/02/2023 | 30 | 31.5 | |
| Yatton Keynall - B4039, The Street, | No further action | 02/11/2020 | 30 | 32.7 | |
| Yatton Keynall - B4039, The Street, | Speed education | 02/11/2020 | 30 | 35.2 | |
| Yatton Keynell - B4039 Tiddlywink, | No further action | 02/11/2020 | 40 | 43.8 | |


Wider work recently

Our Roads Policing Unit (RPU) in the last quarter, covering October to December issued over **2071 tickets** to motorists, for numerous road related offences.




Wilts Specialist Ops @WiltsSpecOps · 3d

<u>#RPU</u> sighted this cloned vehicle in Swindon which immediately made off but was located a short distance away abandoned. With the help of <u>#ARG</u> drone unit and <u>@wiltspolicedogs</u>, 3 suspects were located and arrested for offences, including the theft of motor vehicle. <u>#RPU #TEAMWORK</u>



Q4 tls ♡171 III 3.1K □ 1



Q 14 tl 11 ♡ 235 Il 16K Д ±



Wilts Specialist Ops @WiltsSpecOps · 2h ···· #RPU stopped a moped today where checks revealed the rider had no licence or insurance... The moped's owner then turned up in a car to discuss matters with the Police. Checks then revealed no driving licence for the car driver and 2 tyres with cords exposed. #RecoveryFor2Please



Introduction to the Forensic Collision Investigation Unit (FCIU)



What do we do:

Investigation:

- Forensic investigation of all fatal and likely to prove fatal/life changing injury RTC's
- Support the Major Crime Investigation Team at homicide and major crime scenes.

We attend the scene of a fatal RTC to gather and record evidence by assessing and identifying relevant objects, marks and positions using techniques such as Laser Scanning, Vehicle Telematics downloads, Forensic Photography, Tachograph Analysis, CCTV/Dash Cam analysis, measurement of the coefficient of sliding friction of the road surface using accelerometers, Forensic Vehicle Examination and crush damage analysis. Detailed analysis takes place and a detailed Forensic Collision Reconstruction report and 3D model is prepared for any judicial or coronial proceedings.

Support road safety education with partnership working:

- Safe Drive, Safe Alive (DWFRS)
- Drink Drive Roadshows
- Survive the Drive (Military)
- Road Safety events

Support Road Safety change through engineering (In partnership with WC, SBC, National highways etc.)

- Conduct Road Safety Audits, Highway change proposals
- Provision of guidance and requirements for public and private events
- Management of planned events involving the highway





We are a small team of Forensic Collision Investigators and Forensic Vehicle Examiners who deploy 24/7 alongside Roads Policing Teams and are supported by the Vehicle Recovery Team and Traffic Management Office.



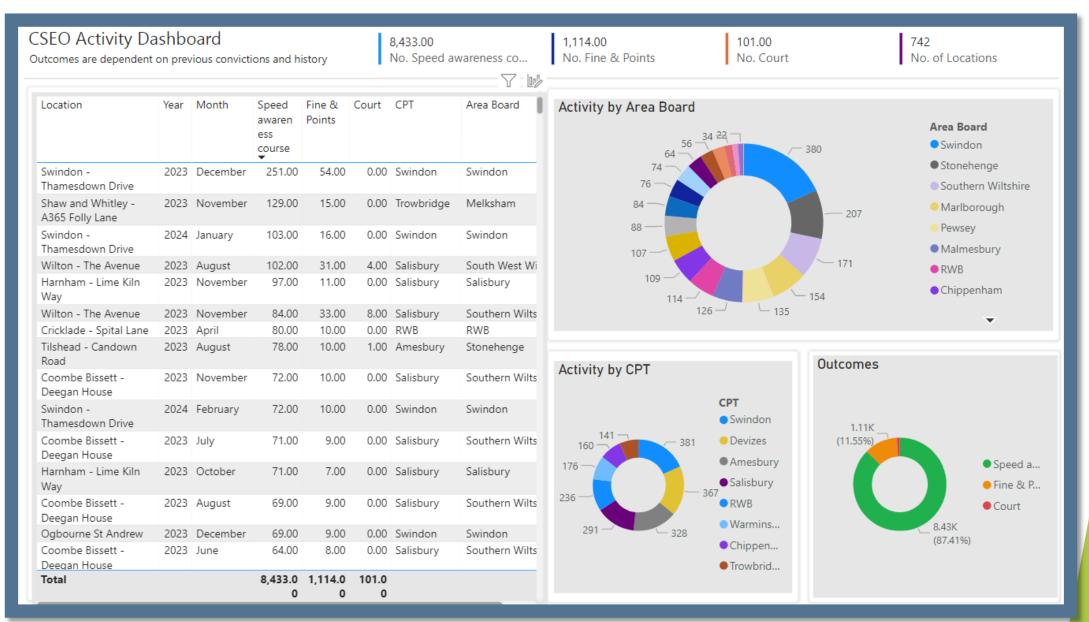


Community Speed Enforcement Officers

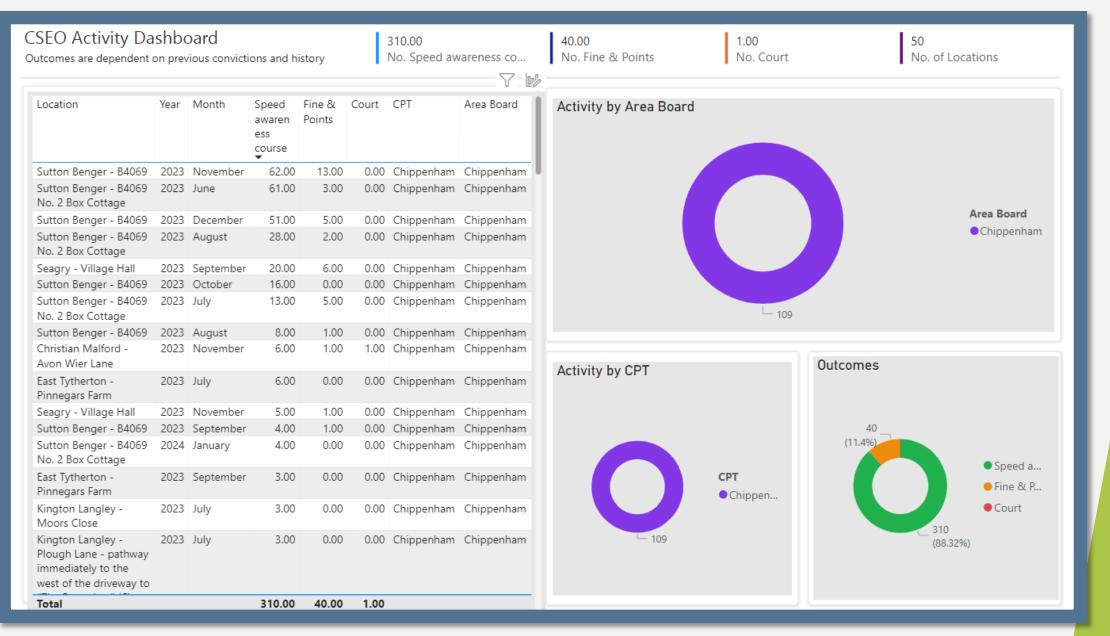




• CSEO – Dashboard – 1 January 2023 to 04 March 2024



• CSEO – Chippenham Area Board - 1 January 2023 to 04 March 2024



• Your Force | Your Area | Follow us

For information on Road Safety in Wiltshire visit: <u>Road safety campaign | Wiltshire Police</u>

Road Safety (wiltshire-pcc.gov.uk)

Chippenham Town North East | Your Area | Wiltshire Police | Wiltshire Police



Chippenham Police | Facebook



Wilts Specialist Ops (@WiltsSpecOps) / X (twitter.com)

Wiltshire Specials (@wiltspolicesc) / Twitter