REPORT FOR THE WESTERN AREA PLANNING COMMITTEE

Date of Meeting	8 May 2024
Application Number	PL/2023/07518
Site Address	Avonpark Village, Winsley Hill, Winsley, BA2 7FF
Proposal	Demolition of existing buildings (comprising 85 Care bedrooms), and proposed partial redevelopment and erection of new buildings to provide 71 Extra Care units and associated communal facilities (Use Class C2), parking and landscaping
Applicant	Retirement Villages Group
Town / Parish Council	Winsley Parish Council
Electoral Division	Winsley & Westwood - Cllr Johnny Kidney
Grid Ref	53.25697, -5.586061
Type of Application	Full Planning
Case Officer	Steven Sims

Reason for the application being considered by Committee

This application was called in for committee consideration by Cllr Johnny Kidney should officers be minded to support the application for the proposed development citing the following concerns:

- Visual impact upon the surrounding area
- Environmental/Highway Impacts
- The site in question occupies a very prominent position in the West Wilts greenbelt, overlooking the Limpley Stoke Valley within the Cotswolds National Landscape. Given the significance and sensitivity of the site and its location, as well as concerns expressed by the Parish Council and others regarding the visual impact of the increased building heights and lighting, it is important that this application is scrutinised at committee.
- The access to Avonpark is from the B3108, a road that has seen a marked increase in traffic, particularly HGV traffic, in recent years following the introduction of Bath's CAZ. The current speed limit at the entrance to Avonpark is 50mph. This is far too fast at a location where some of the most vulnerable people in society cross the busy road at a point with poor visibility to access the bus serve to Bradford-on-Avon and Warminster. It is imperative therefore that traffic speeds are lowered to facilitate safer crossing for older people to access bus services to GP appointments and other services in Bradford on Avon.'

1. Purpose of Report

This report considers the relevant planning considerations of this development proposal, including the consultation responses all within the context of local and national planning policy and guidance. The report identifies the various planning constraints and opportunities and considers whether this represents a sustainable form of development having regard to the social, environmental and economic dimensions of the scheme.

2. Report Summary

The key issues for consideration are:

- The principle of development
- Wiltshire's 5-year housing land supply •
- Viability •
- Impact on the openness of the Green Belt •
- Impact on the character of the area/ Cotswold's National Landscape/ public footpaths •
- Impact on the living conditions of neighbouring residents •
- Ecology issues •
- Highway issues •
- Drainage issues
- Other issues •

Key

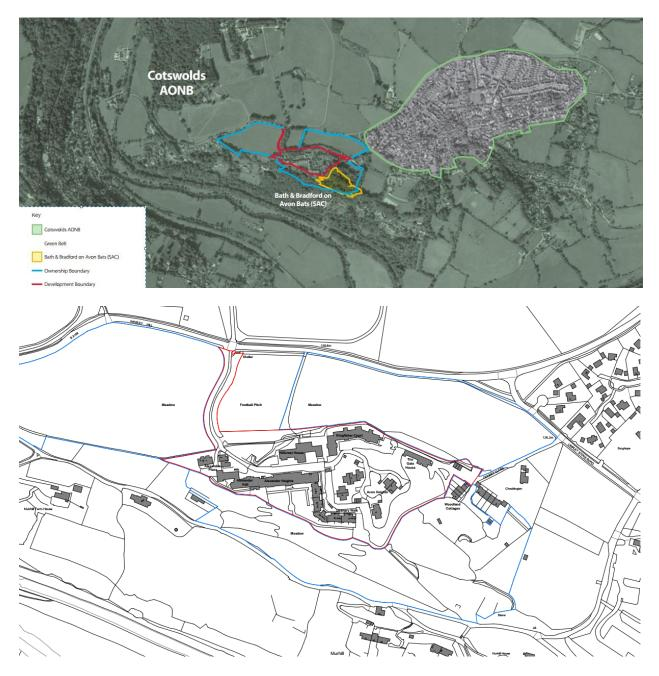
3. Site Description



The application site is shown above (outlined in red), which is located about 140m to the west of Winsley village and measures about 3.7ha. The site lies within the Cotswolds National Landscape (formally Area of Outstanding Natural Beauty (AONB)), Special Landscape Area, and is within the West Wiltshire Green Belt. The site also falls within a SSSI Impact Risk Zone and the buffer area of Bath & Bradford on Avon Bats Special Area of Conservation (SAC) which is located immediately to the south of the site.

The site is part of the Cotswolds and Westwood Limestone River Valley Landscape character area.

The village of Freshford is located 1 km to the southwest while the village of Limpley Stoke is located 1.3 kms to the west. Bradford-on-Avon is located 2.1 kms to the east.



The existing C2 use class (residential institution) care village consists of a series of 1, 2 and 3 storey buildings forming the Avonpark Care and Retirement Village development comprising:

- Fountain Place/ Hillcrest House a redundant care home
- Alexander Hall & Alexander Heights apartments, communal areas
- Kingfisher Court apartments
- Alexander Place houses
- Deanery Walk apartments
- Avon Heights houses
- The Gate House houses



Existing Site Plan

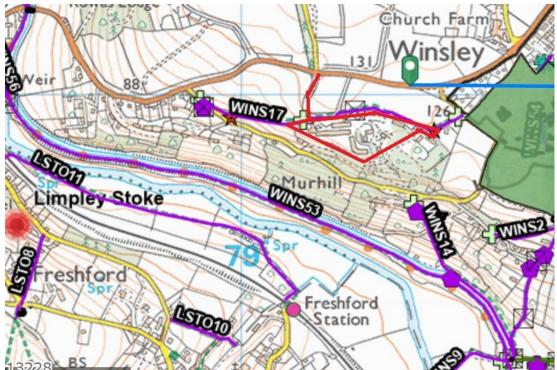
The site comprises 90 extra care units (self-contained units benefiting from support services, amenities, and on-site care) and 85 former care home bed spaces (non-self-contained accommodation provided as a package with personal or nursing care). The site also contains a clubhouse (offering a lounge, restaurant, conservatory, bar, library, meeting room and convenience store etc). Over the course of the last two years, the care home element of the retirement village has been wound down and ceases to operate.

As illustrated above, parking courts are provided around the site – notated as the brown/buff colour. A larger car park, to accommodate village staff and visitors is separately notated and is located adjacent to the football pitch and top the east of the access driveway.

Access is off the B3108 to north via a tree lined avenue. A group of seven trees (beech and sycamore) within the north-eastern part of the site and to the south of Kingfisher Court and the Gate House are protected by Tree Preservation Order (confirmed in October 2000 to which TPO no. W/00/00003/IND refers).

The site abuts PROW footpath WINS17 – which is located along the application site's northern boundary as shown on the following page, with the insert also illustrating other

PROWs in the wider vicinity (namely, WINS2, WINS14 and WINS53 to the south and further afield LST011).



Constraints plan detailing adjacent public footpaths, and Winsley village boundary and its conservation area boundary

The application site is located in the open countryside outside any limits of development and is located on the site of a former quarry. Open fields are located to the north, east and west. There is a significant woodland forming a part of the Murhill area to the immediate south of the site. The site is not at risk of flooding and is designated as being in flood zone 1 - land that has the lowest risk of flooding.



On site view looking east – with Hillcrest House/ Fountain Place to left and Alexander Heights to the right (both 2.5 storey buildings with rooms in the roof space both identified for demolition).



On site view looking north towards the rear of Alexander Heights and including the ornamental gardens – which would be retained.



Existing Layout (Isometric view)

The existing buildings include single storey cottages, semi-detached houses and 3 storey institutional apartment buildings which the following inserts illustrates.



View looking north-east towards the site from Crowe Hill, Freshford (circa 650m away)

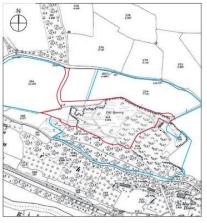
The character of the night sky in the landscape surrounding and including the Site is subject to a range of light sources, with sky glow readily perceived across the area and sources of direct glare noticeable from a range of locations. This is partly as a result of the marked variation in topography such that the lighting within settlements and clusters of development on the valley flanks is readily perceived.



Fig 4: Winter Night View (Existing)

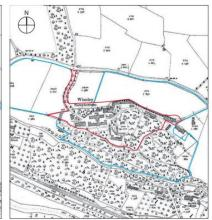
To assist with the wider understanding of the site and its constraints and opportunities, the following insert plan was produced.





1901

- Site remains noted as 'Old Quarry'
- No significant development from 1887





1936

- Site is noted as Winsley Sanatorium' constructed in 1903
- · The hospital was enlarged in 1911 and ceased operation in
- 1982
- Primary access from north west

2021

Site becomes Avon Park Retirement Village in 1994

Principle site access from north west



A review of the site and its surroundings has identified a number of heritage constraints that will need to be considered further in the submission. Key points of note are as follows:

• There are no Designated Heritage Assets within the site

• The Winsley Conservation Area is located c.115m to the northeast of the site boundary

• The site does not make any contribution to the significance of the conservation area, but forms part of its verdant setting;

• The Freshford Conservation Area is located c.550m to the southwest of the site boundary, and as already referenced and illustrated whilst there are long-distance views towards the site, the site does not make any contribution to its significance other than forming part of the wider landscape setting;

• A number of listed buildings are located within the wider setting of the application site, the closest of which is Murhill House – which is about 70m to the southeast. The listed building are mostly private residences within clearly defined enclosed residential plots, with no functional or associative relationship with the application site, and there would be no substantive impact on their setting, or by extension their significance.

• The heritage interest of the existing buildings has been considered in order to inform the proposed redevelopment of the site. Whilst formerly Winsley Sanatorium, little of the original site remains. Those elements which remain have been significantly altered, to the point that little heritage interest survives.

4. Relevant Planning History

W/06/02569/FUL – Conversion of building to community care centre and roof alterations – Approved

W/95/01118/FUL – Revision and repositioning of previously permitted nursing home – Approved

W/93/00069/FUL – Demolition of boiler house and block N4 erection of a new 33bedroom nursing home – Approved

W/92/00883/FUL – Demolition of derelict hospital buildings and the erection of 69 class C2 care units 3 medical units 1 visitors bedroom a communal amenity building car parking and alterations to roads – Approved



5. The Proposal

Proposed Layout (Isometric view)

This is a full application for the demolition of existing buildings (Fountain Place/ Hillcrest House, and Alexander Heights), and the erection of 2 new buildings (Blocks A and B numbered above as buildings 3 and 4) as well as the refurbishment of Alexander Hall (including a loft conversion) and minor alterations to Kingfisher Court.

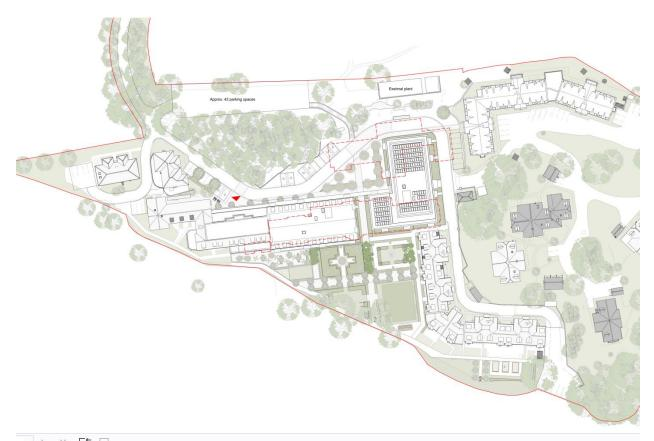
The scheme would also provide associated communal facilities, parking and landscaping, a restaurant /café/lounge, ancillary offices, a shop, a community library and health and fitness facilities to be located within the refurbished Alexander Hall and blocks A and B.

The scheme would result in the loss of 85 care bedrooms and provide a net increase of **71 extra care units** (1 and 2 bed apartments) – comprising the construction of 74 new units (69 new build dwellings, plus 5 new dwellings created from conversions of existing staff facilities/loft conversion), with the loss of 3 existing units due to the refurbishment of existing facilities.

Of the 74 new units 8 would be 1 bed studio apartments while 66 would be 2 bed apartments.

Elevation plans below detail the proposed design of the two new buildings (Blocks A and B) and the proposed refurbished Alexander Hall (to be renamed Alexander House). In

addition, an example of the floor plan layout of the buildings is also included below (proposed ground floor plan for Alexander House and Block A.) The plan details the layout of residential flats and studio/ 1 bed apartments and public and communal spaces.



Proposed Site Plan (Drg no. BA9516-2102 rev B) – with the red dotted outline representing the proposed floor plan buildings to be demolished

Proposed external materials for the new buildings including reconstituted stone brickwork at ground floor level, cream facing brickwork above and standing seem zinc roof (Block B) and Bradgate Multi Cream or similar facing brickwork and standing seam zinc roof (Block A).

The refurbished Alexander Hall/ House would be rendered with a cream-coloured finish and with Bradgate Multi Cream brickwork at part ground floor level and standing seam zinc roof.


Solar photovoltaic panels would also be installed on the roof of Block B, set within a screen designed to resemble a low roof form.

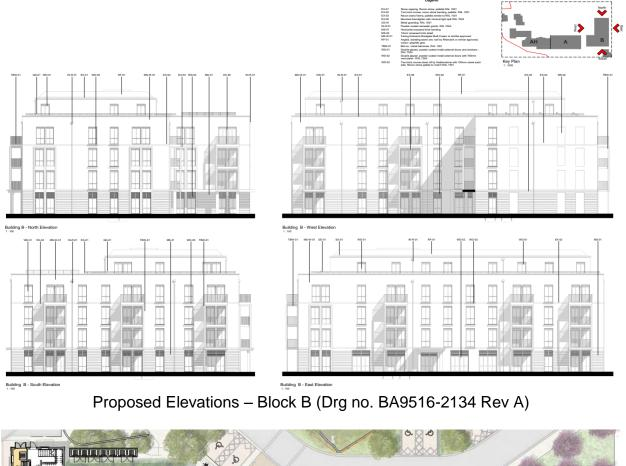
Photorealistic image - arrival court



Photorealistic image - communal garden









Proposed Ground Floor Plan - Alexander House and Block A (Drg no. BA9516-2110)

The scheme also includes some minor alterations to Kingfisher Court to provide a platform lift at lower ground and ground floor level to enable better access to the building.

The scheme includes significant landscaping throughout the site. This includes the retention of existing trees and the planting of 77 new trees) and new shrub, hedges, provision of a rainwater garden and wild grass planting. The ornamental gardens would be redesigned and include new planters, croquet court and amenity grassland.

6. Planning Policy

National Planning Policy Framework (The Framework) – Dec 2023 iteration

<u>Wiltshire Core Strategy</u> (WCS) 2015 - Relevant policies include: Core Policy 1: Settlement Strategy; Core Policy 2: Delivery Strategy; Core Policy 7: Spatial Strategy Westbury Community Area; Core Policy 41: Sustainable Construction and Low Carbon Energy; Core Policy 43: Providing Affordable Homes; Core Policy 45: Meeting Wiltshire's Housing Needs; Core Policy 46: Meeting the Needs of Wiltshire's Vulnerable and Older People; Core Policy 50: Biodiversity and Geodiversity; Core Policy 51: Landscape; Core Policy 57: Ensuring High Quality Design and Place Shaping; Core Policy 60: Sustainable Transport; Core Policy 61: Transport and New Development; Core Policy 64: Demand Management; Core Policy 67: Flood Risk

<u>West Wiltshire District Local Plan</u> (1st Alteration) - saved policies U1a Foul Water Disposal and C3: Special Landscape Area

Other Material Considerations

Planning Practice Guidance (PPG)

Wiltshire's Local Transport Plan 2011-2026

Wiltshire's Housing Land Supply Statement April 2023 (with baseline date of April 2022) Waste storage and collection: guidance for developers SPD

Winsley Neighbourhood Plan (area designated November 2013)

West Wiltshire Landscape Character Assessment (December 2006)

Cotswolds National Landscape Management Plan 2023-2025

Swindon and Wiltshire Local Housing Needs Assessment Update (LHNA), Volume 2, published in February 2023

7. Summary of Consultation Responses

<u>Winsley Parish Council</u>: Following submission of amended plans, Winsley Parish Council noted the revisions to the original plans and confirmed that their comments pursuant to the original submission remain valid and maintained their request that this application be determined by the planning committee.

PC Comments (to original submission dated 10/10/23)

<u>Engagement</u>: It is appreciated that Avonpark have engaged with residents and the Parish Council in the planning process.

<u>Visual impact</u>: The buildings are being developed from 3 to 5 storeys; this could be at least one (if not two) storeys too high. The new buildings would be more obvious when viewed from across the valley.

Proposals for external lighting appear designed to minimise the impact of illumination. However, concerns remain about the impact of illumination of the site across the valley, including lights from the south facing apartments and balconies. <u>Transport</u>: Improvements to the current access road are welcomed, including moving the bus shelter and widening the road mouth. However, it's felt that difficulties remain because of the site entrance/exit is on to a 50mph road. There appears to be little acknowledgement in the application that the increase in residents would lead to an increase in traffic and parking; it's not clear that this has been fully taken into account or mitigated for.

<u>Connectivity</u>: Proposals could include a pedestrian/cycle/electric disability track from the back of the site into Quarry Close to provide a good and safe access for residents into Winsley.

<u>Environment (birds/bats/trees etc)</u>: Whilst it's good that a bat tower and bird boxes will be installed, measures could go further - the applicants could have a long term strategy, including funding, to record and follow the bat and bird (swift/swallow and house martin) populations across the village over the coming 5 years at the least.

<u>Facilities</u>: The floor area for the 'shop' seems too small. There is no provision for a 'multifaith' room. There is no treatment/examination room which would hugely benefit visiting NHS staff in making good assessments/providing good care. Avonpark residents are seen in Avonpark by the local GP surgery. It is a missed opportunity not to improve the facilities for the GP surgery at Avonpark - it would make things easier both for Avonpark residents and Winsley village residents.

<u>Disruption</u>: There are concerns for the residents who will face many months of significant disruption, and all should be done to mitigate this. Construction companies should have to work to certain guidelines i.e. they need to avoid working after 5pm, before 8am, weekends and all Bank holidays.

Freshford Parish Council: - Noting that the Avonpark Retirement Village is in a prominent position on the skyline and is visible from Freshford, Councillors are concerned about the visual impact of the taller building and the impact of light from the site across the valley.

Wiltshire Council Housing Enabling Team: No objection. Following the submission of the independent review of the Financial Viability Assessment, The Housing Enabling Team accepted the viability appraisal conclusion that the scheme would not be able to contribute a commuted sum (in lieu of the policy requirement for Affordable Housing).

Initial comments on scheme –

'From the information received, we note that the proposal is to redevelop the Avonpark Retirement Village at Winsley from its current format (demolishing Hilcrest House/Fountain Place and Alexander Heights) and to erect up to 71 new Extra Care Independent Living Units with communal services. We can advise that proposals for this type of extra care accommodation (which are commonly classed as C3 but could also be considered as C2 depending on the detail of the scheme) will be expected to provide an Affordable Housing contribution in line with Core Policy 43/45/46 and that affordable housing policies apply to all housing which is self-contained, including extra care and assisted living schemes, where residents have their own self-contained accommodation. As the scheme proposed here appears to fall within this category ie: it is not proposing as a higher dependency/not self-contained living (C2) units eg: a Residential Care Home (providing bedrooms with en-suites only) or as Nursing Home provision, the Affordable Housing policies would, therefore, apply.

Wiltshire Core Strategy Core Policy 43 sets out when Affordable Housing contributions will be required and indicates the proportion which will be sought from open market housing development ie: an affordable housing provision of 40% (net) will be sought where there is demonstrable need in this Community Area. Core Policy 45 requires affordable housing to be well designed, ensuring a range of types, tenures and sizes of homes to meet identified Affordable Housing need to create mixed and balanced communities. Core Policy 46 sets out details regarding the provision of new housing to meet the specific needs of vulnerable and older people and promote, wherever practicable, independent living.

We can confirm that there is current demonstrable need for Affordable Housing in this community area for Affordable Housing. Proposals for extra care are expected to provide an on-site affordable housing contribution of a tenure/property mix to reflect the housing needs for the area in line with Core Policies 43, 45 and 46. However, in exceptional circumstances the Council may consider an off-site financial contribution in lieu of on-site Affordable Housing provision - i.e.: only where it can be proven that on-site delivery is not possible. This will relate to practical matters of delivery or scheme viability and would need to be robustly justified/evidenced. In such a case, an offsite financial contribution, to the equivalent value of 40% on-site provision, would be sought. We can confirm that, in this instance, an offsite financial contribution would be an acceptable approach.

We note that the supporting details acknowledge the requirement for the Affordable Housing policies to be applied to the scheme proposed but consider an off-site commuted sum rather than on-site Affordable Housing be considered due to nature of the scheme and also that the level of the commuted sum be determined based on scheme viabilities.

The Housing Enabling Team will provide the offsite commuted sum amount, based on the equivalent value of 40% on-site Affordable Housing provision to current values, to the Planning Officer separately in order that this information can be worked into the viability exercise.

I have used details supplied to work out the required commuted sum based on the proposed 71 scheme mix of 7 x I beds and 64 x 2 beds and worked out the equivalent policy requirement of 40% as an off-site contribution (I have attached the workings for your information) to our usual methodology, updated to the current values, which

produces the AH commuted sum policy requirement of $\underline{\pounds1,495,389.05}$ - which is the figure which needs to be used in the viability exercise.'

Where a developer considers that it would not be financially viable to provide all, or part of the affordable housing contribution required by policy, it will be necessary to demonstrate this via a full open book assessment/financial appraisal carried out in line with council procedures. Financial viability details would need to be prepared and submitted to the Council for determination under the council's viability procedures as part of any planning application process.

Wiltshire Council Highways Team: No objection subject to planning conditions.

'Following additional clarifications and the submission of an amended plan for the proposed crossing point on the B3108, I am now in a position to provide a positive Highway recommendation. As such, I recommend that no Highway objection is raised to these proposals, subject to the following conditions and informative being attached to any permission granted;

CONDITIONS:

No part of the development hereby permitted shall be first brought into use until the access or turning areas & parking spaces have been completed in accordance with the details shown on the approved plans. The areas shall always be maintained for those purposes thereafter.

REASON: In the interests of highway safety.

No part of the development hereby permitted shall be first brought into use until the highway works, including the proposed informal pedestrian crossing on the B3108, all as generally indicated on drawing 'Indicative Pedestrian Crossing Point' No. 3486.07, have been completed to the satisfaction of the Local Highway Authority and in accordance with the details shown on the approved plans.

REASON: In the interests of highway safety.

PLANNING INFORMATIVE: The developer/applicant will be expected to enter into a S278 Highways Agreement with the Local Highway Authority before commencement of the highway works hereby approved.'

Wiltshire Council Urban Designer: No objection.

Wiltshire Council Landscape Officer: No objection subject to planning conditions.

The development is situated on an existing retirement village facility located on top of the Murhill Ridge to the Southwest of the village of Winsley. The site is located within the Cotswolds National Landscape and is a prominent location.

Due to its location within the National Landscape the following National and local policies need to be considered:

- NPPF (2023) para 176, Wiltshire Core Policy 51, section 85 of the Countryside and Rights of Way Act 2000, Cotswolds AONB Management Plan and Cotswolds AONB Landscape Strategy

Reviewing the Cotswold AONB/National Landscape Strategy for the 11A Cotswold Dip Lowland Area, the potential landscape implications for this development comprises the: - Introduction and accumulation of lit areas and erosion of characteristically dark skies.

The Landscape Strategy guidelines goes on to recommend that any development should:

- Conserve the existing dark skies.
- Adopt measures to minimise and where possible reduce light pollution

I would also note other recommendations or relevance here:

- Promote the use of local stone and building styles in the construction of new buildings and extensions to existing dwellings. (New buildings should, at least, respect local vernacular style).

- Ensure new development is visually integrated into its surroundings and does not interrupt the setting of existing settlements. Break up harsh edges of new development with appropriate and adequate tree planting ideally in advance of the development taking place.

The applicants' consultants Stantec have produced a comprehensive LVIA including a review on the impacts of the developments. I appreciate the design philosophy that the team are following with regard to presenting a building that in its scale, form, and materiality matches other similarly large historic residential buildings in the locality (i.e. central large blocks with lower wings on either side). There are even examples given of buildings sitting on prominent hillsides within the LVIA showing how such buildings fit into the wider landscape context.

Whilst I do not have a problem with this from a daytime view perspective as with the maturation of tree planting to the rear of the development the 'skylining' of the development from views to the south would gradually reduce over time, I am still concerned about the nighttime impact.

As noted in the landscape strategy, new development should seek to 'minimise and where possible reduce' light pollution. Reviewing the LVIA and the nighttime photomontages (in particular viewpoints 10/11) it is clear that the additional two storeys of lighting within the new main block stands out much more against the skyline than the current scheme even after year 15 particularly in winter.

I feel however, with careful fenestration detailing (with reduced light spill glass / black out blinds and curtains) these impacts can be managed so I am happy for this to be conditioned.

I have no concerns on the planting plans and landscape masterplan.

Wiltshire Council Ecology Team: No objection subject to conditions.

Wiltshire Council Drainage Team: Supportive subject to conditions.

Wiltshire Council Public Protection Team: No objection subject to conditions.

'We have recommended contaminated land conditions due to the findings of the Phase I Geo-Environmental Desk Study & Preliminary Phase II Site Investigation Report (Wardell Armstrong LLP, September 2022). Due to presence of lead, arsenic and expected asbestos containing materials in the made ground underlying development site, we would request to see further information regarding the contamination, proposed remediation strategy and verification that land is suitable for use at the conclusion of these works/investigations.

As stated in the Environmental Noise Survey (Hoare Lea, August 2023), detailed calculations will be required to be undertaken to determine refined glazing requirements once finalised plans are made available. We would expect to see these before condition can be discharged. A mitigation strategy that includes closed windows for noise without character will only be considered by ECP once all other acoustic mitigation measures have been considered and implemented where possible. In these circumstances, the number of closed windows must be restricted to a minimum of habitable rooms and never for a whole dwelling.

The principles of good acoustic design must be followed. We expect that ProPG: Planning & Noise, New Residential Development: Supplementary Document 2 Good Acoustic Design will be followed. Ventilation specification – this shall also include assessment of potential air quality impacts and where mechanical ventilation is being proposed the report shall include design criteria (including ventilation system design, flow rates, an assessment of overheating risk and the combined noise impact of noise break-through from the building envelope and the noise generated by the whole ventilation system inside of the dwelling).

We also recommend a Construction Environmental Management Plan (CEMP) is formulated – a plan to identify the steps and procedures that will be implemented during construction to minimise the creation and impact of noise and dust resulting from the site preparation, demolition, groundwork and construction phases of the development.'

Hierarchy Level 3 Dwelling layout and orientation

Many potential noise problems can be resolved through the careful design of noisesensitive premises. The following checklist should be considered as early as possible in the design of a scheme.

Measure	Detail
External dwelling layout	Locate non sensitive uses such as bin stores and garages on the side facing the noise source. Protect gardens with the building structure.
Internal dwelling layout	Avoid windows to habitable rooms such as bedrooms and living rooms facing towards the noise source.
Building height	Consider low rise dwellings that may be better shielded/protected by the topography or screening, or consider location and orientation of taller buildings that may provide screening for other parts of the site.
Innovative design strategies	Consider innovative design strategies including, but not limited to, courtyards, acoustic balconies, and single aspect dwellings to protect sensitive areas.

Wiltshire Council Climate Team: No objection subject to conditions

Wiltshire Council Arboricultural Officer: No comments.

<u>Wiltshire Council Rights of Way Team</u>: Objected. However, it should be noted that the applicant submitted additional information to resolve the PROW team concern and clarified there is no fence proposed around the proposed bat tower and amended its location so as to ensure that the bat tower would not obstruct the public footpath. As such officers are satisfied the scheme would not obstruct the route of the public right of way.

Wessex Water: No objection subject to condition.

'The proposed method of disposal for surface water runoff from the development would be to soakaway and the LLFA have agreed your approach with conditions. On the basis of the above, and that the application will be supported by a drainage strategy that demonstrates surface water runoff, overland flows or land drainage will not be discharged to a public foul sewer either directly or indirectly, we are prepared to remove our objection. This is subject to a suitably worded condition to ensure that we continue to be consulted on surface water strategy should it change from infiltration, to ensure surface water runoff, overland flows or land drainage from the proposed development does not discharge to a public foul sewer either directly or indirectly.'

Dorset & Wiltshire Fire and Rescue Service: No objection subject to a planning informative.

'In the event the planning permission is granted for this development, the development would need to be designed and built to meet current Building Regulations requirements. The Authority raises the profile of these future requirements through this early opportunity and requests the comments made under B5 of Approved Document B, The Building Regulations 2010 be made available to the applicant/planning agent as appropriate. The assessment of this development proposal in respect of Building Control matters will be made during formal consultation, however early recommendations are identified on the attached schedules and relate to the following areas:

• Recommendations identified under B5 of Approved Document B relating to The Building Regulations 2010

• Recommendations to improve safety and reduce property loss in the event of fire'

Cotswolds Conservation Board (Cotswolds National Landscape): 'In reaching its planning decision, the local planning authority (LPA) has a statutory duty to seek to further the statutory purpose of conserving and enhancing the natural beauty of the National Landscape.3 Further information on this new duty is provided in Appendix 1 below and the Board recommends that, in fulfilling this 'duty to seek to further the purpose', the LPA should: (i) ensure that planning decisions are consistent with relevant national and local planning policy and guidance; and (ii) take into account the following Board publications:

• Cotswolds National Landscape (CNL) Management Plan 2023-2025 (link);

• Cotswolds AONB Landscape Character Assessment (link) particularly, in this instance, with regards to Landscape Character Types (LCT) 11 Dip-Slope Lowland within which the site is located and LCT 4 Enclosed Limestone Valley from which the site may be visible;

• Cotswolds AONB Landscape Strategy and Guidelines (link) particularly, in this instance, with regards to LCT 11 (link), including Section 11.2, LCT 4 (link), including Section 4.2;

• Cotswolds AONB Local Distinctiveness and Landscape Change (link); and

• Cotswolds National Landscape Board Position Statements (link) with regards to Landscape-Led Development Position Statement (link) and its Appendices (link), Tranquillity Position Statement (link) and the Dark Skies and Artificial Light Position Statement (link) and its appendices (link 1, link 2, link 3).

Due to an unusually high number of development management consultations currently, the Board will not be providing a more comprehensive response on this occasion. This does not imply support for, or objection to, the proposed development.'

Natural England: No objection subject to mitigation proposed being implemented

NHS Wiltshire: No comments received

8. Publicity

The application was publicised by individually posted notification letters sent to neighbouring/properties within close proximity of the site and erection of site notices. As

a result of this publicity 45 representations have been received. The representations have been summarised as follows:

In support of the development -

- Support development 'I hope that the derelict buildings on the site will soon be replaced by this exciting and essential project.'
- 'We support the proposal and hope that residents of Winsley and beyond will also give their support recognising the aspiration of making Avonpark a resource for the wider community.'
- Modernisation program is supported
- The redevelopment will help to ensure the future viability of the village
- Will provide retirement homes for people form the area

Objecting to the development -

- Should provide habitat for swifts and other species that can adapt to the built environment
- Noise and dust during construction
- Stress to local/ vulnerable residents
- Units already unoccupied
- Adverse imapct on landscape
- Dominate/ adverse impact on skyline
- Detract from the enjoyment of this area of outstanding natural beauty
- Buildings are taller, have an urban aesthetic which would be out of character
- Adverse imapct on AONB/ adverse visual impact/ development would be incongruous and imposing
- Loss of rural character
- Increase in light pollution
- Negative impact on bat population/ local wildlife
- Increase in vehicle traffic/ car dependent scheme and access problems
- Contravenes requirements of the Cotswold AONB Management Plan
- Contravenes Wiltshire Council Character Assessment Landscape Type 10
- Density of the proposed buildings is too high
- Poor management of the existing trees/ removal of trees
- Adverse impacts on local health facilities/ already stretched infrastructure
- Poor/ limited consultation process
- Distinctive nature of villages should be retained
- Subitted documents are confusing
- Loss of care on site
- Poor design/ overdevelopment of site/ increased urbanisation
- Lack of parking on site
- Designed to maximise future revenue
- Proposed restaurant/cafe facility is not big enough
- No treatment room for GP
- No dedicated faith space

9. Assessment

9.1 Principle of Development

Section 38(6) of the Planning & Compulsory Purchase Act 2004 and Section 70(2) of the Town and Country Planning Act 1990 require that planning applications must be determined in accordance with the Development Plan, unless material considerations indicate otherwise.

Adopted Wiltshire Core Strategy Core Policy 46 titled 'Meeting the needs of Wiltshire's vulnerable and older people' states the provision of residential homes for older people will be supported where there is an identified need, within settlements identified in Core Policy 1 (normally in the Principal Settlements and Market Towns) where there is good access to services and facilities. In exceptional circumstances, the provision of specialist accommodation outside but adjacent to the Principal Settlements and Market Towns will be considered, provided that:

- a genuine, and evidenced, need is justified;
- environmental and landscape considerations will not be compromised;
- facilities and services are accessible from the site; and
- its scale and type is appropriate to the nature of the settlement and will respect the character and setting of that settlement

The proposed development at the existing Avonpark retirement village benefits from a well-established C2 land use. Notwithstanding the fact that the care element has ceased operating recently, the principle of the use of the site for extended care home purposes remains extant.

The application is accompanied by a report titled 'Specialist Housing Need for Older People in Wiltshire and was produced by STANTEC and dated Aug 2023. The report reviews the local drivers of need and demand for specialist housing for older people in Wiltshire and provides an assessment of local requirements.

The report concludes that in common with demographic trends across England, Wiltshire's older population (residents aged 65 and over) is growing significantly. In 2021 Wiltshire's older residents (65 and over) accounted for 22% of the total population. Over the 20-year period 2021 to 2041, Wiltshire's older population is projected to grow and account for 29% of the total population.

The most recent assessment of specialist housing for older people prepared on behalf of the Council is set out in the Swindon and Wiltshire Local Housing Needs Assessment (LHNA), Volume 2, published in February 2023. This report identified a substantial need for older peoples housing over the period 2016 to 2036 at over 8,500 units in Wiltshire.

Core Strategy Policy CP46 acknowledges that 'Wherever practicable, accommodation should seek to deliver and promote independent living.' Whilst it is recognised that the proposed development would involve the loss of care bed facilities and a shift away from

the institutional care home model to the provision of new purpose-built accommodation that would provide another form of specialist accommodation designed for older people.

The proposed modern extra care housing is characterised by accessible dwellings, and the scheme provides a range of on-site supportive services and registered care support offering a 24/7 service, available to all residents who require personal care.

The type of housing proposed includes homes for elderly residents with disabilities and those with long-term health problems who require specialist housing.

The submitted specialist housing needs study concludes that the current supply of specialist housing for older people (comprising both sheltered and housing with care elements) is insufficient to meet current and future needs.

It is therefore considered a genuine and evidenced based need has been justified for the proposed scheme. However other policies need to be appraised as detailed below.

9.2 <u>Site/Scheme Viability</u>

Adopted Core Policy 43 of the WCS sets out when affordable housing contributions would be required and indicates the proportion which will be sought from open market housing development, and for this part of Wiltshire, there is an affordable housing policy requirement to secure 40% (net) provision where there is demonstrable need in the Community Area.

Adopted Core Policy 45 requires affordable housing to be well designed, ensuring a range of types, tenures and sizes of homes to meet identified Affordable Housing need to create mixed and balanced communities. Core Policy 46 sets out details regarding the provision of new housing to meet the specific needs of vulnerable and older people and promote, wherever practicable, independent living.

The current scheme will be expected to provide an Affordable Housing contribution in line with the above policies (affordable housing policies apply to all housing which is self-contained, including extra care and assisted living schemes, where residents have their own self-contained accommodation). The housing enabling team has confirmed that there is a demonstrable need for affordable housing in this community area.

Proposals for extra care are expected to provide an on-site affordable housing contribution of a tenure/property mix to reflect the housing needs for the area. However, in exceptional circumstances the Council may consider an off-site financial contribution in lieu of on-site Affordable Housing provision - i.e.: only where it can be proven that on-site delivery is not possible. In such a case, an offsite financial contribution, to the equivalent value of 40% on-site provision, would be sought.

The application is however accompanied by a Financial Viability Assessment (FVA) produced by Newsteer dated Aug 2023. The FVA concludes (within paragraph 7.1) that –

'Based upon the findings herein the proposed scheme contained within the application produces a Residual Land Value below what is considered an appropriate Benchmark Land Value for this type of development whilst adopting an appropriate developers return in accordance with published guidance on the financial viability in planning process.'

The FVA by Newsteer was reviewed by a third party, BPS Chartered Surveyors (dated 22 March 2024) and conclude (within paragraph 1.6) that –

'The FVA prepared by Newsteer, dated August 2023, concludes that the scheme currently shows a negative residual value of approximately *. We have more recently been provided with a cost plan superseding the information contained in the FVA. In consequence of this, Newsteer has also provided an updated Appraisal dated 16th of February 2024, which shows that the residual value of the scheme has further decreased to a negative figure of * as a result of the increase construction cost estimate. On this basis, no affordable housing can viably be offered.'

*figure redacted by officers due to the confidential nature of the Viability Assessment

In recognition of the substantial negative costs of the proposed development, as detailed above, no commuted financial contribution towards affordable housing can viably be offered.

Following the conclusion of the independent assessment of the viability assessment, the applicant was invited to provide a further supporting statement in recognition of the net loss the development would generate. The statement is reproduced below.

"...In order to assist the Council, I would point out that RVG is an operator of retirement communities created in 2017 when it purchased a business which owned Avonpark amongst a number of others. In doing so, it took on an existing set of circumstances and an obligation to Avonpark's residents, many of whom are leaseholders. It made a commitment to them. The redundant care home floor space leaves a physical hole at Avonpark and necessitates changes to how amenities and services are provided, both physically and financially. The proposals as represented in the planning application are the most commercially viable RVG has been able to arrive at following an extensive iterative process. In short, RVG does not have the luxury of doing nothing and the proposals are the best solution, so RVG proposes to bring them forward irrespective of the fact that they are commercially unviable in the terms of a planning FVA...".

The applicant continues –

'We would also note that these types of schemes are long term businesses for the operator which will seek to come to a more positive financial position in the years to come than that reached at the post-development stage.

Clearly the improvements to the scheme now being proposed will have significant social benefits to the current residents and new ones to come. They will also make the business more viable moving forwards.'

A full copy of the applicants agreed viability position is attached within Appendix A – which is attached to this committee report.

9.3 Housing Land Supply (HLS)

For the purposes of the revised NPPF, Wiltshire Council is a 'paragraph 77 authority'; and, because Wiltshire Council has an emerging local plan that has now passed the Regulation 19 stage of the plan-making process, with both a policies map and proposed allocations towards meeting housing need, it is now 'only' required to identify and update annually a supply of specific deliverable sites sufficient to provide a minimum of four years' worth of housing against a 5 years supply. This situation will remain for a period of two years from the publication date of the revised NPPF.

The Council's most recent Housing Land Supply Statement [HLSS] (published May 2023; base date April 2022) sets out the number of years supply against local housing need as 4.60 years. This changed to 4.59 years following a more recent appeal decision. These figures exceed the 4-year threshold now applicable to Wiltshire, and this means that the relevant policies of the WCS are considered up-to-date and that the planning balance is 'level' rather than 'tilted'. In terms of paragraph 11 of the NPPF, for decision making part 11(c) is now relevant.

As such, with a level balance the weight to be given to the housing delivery policies of the WCS, notably CP1 and CP2, has reverted to substantial.

As referenced above, this proposal would comprise a redevelopment of the existing Avonpark care village site, and through the detailed assessment and acknowledgement of housing need and the delivery of specialist new accommodation, this application is supported by officers in accordance with the adopted Wiltshire Core Strategy and the NPPF.

9.4 Impact on Openness of the Green Belt

The site is located in the Green Belt. NPPF Paragraph 142 states that the fundamental aim of the Green Belt policy is to prevent urban sprawl by keeping land permanently open; and that the essential characteristic of Green Belts is its openness and permanence. In terms of openness, there does however need to be a full understanding about pre-existing baseline conditions for previously developed site, such as Avonpark.

NPPF Paragraph 152 clarifies that inappropriate development is, by definition, harmful to the Green Belt and should not be approved except in 'very special circumstances'. Paragraph 153 stresses that "when considering any planning application, local planning authorities should ensure the substantial weight is given to any harm to the Green Belt. 'Very special circumstances' will not exist unless the potential harm to the Green Belt by reason of inappropriateness, and any other harm resulting from the proposal, is clearly outweighed by other considerations".

Paragraph 154 directs that the construction of new buildings in the Green Belt should be considered as 'inappropriate development', unless the proposals satisfy the exemptions set out within pages 44 and 45 of the NPPF. The exemptions *inter alia* includes, 'the replacement of a building, provided the new building is in the same use and not materially larger than the one it replaces' (criteria d); and g)) 'limited infilling or the partial or complete redevelopment of previously developed land, whether redundant or in continuing use (excluding temporary buildings), which would not have a greater impact on the openness or the Green Belt than the existing development, or not cause substantial harm to the openness of the Green Belt, where the development would re-use previously developed land and contribute to meeting an identified affordable housing need within the area of the local planning authority'.

In this case the development consists of the demolition of two buildings which would be replaced by 2 new buildings as well as the refurbishment of a third building.

The application is accompanied by a Landscape, Visual and Green Belt Impact Assessment produced by STANTEC UK and dated Aug 2023 which represents a comprehensive assessment, and is supported by officers.

The proposed development would involve the demolition of (two) two/three-storey buildings resulting in the loss of 16,539m3 of cubic volume and 4,320m2 of floorspace. The erection of the two new buildings referenced as Blocks A and B along with the proposed loft conversion and extension of Alexander Hall would result in an increase in cubic volume of 26,117m3 and a floorspace increase of 8,670m2. This would result in an approximate 58% increase in volume and a 99% increase in the overall floorspace (although it should be noted that the floorspace increase for Alexander Hall is due the conversion of the loft space to provide a third floor).

Volume to be demolished

Alexander Heights – 9,443m3 Fountain Place/ Hillcrest House – 7,096m3 Total = 16,539m3

Volume to be constructed

Alexander Hall – 791m3 (total increase) Block A – 10,177m3 Block B – 14,283m3 Plant enclosure – 845m3 Bat tower (mitigation measure) – 21m3 Total = 26,117m3

Floorspace lost due to demolition (gross external)

Alexander Heights – 2,300m2 Fountain Place/ Hillcrest House – 2,020m2 Total = 4,320m2

Floorspace gained (gross external)

Alexander Hall (extending into existing loft space at third floor level) – 565m2Building A – 3,820m2Building B – 4,285m2Total = 8,670m2

The height of proposed Block A would be 16.7 metres (excluding chimney stacks), while the height of building Block B would be 17 metres resulting in an increase in height of the development by between 5 and 6 metres over that of the existing three storey buildings (which are between 10.8 and 11.2 metres).

In terms of the existing arrangement, the footprint of the buildings to be demolished amounts to 1,878 sqm while the proposed development would have a footprint of 1,808 sqm, representing a very minor decrease in the building footprint overall.

In terms of the visual impact of the development, from the immediate south, the steep topography and the dense Murhill woodland limits views of the site to mainly Alexander Hall. Further away from the site, mid and long-range views are gained from the south across the river valley in and around Freshford, Limpley Stoke and Upper Westwood – which picks up the south facing elevations as detailed below.



Existing and Proposed Views during Winter (top 2 panels) with a zoomed in view – bottom panel – from Tyning Road, Freshford looking north towards the site

Where visible, the existing buildings within the site are seen on top of the valley, in a well wooded setting. The visual impact of the scheme, as seen from the south of the site beyond Freshford and to the west at Limpley Stoke, would not be significant. Although it is recognised there would be a visual impact on the openness of the Green Belt, due to the increase in height of the buildings, the development would be viewed alongside existing development on site and against the backdrop of the tree lined quarry ridge to the rear of the site (as detailed below).



Existing and Proposed Views during Winter (top 2 panels) with a zoomed in view shown in the third panel – looking north from Crowe Hill, Limpley Stoke

Views of the site from the north are limited, and principally from the open space to the north of the site, along the B3108 and from public footpath WINS17 adjoining the site. Where the site is seen, filtered views of the existing upper storeys and rooflines are obtained through the emerging woodland belt above the north face of the quarry and between existing mature vegetation adjoining the existing car park.

Although the proposed new 5 storey buildings would be more prominent when viewed from the open space to the north of the site, and from the highway whereby the additional floors would be visible, the site and new development would still benefit from some filtered views by existing trees, and the new proposed tree planting would help reduce the urban mass over time, as the trees mature.



Existing and Proposed Views during Winter (top 2 panels) with a zoomed in view shown in the third panel (above) – taken from Winsley Hill Road looking south towards the site

The existing topography, notably the quarry landform, in combination with the dense woodland significantly limits views of the site from the east. There are filtered views of the site from the west, obtained along Winsley Hill as well as the public footpath WINS17, that mainly relates to Alexander Place. However, with the support from the Councils landscape officer and Natural England, officers have concluded that the visual impact of the development on the openness of the Green Belt when viewed from the east or west would be minimal.

When viewed from the south, the proposed development would continue to be seen against the backdrop of the existing quarry wall and woodland and given the well-established built-form, and the existing buildings being seen on the hilltop, the elevated form of the new proposed development, would not appear harmful; and the fundamental character of this part of the Green Belt would not demonstrably change. The development would result in taller buildings, but the character and openness of the Green Belt would not be detrimentally affected.

It is also important to appreciate that although the new proposals comprise a 5th storey within Building Block A, it would be set back with a double pitch configuration, that would help reduce its massing effects. Likewise, the fifth floor of Building Block B would also be set back from the main elevations, reducing the overall visual impact of the buildings as detailed in the section drawings below.



Proposed section though Building A



Proposed section though Building B

With respect to visual impacts, officers are satisfied that the openness of the Green Belt would not be harmed given the extent of site containment, the woodland setting, the filtering offered by existing (and proposed) tree planting and recognising that the application proposal does seek to demolish redundant or underused 3 storey buildings utilising brownfield land, and given the significant specialist housing needs, officers conclude that the revised scheme is supported by policy and is consistent with the essential terms of the NPPF.

It is equally important to appreciate that NNPF paragraph 154 criteria d, does not preclude larger new development replacing existing buildings. The 'test' rests upon whether a new development would be 'materially larger than the one it replaces'. The NPPF does not prescribe what is meant by 'materially larger', which means, it is a decision for the Council to make based on a full understanding of the baseline impacts and being fully cognisant of how the new development would integrate with its surroundings; and that can only be fully appreciated by a site visit – which officers strongly encourage elected members to attend prior to the committee meeting, to see for themselves the site at close quarters as well as being viewed from various public vantages in the local area.

Officers fully accept the proposals would result in a larger built form, but through the various assessments and receipt of revised and additional submissions, the scheme is considered acceptable, and would not be in conflict with NPPF chapter 13 and paragraphs 142 and 154.

Officers respectfully argue that this application requires a qualified understanding on the material effects, and to assist the elected members before convening as the western area planning committee, an officer lead site visit shall be offered.

Should members not be convinced by the above conclusion in terms of the visual or spatial effects of the proposed development, due regard must be given to any 'very special circumstances' to which NPPF paragraph 152 refers.

As with the visual and spatial impact assessment, planning judgement is required in terms of applying weight to the relevant economic, social and environmental benefits of the scheme – which the following section refers to.

- Economic Benefits The development would provide approximately £493,000 in CIL payments to the Council to fund new local infrastructure projects. In addition, there would be some short-term benefits during the construction phase of the development; and post construction, there would be employment opportunities for the new supporting services. Cumulatively these benefits can be given significant weight.
- 2. Social Benefits Notwithstanding the viability conclusions, the scheme would provide a net increase of 71 specialist care units for the elderly at a time when there is a significant demand, which is projected to increase in the future. In addition, a new bus stop along Winsley Hill Road opposite the site access has been negotiated with some improvements to the site access (which are covered in more detail in the highway impact section of this report). These benefits can also be given significant weight in the determination.
- 3. Environmental Benefits The development would provide a Biodiversity Net Gain (BNG) that would result in a 33.07% increase in new habitat and 28.35% increase in hedgerow provision (which are covered in more detail in the ecology impact section of this report). The scheme would also deliver 77 additional trees and new shrub planting, new hedgerows, provision of rainwater garden and wild grass planting. The existing ornamental gardens would be redesigned and include new planters, croquet court and amenity grassland. These benefits can also be given significant weight in the determination.

Whilst it may be argued that the above listed economic, social and environmental factors individually do not represent 'very special circumstances', officers argue that cumulatively they have sufficient weight and represent 'very special circumstances' that would counter any opposition to the additional bulk/mass of the proposed development through the additional 2 storeys, and as such, should members reach the view that the proposal is 'inappropriate development' when tested against NPPF para 154, NPPF para 152 requires those very special circumstances to be fully appreciated as part of any planning judgement and decision.

As far as officers are concerned, the development accords with national policy as set out within the NPPF, and in particular paragraphs 142, 152 and 154, and that the scheme should not be considered inappropriate development that would harm the openness of the Green Belt.

9.5 Impact on the character of the area/ Cotswolds National Landscape

Adopted WCS Core Policy 51 states that development should protect, conserve and where possible enhance landscape character and must not have a harmful impact upon landscape character. The policy requires applications to demonstrate how development proposals conserve and where possible enhance landscape character through sensitive design, landscape mitigation and enhancement measures.

Adopted WCS Core Policy 57 requires a high standard of design in all new developments and states that development should respond positively to the existing townscape and landscape in terms of building layout, built form, height, mass, scale, building line, plot size, design, materials and streetscape.

NPPF Paragraph 180 states that planning decisions should recognise the intrinsic character and beauty of the countryside, and the wider benefits from natural capital and ecosystem services.

The application site is relatively well-contained. Open fields adjoin the site to the north, east and west, with the land to the immediate south forming part of the Murhill Ridge Woodland. Immediately to the north of the site is a football pitch which is outside of the applicant's ownership.

The application is accompanied by a Landscape, Visual and Green Belt Impact Assessment produced by STANTEC UK and dated Aug 2023 which was subsequently supported by an addendum dated January 2024 along with a suite of proposed landscape planting and arrangement plans.

The 3.7ha site comprises a range of built forms from single storey to three storey buildings with considerable footprints, and extends east-west to about 325 metres. The site has datums of between 120-125metres (AOD). The site steps up to the east forming a small plateau, where properties known as Avon Heights are located. The remainder of the site is essentially flat and is contained by the quarry wall to the north and the steep valley slope of Murhill to the south. The distinctive quarry wall is typically hidden by existing buildings when viewed from the south. The buildings on site include blocks of varying ages and styles up to 3 storeys of 12m height. Within close proximity to the largest of the existing buildings on-site, there is an ornamental garden to the south of Hillcrest House which would be improved and adapted as part of the new scheme.

Beyond the site's immediate woodland surroundings, the topography changes dramatically as one travels further westward and southward, although there are small blocks of woodland and orchards present. The plateau, to the north of the site, typically has a more open vegetated structure, where walls form field boundaries instead of hedgerows. Directly to the north of the site along the quarry face, is a belt of mixed woodland. There are also a number of trees within the site, and these include the protected beech and sycamore and numerous ornamental specimens including some non-native coniferous species on the southern terrace.

The submitted Landscape and Visual Impact Assessment (LVIA) recognises that the landform of the site is considered to be of medium-high value while the evergreen and deciduous planting throughout the site, some of which is uncharacteristic of this area, is considered to be of medium value. The ornamental garden open space provides space for activities by local residents and enables views across and, in some cases, beyond the site and assists in separating the built form from the adjacent landscape.

However, the design of the gardens lacks overall coherence in the planting design approach and is considered to be of medium value.

Although the site is part of the wider Cotswold National Landscape and features a distinctive landform pattern, it comprises built forms that are not in keeping with the vicinity, due to the articulation, massing, roofscape, colour and materiality. As such the site and its immediate context are considered to be of medium value.

The submitted LVIA provides the evidence that views of the site from the north are limited to near distances, principally within the open space to the north of the site along the B3108 and from public footpath WINS17 adjoining the site. Where the site is seen, only densely filtered views of the upper storeys and roofline of existing buildings are obtained through the emerging woodland belt above the north face of the quarry or between existing mature vegetation adjoining the existing car park.

The existing topography, notably the quarry landform, in combination with further dense vegetation, prevents views of the site from the east. There are filtered views of the site from the west, mainly of Alexander Place, and are obtained along Winsley Hill as well as the public footpath WINS17.

From the immediate south, the steep topography and the dense woodland limits views of the site to mainly Alexander Hall.

Further from the site, a number of views are obtained from the south across the river valley in and around Freshford, Limpley Stoke and Upper Westwood of the south facing building elevations. Where visible, the existing buildings are seen on top of the hilltop amidst a heavily wooded setting. Photo views from south of Freshford and from the north adjoining Winsley Hill Road are included within early sections of this report.

Although it is recognised that the additional 5m height of the two proposed new buildings (namely Blocks A and B) would increase the visual perception of these buildings in this landscape setting, the vertical scale of the development, and some design mitigation measures are proposed to alleviate the visual effects.

The mitigation measures include the setting back of the fifth floor for Block B and set back the position of the fifth floor for Block A and use dormer windows in order to provide articulation in the roofscape. These features would assist in breaking up the massing of the buildings on the skyline, and avoid the perception of a continuous monolithic roofline. In addition, the new proposed built form would typically continue to be lower than the prevailing existing skyline formed by the canopy trees/woodland on the plateau edge.

When viewed for the north on the footway flanking Winsley Hill Road, the increase in built form would be viewed through the existing wooded area north of the quarry edge (to be retained and enhanced) and during the summer this would be limited to the roofscape of the buildings only. When viewed from the west the development would be barely visible and where seen, the increased vertical scale of the development would be seen in the context of the existing built form. When viewed from the south and southeast and in particular from Freshford and Limpley Stoke, the replacement buildings would be seen against the substantial woodland on the north quarry edge and seen within the context of the existing built form.

A nighttime appraisal was undertaken in February 2023, to identify the existing light sources that form part of the character of the night sky in the area within and surrounding the site. In addition, a Lighting Design assessment undertaken by Hoare Lea dated January 2024 was completed.

The site is of course, developed with some significant buildings that are used/inhabited and there is a significant range of light sources, most notably external lighting associated with access routes, building frontages and car parking; as well as the softer lighting emitted through windows.

The appraisal concludes that the character of the night sky in landscape in the vicinity of the site, is of medium value owing to the National Landscape designation.

Although the proposed development is of a larger vertical scale than the existing built form and has more window openings, the exterior lighting design proposals aim to minimise upward light pollution and homogenise the colour temperature of the lighting across the site to warmer tones from the existing harsher cooler tones. These measures would bring about some betterment and limit the perceived glare and light spill beyond the site boundary and reduce light spill onto the buildings within the site. It would also limit sky glow and furthermore, the introduction of new planting would filter the perceived light on the ridgeline.

In terms of the light spill comments provided by the Council's landscape officer, the introduction of reduced light spill glass and use of black out blinds and curtains would robustly mitigate against harmful effects. As such a planning condition is recommended to require the submission of the mitigation details for the Council to approve in writing prior to the development being brought into use and that the said mitigation measures are maintained for the lifetime of the development.

With the implementation of the planning condition, the impact of the development on the night sky would be mitigated.

It should be noted that the submitted LVIA does conclude that the only adverse effects from the increased height and bulk of the replacement buildings are anticipated from near distances to the north when the site is viewed from public footpath WINS17. However as stated above the replacement buildings have been designed to break up the vertical and horizontal scale and views of the development would be reduced by additional tree planting along the northern quarry ridge.

The scheme also includes the enhancement and retention of trees on site, the planting of 77 new trees throughout the site, new shrub & hedgerow planting, creation of a rainwater garden and wild grass planting. The ornamental gardens would also be redesigned and include new planters, croquet court and amenity grasslands – as detailed on the landscape arrangement plan below.



Landscape General Arrangement Layout Plan (Drg no. BL-LD-101 rev C)



Proposed landscape plan – southern area (Drg no. BL-LD-103 rev C)

Although the proposed replacement buildings would be visible from the valley to the south, from the southeast and from the highway to the north, on balance, the development would not intrude negatively on the protected landscape. The proposed development complies with local and national policy.

9.6 Impact on the amenity of adjacent neighbouring residents

Adopted WCS Core Policy 57 requires a high standard of design in all new development that is required to have regard to the compatibility of adjoining buildings and uses and the impact on the amenities of existing occupants including the consideration of noise, odour and light pollution.

It is recognised the scheme would have some impacts on existing residents within the site in terms of noise and general disturbances during the construction phase of the development. However, officers are satisfied that subject to the submission of an appropriate Construction Management Plan prior to commencement of demolition works, the Council would need to agree to the working practices, working hours and impose any necessary mitigation measures to limit the impact of the construction works on local residents.

The nearest residents to the development are located at Alexander Place, Kingfisher Court and the units fronting Deanery Walk (and in particular no's 1 to 6 Deanery Walk). It is not however considered that the erection of Block A would have a harmful impact on

the amenity of the adjacent neighbours in terms of loss of light/ overshadowing due to the location and juxtaposition of the new development in relation to existing adjoining neighbours and in particular the future residents of Alexander House.

The erection of Block B would have some impact on residents of 1 to 6 Deanery Walk through some loss of light/ overshadowing effects. However, the position of Block B would be located behind the eastern elevation of Deanery Walk which would be located directly south of the replacement building. The building would also be positioned further north than the existing building identified for demolition. Although there would be some loss of light, it would be temporary in the latter part of the day as the sun moves east to west, with the level of overshadowing not being considered so harmful as to warrant a recommendation for refusal.



Replacement Block B in foreground and relationship with the on-site properties fronting Deanery Walk

The nearest other residential properties to the site (excluding the on-site residents) are located to the east of the site off Quarry Close (and over 170 metres from the proposed replacement building block B), and approximately 110 metres to the south off Murhill and approximately 75 metres to the southwest, at Murhill.

Due to these separation distances and intervening buildings and topography, it is considered the scheme would have no adverse impact on the amenity of neighbouring residents in terms of overlooking/ loss of privacy or overbearing impact.

9.7 Ecology Issues

Adopted WCS Core Policy 50 requires that all development proposals must demonstrate how they protect features of nature conservation and geological value as part of the design rationale. There is an expectation that such features shall be retained, buffered, and managed favourably in order to maintain their ecological value, connectivity and functionality in the long-term. Furthermore, the policy specifies that all development should seek opportunities to enhance biodiversity.

Paragraph 186 of the Framework states if significant harm to biodiversity resulting from a development cannot be avoided, adequately mitigated or compensated, then planning permission should be refused.

The application site is located within a consultation zone for bats associated with the Bath & Bradford on Avon Bats Special Area of Conservation (SAC) and therefore has the potential to result in significant adverse impact on the special features of that site.

As part of their assessment of the application, the Council's ecologist completed a Habitat Regulations Assessment (HRA) under Section 63 of the Habitats Regulations (acting as the Competent Authority) to determine the potential significant effects and the suitability of any measures proposed to avoid or mitigate those effects.

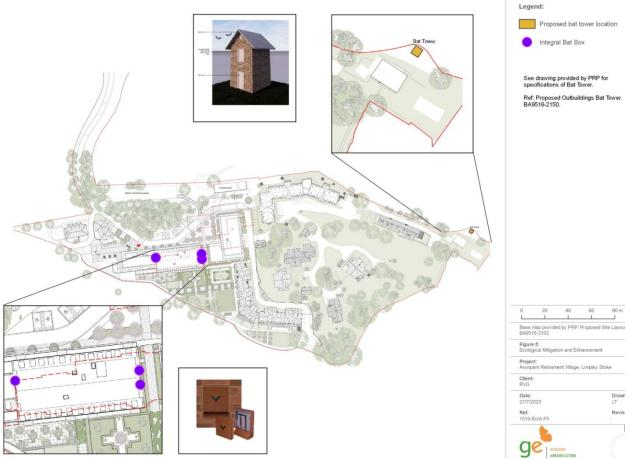
The application is also accompanied by an Ecological Impact Assessment produced by GE Consulting dated Jan 2024, a Shadow Habitat Regulations Assessment by GE Consulting dated December 2023 and a Lighting Design Assessment by Hoare Lea dated January 2024.

The ecology surveys confirm the presence of roosting bats within two buildings on site (Alexander Heights and Alexander Hall), this comprised day roosts for common pipistrelle, soprano pipistrelle, serotine and brown long-eared bat. Alexander Heights was also found to support a night roost for lesser horseshoe bats. Bats were also found to use the site for foraging.

The ecology report makes a series of recommendations within Section 5 pursuant to the precautionary measures to be implemented as part of the development to ensure that the protected species are not adversely impacted by the works.

These include avoidance measures, recommendations for sensitive lighting during construction and operation, and compensation for the loss of bat roosting and bird nesting habitats – with the following mitigation and enhancement measures being identified and recommended in the ecology report (and as detailed in the suite of plans) –

- A bat tower which will be designed to provide opportunities for bats (including SAC species; lesser horseshoe, greater horseshoe and Bechstein's bat), barn owl and other nesting birds
- Bat boxes for crevice dwelling bats on the western and eastern gables of the proposed Block A building.
- Bird boxes on retained trees and on the bat tower
- Habitat piles/hibernacula for common reptiles
- Hedgehog houses
- Enhancement of existing habitats and new planting designed to enhance biodiversity and benefit foraging bats, invertebrates and birds



Ecological Mitigation and Enhancement Plan (Drg no. 1519-EcIA-F5)

In terms of Biodiversity Net Gain (BNG) the proposed development footprint is largely confined to an area with existing buildings, hardstanding and areas of ornamental planting. The submitted Biodiversity Metric indicates that the proposals would result in a 33.07% (5.48 units) increase in terms of habitat and 28.35% (0.84) increase in hedgerow units, which is supported by the Councils ecologist, Natural England and planning officers.

Subject to the above mitigation measures being conditioned on any approval there are no objections to the scheme from the Councils ecology team or Natural England.

9.8 <u>Highway/ Access/ Parking - PROW Issues</u>

Adopted WCS Core Policy 61 seeks to ensure that all new development is capable of being served by a safe access to the highway network. Core Policy 64 sets out to manage the demand for parking and sets residential parking standards based on minimum parking standards.

Paragraph 115 of the NPPF states development should only be prevented or refused on highways grounds if there would be an unacceptable impact on highway safety, or the residual cumulative impacts on the road network would be severe.

The application is accompanied by a Transport Assessment produced by Peter Evans Partnership and dated Aug 2023. The Assessment considers the accessibility of the site by car and non-car means. It provides an assessment of the transport and highway related matters associated with the care home facility and identifies the transport implications of the proposals on existing traffic and safety conditions.

The redevelopment site is part of the Avonpark Village retirement accommodation and care facility which comprises a number of buildings and dwellings across the wider site. The existing accommodation includes some 89 self-contained apartments, bungalows and houses for independent living and some 85 serviced care bedrooms. Access to Avonpark Village is provided at a priority junction off the south side of the B3108 Winsley Hill. The internal driveway continues south from the access into the main part of the site and connects to a number of internal side roads that link to the accommodation and communal buildings and car parking. Car parking with a total of 130 car spaces is provided across the wider site located in a mix of a main car park on the north side of Avonpark and parking courts, individual parking bays and garages adjacent to buildings. The nearest bus stops to the site are provided on Winsley Hill adjacent to the site access.

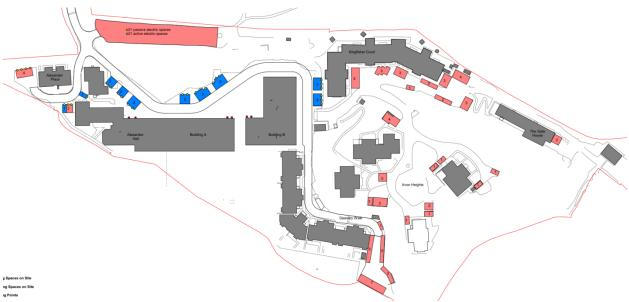
The net increase in retirement flats comprises 71 units to provide a total of 160 units across the Avonpark site with all of the 85 previous care home units being removed from the site. Approximately 10 additional staff are likely to be employed which would take the total to some 33 staff.

The existing vehicular access off Winsley Hill and initial section of the internal road past the main car park and adjacent to Alexander Place and Alexander Hall would be retained. The road through the main part of the site would be diverted along a new 5.5m wide section of road around the northern and eastern sides of the new buildings and reconnect to the existing roads serving Kingfisher Court/Avon Heights/The Gate House and Deanery Walk. An area for dropping-off/collecting staff, visitors and residents as well as for receiving goods would be provided off the new road section adjacent to the proposed main building entrance.

A section of shared space pedestrian route would be delineated along the road from the main car park, adjacent to Alexander Place and a number of parking bays to the new main building entrance. Sections of new footway are proposed alongside the diverted road and along a covered walkway adjacent to the new buildings to connect to the existing footways on Deanery Walk. A separate footpath between the new buildings would provide a pedestrian route to the retained gardens. A new stepped footpath is also proposed as a pedestrian route between the eastern end of the main car park and the ground floor level of the new buildings.

The existing main car park and parking courts/bays at Alexander Place, Kingfisher Court, The Gate House, Avon Heights and Deanery Walk would be retained for ongoing resident, staff and visitor use. Some 22 car spaces are proposed as part of the redevelopment scheme with two new bays added in the Alexander Place parking court and the remainder provided as perpendicular bays off the diverted access road. Eight of the bays nearest to the new buildings would be designed for disabled use. A total of 132 spaces including the eight garages at Avon Heights would therefore be provided across the site.

The use of the car parking for residents, staff and visitors would continue unrestricted as is currently permitted.



Proposed Parking Plan (Drg no. BA9516-2171)

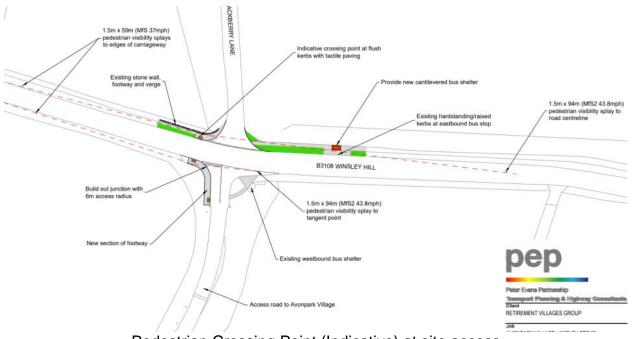
Electric vehicle charging points are proposed at 21 of the car spaces in the main car park and an additional two parking bays near the main entrance to Building Block A. The necessary EV Infrastructure shall also be installed for 21 spaces in the main car park and 26 spaces at Alexander Place, Alexander Hall, Block A and Block B to allow for future connections subject to demand.

Cycle stands to provide 12 cycle parking spaces for staff and visitor use are proposed at a number of locations along the frontage to the new buildings.

In terms of site servicing, the collection and disposal of waste and recyclables for the new flats would be incorporated into the existing procedures. Day-to-day deliveries for the operation of the communal facilities/ administration would continue as for the existing facilities.

Following negotiations with the Councils highways team, an improved pedestrian crossing adjacent the site access shall be provided. Works include widening the existing junction, provision of a new footway and new eastbound cantilevered bus shelter (to be funded

through a s278 agreement) are all part of the revised submission – which are detailed in the plan below.



Pedestrian Crossing Point (Indicative) at site access

There are no objections to the scheme from the Council's highway team and the proposal, as revised accords with the NPPF and paragraphs 114 and 115, and local plan policies.

9.9 Drainage Issues

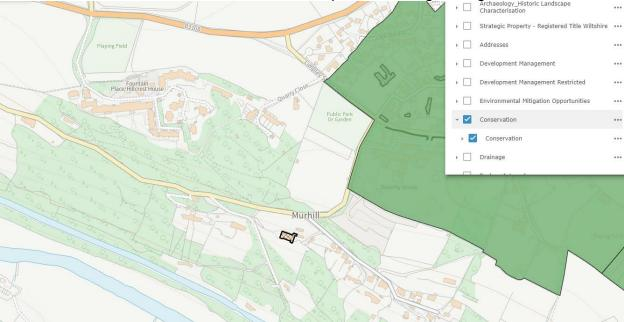
Adopted WCS Core Policy 67 states all new development should include measures to reduce the rate of rainwater run-off and improve rainwater infiltration to soil and ground (sustainable urban drainage) unless site or environmental conditions make these measures unsuitable. Paragraph 167 of the Framework states 'When determining any planning applications, local planning authorities should ensure that flood risk is not increased elsewhere. Where appropriate, applications should be supported by a site-specific flood-risk assessment'.

The proposed development site lies wholly within Flood Zone 1. However, a small part of the site, to the front of Alexander Hall is subject to surface water flooding. However, the application is accompanied by a Flood Risk Assessment & Drainage Strategy produced by Quadconsult Limited and dated Aug 2023. Following negotiations with both the Council's drainage team and Wessex Water (following initial objections), it has been agreed that surface water would be discharged via a new soakaway in a field to the west of the application site (land outside of the intended development site but within the ownership of the applicant). The detailed submission of an updated drainage strategy and provision of the surface water soakaway can be conditioned.

In terms of foul water drainage, the current combined sewer for foul water disposal would be re-used and the scheme, subject to conditions is considered policy compliant.

9.10 Impact on Surrounding Heritage Assets

Winsley Conservation Area is located 210 metres to the east of the site (notated in dark green) with the nearest listed building (at Murhill House) being over 200m to the southeast – shown below as hatched) which are considered sufficient separation distances to ensure there would be no detriment to their respective settings or significance.



The development would therefore accord with s.66 and 72 of the Act, and be compliant with the NPPF and adopted Core Strategy Core Policy 58.

9.11 Other Issues

Concerns have been raised by third parties that the developer did not engage in sufficient community involvement. Whilst officers encourage developers to positively engage with local communities prior to a formal planning submission, such involvement cannot be forced upon a developer. Notwithstanding the above, officers note the supportive comments provided by Winsley Parish Council about the applicant's level of engagement with the on-site residents and with the Parish Council.

10 Conclusion (The Planning Balance)

Planning law requires that applications for planning permission must be determined in accordance with the development plan unless material considerations indicate otherwise.

The application is seeking permission for the demolition of two existing buildings (namely Fountain Place/ Hillcrest House, and Alexander Heights), that would be replaced by two new buildings (known as Block A and Block B) as well as the refurbishment of Alexander Hall, and various on-site landscape and access/parking improvement works.

As far as the Green Belt is concerned, NPPF paragraph 154 directs that the construction of new buildings in the Green Belt should be considered as 'inappropriate development', unless the proposals satisfy at least one of the listed exemptions. The exemptions include, *inter alia*, the replacement of a building, provided the new building is in the same use and is not 'materially larger' than the one it replaces. The NPPF does not stipulate what materially larger means, and as such, it requires a planning judgement for the LPA to make. Officers are of the view that the proposal would be larger, but not materially harmful to the Green Belt in terms of the effect on the openness.

NPPF paragraph 152 of the Framework also states that inappropriate development is, by definition, harmful to the Green Belt and should not be approved except in 'very special circumstances. The application site constitutes previously developed land and has a highly urbanised character from within the confines of the application site. The proposal would not substantially increase the built footprint of the site. Indeed, there would be a modest reduction and the levels of urbanisation would remain well-contained.

In terms of the spatial and visual impacts of the development in Green Belt terms, officers are satisfied that the development would accord with the essential tests set by the NPPF. In addition, officers hold the view that there are some very special circumstances pursuant to economic, social and environmental benefits which merit substantial weight.

The development would provide a net addition of 71 residential specialist homes with onsite supportive care for the elderly to meet a recognised need in the Wiltshire area, which also merits substantial weight.

Officers are satisfied that the proposed development would not harm neighbouring residential properties or the amenities of existing residents on the site. Sufficient off-road parking can be provided, and the development would be served by a safe access to the road network, which would be supplemented by improved highway works and the provision of a new bus shelter. Subject to conditions, a surface water drainage solution would ensure that all the drainage matters are fully addressed. Officers are also satisfied that the proposed development would have no adverse impact on local biodiversity, protected species, or protected habitats; and there would be no detriment to the settings or significance of local heritage assets.

RECOMMENDATION: APPROVE subject to conditions

1. The development hereby permitted shall be begun before the expiration of three years from the date of this permission.

REASON: To comply with the provisions of Section 91 of the Town and Country Planning Act 1990 as amended by the Planning and Compulsory Purchase Act 2004.

2. The development hereby permitted shall be carried out in accordance with the following approved plans:

Existing Block Plan scale 1:500 drg no. BA9516-2001 Proposed Block Plan scale 1:500 drg no. BA9516 2101 Existing Site Plan scale 1:500 drg no. BA9516-2002 Proposed Site Plan scale 1:500 drg no. BA9516-2102 rev B Existing Location Plan scale 1:1250 drg no. BA9516-2000 Proposed Location Plan scale 1:1250 drg no. BA9516-2100 Proposed External Plant drg no. BA9516-2151 Kingfisher Court - Proposed Plans scale 1:200 drg no. BA9516-2160 Proposed Bat Tower drg no. BA9516-2150 Bay Study Alexnader Hall drg no. BA9516-2143 Bay Study Building A drg no. BA9516-2141 Bay Study Building B drg no. BA9516-2142 rev A Bay Study Alexander Hall – Entrance drg no. BA9516-2144 Proposed Ground Floor Plan drg no. scale 1:200 drg no. BA9516-2110 Proposed First Floor Plan drg no. scale 1:200 drg no. BA9516-2111 Proposed Second Floor Plan drg no. scale 1:200 drg no. BA9516-2112 Proposed Third Floor Plan drg no. scale 1:200 drg no. BA9516-2113 Proposed Fourth Floor Plan drg no. scale 1:200 drg no. BA9516-2114 rev A Proposed Roof Plan scale 1:200 drg no. BA9516-2115 rev B Proposed Elevations Alexander House scale 1:100 drg no. BA9516-2132 Proposed Elevations – Block A scale 1:100 drg no. BA9516-2133 rev A Proposed Elevations – Block B scale 1:100 drg no. BA9516-2134 rev A scale 1:250 drg no. BA9516-2130 rev A scale 1:250 drg no. BA9516-2131 rev B Demolition Plans scale 1:500 drg no. BA9516-2030 Demolition Elevations scale 1:250 drg no. BA9516-2031 Proposed Parking Plan scale 1:500 drg no. BA9516-2171 Waste Strategy scale 1:500 drg no. BA9516-2170 Post Development BNG Plan ref 1519-EcIA-F4 Rev 1 Ecological Mitigation and Enhancement ref 1519-EcIA-F5 Landscape General Arrangement Overview scale 1:500 drg no. BR-LD-100 Rev C Landscape General Arrangement Layout Sheet scale 1:400 drg no. BR-LD-101 Rev С Landscape General Arrangement Sheet 1 scale 1:200 drg no BL-LD-102 Rev C Landscape General Arrangement Sheet 2 scale 1:200 drg no BL-LD-103 Rev C Landscape Proposals., Planting Plans, Plant Schedule scale 1:500 drg no. BL-LD-

200 Rev B Landscape Planting Proposals Sheets 1 to 5 (Sheet 1 drg no. BL-LD-201 Rev B, Sheet 2 drg no. BL-LD-202 Rev B, Sheet 3 drg no. BL-LD-203 Rev B, Sheet 4 drg no. BL-LD-204 Rev B, Sheet 5 drg no. BL-LD-205 Rev B) Energy and Sustainability Statement dated Aug 2023 by Hoare Lea Design and Access Statement dated Aug 2023 rev A by PRP Shadow Habitats Regulations Assessment dated Dec 2023 by GE Consulting ref 1519-sHRA-LT-REV1 Lighting Design dated Jan 2024 by Hoare Lea Baseline Lighting Survey dated Aug 2023 by Hoare Lea Environmental Lighting dated Jan 2024 by Hoare Lea Ecological Impact Assessment Lighting dated Jan 2024 by GE Consulting Rev 3 Ecological Addendum Note dated Oct 2023 by GE Consulting Phase I and II Geoenvironmental Report Addendum note dated Aug 2023 Arboricultural Impact Assessment dated Aug 2023 by GE Consulting Landscape, Visual & Green Belt Impact Assessment dated Aug 2023 by Stantec UK Ltd Phase I and II Geoenvironmental Report Environmental Noise Survey dated Aug 2023 by Hoare Lea Rev 02 Transport Assessment Part 1 and 2 dated Aug 2023 by Pater Evan Partnership Heritage Statement dated Aug 2023 by Stantec UK Ltd Specialist Housing Need Report dated Aug 2023 by Stantec UK Ltd Odour Technical Note dated Aug 2023 by Hoare Lea

REASON: For the avoidance of doubt and in the interests of proper planning.

3. The buildings hereby approved shall be used for Use Class C2 (residential institution and care home) and for no other purpose (including any other purpose in Class C2 of the Schedule to the Town and Country Planning (Use Classes) Order 1987 (as amended) (or in any provisions equivalent to that class in any statutory instrument revoking or re-enacting that Order with or without modification).

REASON: The proposed use is acceptable, but the Local Planning Authority would wish to consider any future proposal for a change of use having regard to the circumstances of the case.

- 4. Bat roosts and bat access points shall be incorporated into the development in accordance with:
 - Proposed Bat Tower. Ref: BA9516-2150 dated August 2023 by PRP.
 - Figure 5: Bat Mitigation and Enhancement. Ref: 1519-EcIA-F5 Rev 1 dated December 2023 by GE Consulting.
 - Proposed Elevations Block A. Ref: BA9516-2133 Rev A dated July 2023 by PRP.
 - Page 17 of Ecological Impact Assessment. Ref: 1519-EcIA-LT-REV3 dated January 2024 by GE Consulting.

or as otherwise specified in a relevant European Protected Species Licence superseding this permission. The installation of these bat roosts and access features will be supervised by a professional ecologist and this part of the condition will be discharged when photographic evidence of installed features have been submitted to and approved in writing by the Local Planning Authority. These bat roosts and access points will continue to be available for bats for the lifetime of the development.

REASON: To mitigate for impacts to bats arising from the development.

5. All soft landscaping comprised in the approved details of landscaping shall be carried out in the first planting and seeding season following the first occupation of the buildings or the completion of the development whichever is the sooner; All shrubs, trees and hedge planting shall be maintained free from weeds and shall be protected from damage by vermin and stock. Any trees or plants which, within a period of five years, die, are removed, or become seriously damaged or diseased shall be replaced in the next planting season with others of a similar size and species, unless otherwise agreed in writing by the local planning authority. All hard landscaping shall also be carried out in accordance with the approved details prior to the occupation of any part of the development or in accordance with a programme to be agreed in writing with the Local Planning Authority.

REASON: To ensure a satisfactory landscaped setting for the development and the protection of existing important landscape features.

6. The external artificial lighting shall be installed in strict accordance with the submitted documents. No additional external light fixtures shall be installed unless details of proposed new lighting have been submitted to and approved by the Local Planning Authority in writing. The submitted details must demonstrate how the proposed lighting would impact on bat habitat / ecological interest compared to the pre-existing situation.

REASON: To avoid illumination of habitat used by bats.

- 7. Prior to the commencement of works on site, including demolition, ground works/excavation, site clearance, vegetation clearance and boundary treatment works, a Construction Environmental Management Plan (CEMP) shall be submitted to the local planning authority for approval in writing. The Plan shall provide details of the avoidance, mitigation and protective measures to be implemented before and during the construction phase, including but not necessarily limited to, the following:
 - Identification of ecological protection areas/buffer zones and tree root protection areas and details of physical means of protection, e.g. exclusion fencing.
 - Working method statements for protected/priority species, such as bats, to be implemented during the demolition phase.
 - Working method statements for protected/priority species to be implemented during the construction phase.
 - Work schedules for activities with specific timing requirements in order to avoid/reduce potential harm to ecological receptors; including details of when a licensed ecologist, and/or an ecological clerk of works (ECoW) shall be present on site.

• Key personnel, responsibilities and contact details (including Site Manager and ecologist/ECoW).

Development shall be carried out in strict accordance with the approved CEMP.

REASON: To ensure adequate protection and mitigation for ecological receptors prior to and during construction, and that works are undertaken in line with current best practice and industry standards and are supervised by a suitably licensed and competent professional ecological consultant where applicable.

- 8. Prior to the commencement of works on site, a Landscape and Ecology Management Plan (LEMP) shall be submitted to and approved in writing by the Local Planning Authority. The LEMP will include:
 - Long term objectives and targets in accordance with the Biodiversity Metric 4.0 Calculation Tool Rev 2.
 - Management responsibilities and maintenance schedules for each ecological feature within the development as identified in the Biodiversity Metric 4.0 Calculation Tool Rev 2 and the Landscape Proposals.
 - The mechanism for monitoring success of the management prescriptions with reference to the appropriate Biodiversity Metric target Condition Assessment Sheet(s).
 - Maintenance schedules for features such as bird and bat boxes, hedgehog domes and habitat piles.
 - A procedure for review and necessary adaptive management in order to attain targets.
 - Details of the legal and funding mechanism(s) by which long-term implementation of the plan will be secured.

The LEMP shall be implemented in full and for the lifetime of the development in accordance with the approved details.

REASON: To ensure the long-term management of landscape and ecological features retained and created by the development, for the benefit of visual amenity and biodiversity for the lifetime of the scheme.

9. Prior to the commencement of works on site, an investigation of the history and current condition of the site to determine the likelihood of the existence of contamination arising from previous uses (including asbestos) has been carried out and all of the following steps have been complied with to the satisfaction of the Local Planning Authority:

Step (i) A written report has been submitted to and approved by the Local Planning Authority which shall include details of the previous uses of the site and any adjacent sites for at least the last 100 years and a description of the current condition of the sites with regard to any activities that may have caused contamination. The report shall confirm whether or not it is likely that contamination may be present on the site and the potential impact of any adjacent sites.

Step (ii) If the above report indicates that contamination may be present on, under or potentially affecting the proposed development site from adjacent land, or if evidence of contamination is found, a more detailed site investigation and risk assessment should be carried out in accordance with DEFRA and Environment Agency's "LCRM" and other authoritative guidance and a report detailing the site investigation and risk assessment shall be submitted to and approved in writing by the Local Planning Authority.

Step (iii) If the report submitted pursuant to step (i) or (ii) indicates that remedial works are required, full details must be submitted to the Local Planning Authority and approved in writing and thereafter implemented prior to the commencement of the development or in accordance with a timetable that has been agreed in writing by the Local Planning Authority as part of the approved remediation scheme. On completion of any required remedial works the applicant shall provide written confirmation to the Local Planning Authority that the works have been completed in accordance with the agreed remediation strategy.

REASON: In order that the development is undertaken in an acceptable manner and to ensure that risks from land contamination to the future users of the land and neighbouring land are minimised, and to ensure that the development can be carried out safely without unacceptable risks to workers, neighbours and other offsite receptors.

- 10. No development shall commence on site until a Construction Management Plan (CMP) has been submitted to and approved in writing by the Local Planning Authority. The plan shall include details of the measures that will be taken to reduce and manage the emission of noise, vibration and dust during the demolition and/or construction phase of the development. It shall include details of the following:
 - The movement of construction vehicles
 - The cutting or other processing of building materials on site
 - Wheel washing and vehicle wash down facilities
 - The transportation and storage of waste and building materials
 - The recycling of waste materials
 - The loading and unloading of equipment and materials
 - The location and use of generators and temporary site accommodation
 - Where piling is required, this must be Continuous flight auger piling wherever practicable to minimise impacts
 - Hours of construction

The construction/demolition phase of the development will be carried out fully in accordance with the construction management plan at all times.

REASON: In order that the development is undertaken in an acceptable manner and to minimise detrimental effects to the neighbouring amenities, the amenities of the area in general, detriment to the natural environment through the risks of pollution and dangers to highway safety, during the construction phase.

11. No works shall extend above slab level for the new buildings hereby approved until details and samples of the materials to be used for the external walls and roofs have been submitted to and approved in writing by the Local Planning Authority. Development shall be carried out in accordance with the approved details.

REASON: In the interests of visual amenity and the character and appearance of the area.

12. Prior to any occupation of the new buildings hereby approved, full details of the mitigation measures to reduce light spillage (including, but not exclusively limited to, use of reduced light spill glass / black out blinds and curtains) to floors 4 and 5 of buildings Block A and Block B, shall be submitted to and approved in writing by the Local Planning Authority, The approved measures shall therefore be maintained at all times thereafter in accordance with the approved details.

REASON: In the interests of the amenities of the area and to minimise unnecessary light spillage above and outside the development site and to minimise the impact of the development on existing biodiversity and nature habitats.

13. No part of the development hereby permitted shall be first brought into use until the access or turning areas & parking spaces have been completed in accordance with the details shown on the approved plans. The areas shall always be maintained for those purposes thereafter.

REASON: In the interests of highway safety.

14. No part of the development hereby permitted shall be first brought into use until details of the proposed highway works at the access, including the proposed informal pedestrian crossing on the B3108 and details of the proposed bus shelter, along with a timetable for its delivery have been submitted to and approved in writing by the Local Planning Authority. Thereafter, the above works shall be delivered in accordance with the approved details.

REASON: In the interests of highway safety.

15. The development hereby approved shall not be brought into use until a scheme for the discharge of surface water from the site, incorporating sustainable drainage details together with permeability test results to BRE365, and an updated drainage strategy that details the implementation, maintenance and management of the sustainable drainage scheme, including infiltration details of the site, has been submitted to and approved in writing by the Local Planning Authority. The development shall not be first occupied until surface water drainage has been constructed in accordance with the approved scheme.

REASON: In order that the development is undertaken in an acceptable manner, to ensure that the development can be adequately drained.

16. In the event that any contamination on the site is encountered at any time when carrying out the approved development, the Local Planning Authority must be advised of the steps that will be taken by an appropriate contractor; to deal with contamination and provide a written remedial statement to be followed be a written verification report that confirms what works that have been undertaken to render the development suitable for use.

REASON: To ensure that risks from land contamination to the future users of the land and neighbouring land are minimised, together with those to controlled waters, property and ecological systems, and to ensure that the development can be carried out safely without unacceptable risks to workers, neighbours and other offsite receptors.

17. The hereby approved C2 development shall be constructed to meet, as a minimum, the higher Building Regulations standard Part G for water consumption limited to 110 litres per person per day using the fittings approach as per the commitment in the Energy and Sustainability Statement dated August 2023 by Hoare Lea.

REASON: The site is in an area of serious water stress requiring water efficiency opportunities to be maximised, to mitigate the impacts of climate change, in the interests of sustainability and to use natural resources prudently in accordance with the National Planning Policy Framework.

INFORMATIVES:

The applicant is advised that the development hereby approved may represent chargeable development under the Community Infrastructure Levy Regulations 2010 (as amended) and Wiltshire Council's CIL Charging Schedule. If the development is determined to be liable for CIL, a Liability Notice will be issued notifying you of the amount of CIL payment due. If an Additional Information Form has not already been submitted, please submit it now so that we can determine the CIL liability. In addition, you may be able to claim exemption or relief, in which case, please submit the relevant form so that we can determine the CIL liability must be submitted to Wiltshire Council prior to commencement of development. Should development commence prior to the CIL Liability Notice being issued by the local planning authority, any CIL exemption or relief will not apply and full payment will be required in full and with immediate effect. Should you require further information or to download the CIL forms please refer to the Council's Website:

www.wiltshire.gov.uk/planninganddevelopment/planningpolicy/communityinfrastructurel evy

The developer/applicant will be required to enter into a S278 Highways Agreement with the Local Highway Authority, to include funding of the new cantilever bus shelter, before the commencement of any of the identified highway works.

Roosting bats have been confirmed in Alexander Heights and Alexander Hall. Under the Conservation of Habitats and Species Regulations 2017 (as amended), it is an offence to harm or disturb bats or damage or destroy their roosts. Planning permission for development does not provide a defence against prosecution under this legislation. The applicant is advised that a European Protected Species Licence will be required before any work is undertaken to implement this planning permission. Future conversion of the roof space to living accommodation or replacing the roof could also breach this legislation and specialist advice should be obtained from a professional bat ecologist before proceeding with work of this nature.

The applicant should note that under the terms of the Wildlife and Countryside Act 1981 (as amended) and the Habitats Regulations 2017 (as amended) it is an offence to disturb or harm any protected species including for example, breeding birds and reptiles. The protection offered to some species such as bats, extends beyond the individual animals to the places they use for shelter or resting. Please note that this consent does not override the statutory protection afforded to any such species. In the event that your proposals could potentially affect a protected species you should seek the advice of a suitably qualified and experienced ecologist and consider the need for a licence from Natural England prior to commencing works. Please see Natural England's website for further information on protected species.

Please be advised that nothing in this permission shall authorise the diversion, obstruction, or stopping up of any right of way that crosses the site.

Appendix A: Agreed Viability Position

Avonpark Village, Winsley Hill, Winsley, BA2 7FF.

Agreed Viability Position

I have been asked to summarise the position that we have reached with regard to viability in connection with the above scheme and to comment on why the applicant is considering it given the clear viability constraints. I would do this as follows:

Newsteer submitted a viability assessment dated 30 August 2023 which showed that the scheme could not viably deliver a development profit and a benchmark land value, based upon the existing use of the site. This was before any contribution towards affordable housing. We therefore concluded that the scheme could only deliver the required CIL payment of circa £493,000 and could not deliver any contribution towards affordable housing.

BPS were instructed by the Council to review our assessment. BPS reported back to the Council on 7th March 2024. While BPS didn't agree on all of our inputs to the appraisal submitted many of their own inputs did not differ significantly from our own. The main inputs are as follows:

- Private Sales Values were agreed
- The approach to the valuation of Event Fees was not agreed but their resultant figure did not make a material difference to the outcome
- Build Costs were not agree but they were within 4% of our figure and the difference did not make a material difference to the outcome
- Contingency was agreed
- Start Up Costs were agreed
- Professional Fees were agreed
- BPS adopted a lower profit percentage of 17.5%

Overall, while the amendments to our appraisal made by BPS improved it, the amendments were not sufficient to make a material difference to the outcome. BPS therefore also concluded that, with what they considered a fair Benchmark land value, the scheme did not break even before allowing for any affordable housing contribution. As such the scheme could not deliver any contribution towards affordable housing.

Some further information was requested within the BPS report in connection with a relatively minor part of the cost plan – this has now been provided to BPS however the sums involved were not sufficient to make a difference to the conclusions reached in their initial report.

It is therefore agreed that the scheme cannot deliver a contribution towards affordable housing.

With regard to the question of delivery Mr. Flintoft who was at the time Planning and Design Director at RVG (the applicant) commented as follows:

Newsteer Real Estate is a limited company registered in England and Wales (Company Number: 11759239) with a registered office at 12a Fleet Business Park, Fleet, GU52 8BF United Kingdom. "...In order to assist the council I would point out that RVG is an operator of retirement communities created in 2017 when it purchased a business which owned Avonpark amongst a number of others. In doing so it took on an existing set of circumstances and an obligation to Avonpark's residents, many of whom are leaseholders. It made a commitment to them. The redundant care home floor space leaves a physical hole at Avonpark and necessitates changes to how amenities and services are provided, both physically and financially. The proposals as represented in the planning application are the most commercially viable RVG has been able to arrive at following an extensive iterative process. In short, RVG does not have the luxury of doing nothing and the proposals are the best solution, so RVG proposes to bring them forward irrespective of the fact that they are commercially unviable in the terms of a planning FVA...".

We would also note that these types of schemes are long term businesses for the operator which will seek to come to a more positive financial position in the years to come than that reached at the development stage. Clearly the improvements to the scheme now being proposed will have significant social benefits to the current residents and new ones to come. They will also make the business more viable moving forwards. As Mr Flintoft says RVG really did not have an option here, something needed to be done and the improvements are the best solution to the issues faced albeit they do not provide a positive development profit.

I trust that this will assist the panning committee in understanding the background to viability at this scheme.