Road Casualties in Wiltshire and Swindon

The nineteenth joint report ~ 2017

(Based on 2016 data)

Wiltshire Council & Swindon Borough Council work closely with their road safety partners to reduce road casualties and to promote, educate and improve road safety.

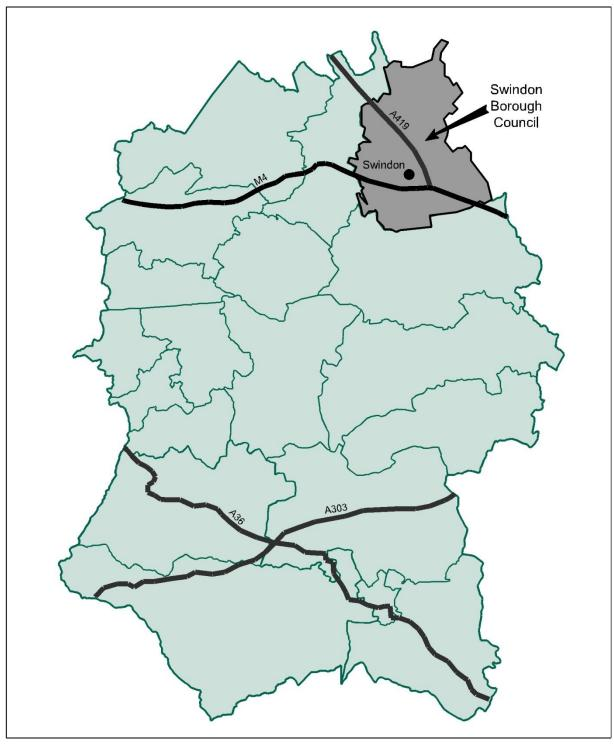
Road Casualties in Wiltshire and Swindon the Nineteenth Joint Report.

Contents

	Page
1. Summary	5
2. 2016 Collision and casualty data	6
3. Casualty reduction target and performance	8
Appendix A Road Safety Strategy	15 -20
Further information	21

The nineteenth joint report includes local and national data from 2016

Plan showing Wiltshire Council and Swindon Borough Council and Trunk roads.



Map and data from 2009

Wiltshire Council

Swindon Borough Council

Trunk roads/motorway (responsibility of Highways England)

Key

Summary

This is the nineteenth report highlighting the progress of Wiltshire and Swindon Road Safety Partners towards reaching the 2020 casualty reduction target adopted by the Wiltshire & Swindon Road Safety Partnership.

The partnership currently comprises representatives of Wiltshire Council, Wiltshire police, Swindon Borough Council, Highways England, the Health Authority and Wiltshire Fire and Rescue Service, who are all working together to achieve a locally adopted projected casualty reduction target of:

• A 40% reduction in the number of people killed and seriously injured in road collisions based on 2005 – 2009 average.

Across the partnership area there were 1592 recorded road traffic collisions in 2016 which resulted in 2145 casualties, 24 of which were fatalities. The overall cost of these casualties to the community is estimated to be £134 million.

The partnership area includes all roads under the control of Wiltshire Council and Swindon Borough Council, together with the M4 and the Trunk roads that are the responsibility of Highways England.

The reductions that can be seen have been achieved by the partners undertaking activities to help prevent and reduce casualties set out in the road safety strategy shown in 'Appendix A' and work in these areas continues.

2016 Collision and Casualty data

The collision and casualty data for each of the highway authorities for 2016 are set out in table 2.1

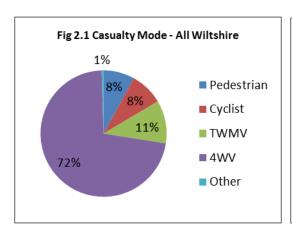
Table 2.1 Wiltshire collisions and casualties for 2016 by Highway Authority.

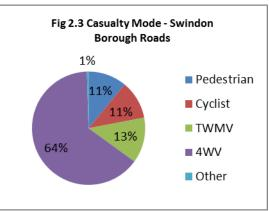
Highway	Collisions				Casualties			
Responsibility	Fatal	Serious	Slight	Total	Fatal	Serious	Slight	Total
Wiltshire Council Roads	13	160	765	938	13	179	1069	1261 59%
Swindon Borough Council Roads	1	69	371	441	1	72	488	561 26%
Highways England (M4 and Trunk)	9	34	170	213	10	43	270	323 15%
All Roads in Wiltshire and Swindon	23	263	1306	1592	24	294	1827	2145

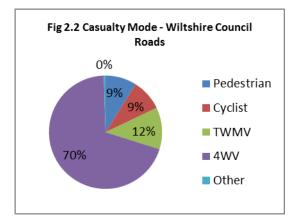
Note: the % figures are related to the overall casualty total of 2145

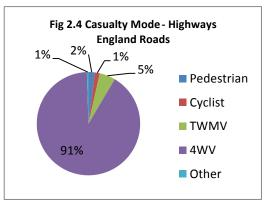
The higher proportion of collisions and casualties on local authority roads reflects the fact that they have responsibility for the majority of the highway network.

Figures 2.1 to 2.4 illustrate the road user casualty types for the three highway authorities and All Wiltshire.









TWMV=Two Wheeled Motor vehicles 4WV=Motor Vehicles with four or more wheels

The trend in road casualties for each highway authority for the last twelve years is shown in fig 2.5 below.

2000 1800 Wiltshire 1600 Council Road 1400 1200 Swindon 1000 Borough Council roads 800 600 Highways England 400 Roads M4 and Trunk 200 0 2005 2006 2007 2008 2009 2010 2011 2012 2013 2014 2015 2016

Fig 2.5 All casualties by highway authorities 2004 – 2016

The department for transport calculates the financial cost to communities of road traffic casualties. Table 2.2 below shows these costs for each highway authority.

Table 2.2 Costs of the road traffic collision casualties in Wiltshire 2016

Severity of	Cost per	Cost of casualties (£)			
injury	casualty (£)	Wiltshire	Swindon	Highways	All County
		Council	Borough	England M4	
			Council	and Trunk	
Fatal	1,841,315	23,937,095	1,841,315	18,413,150	44,,191,560
Serious	206,912	37,037,248	14,897,664	8,897,216	60,832,128
Slight	15,951	17,051,619	7,784,088	4,306,770	29,142,477
Total cost of					
all casualties					134,166,165
in Wiltshire					

The base costs per casualty are as quoted in 'Road Casualties in Great Britain' 2016

Casualty reduction target and performance

Table 3.1 below shows the progress at the end of 2016 towards the casualty reduction target set by the road safety partnership, this target has been adopted from the central casualty forecast as detailed in the Department for Transport document 'Strategic framework for Road safety'.

Reduction Target - A 40% reduction in killed and seriously injured casualties by 2020

Table 3.1 Wiltshire killed and seriously injured casualties in 2016 by highway authority

Highway authority	All killed and seriously injured casualties				
	2005-2009 Average	2016	% Change	2020 Target (40% reduction)	
Wiltshire Council	234	192	- 18	140	
Swindon Borough Council	67	73	+ 9	40	
Highways England	62	53	- 14	38	
All roads in Wiltshire and Swindon	363	318	- 12	218	
Great Britain*	30	25.9	- 14	18	

^{*}GB casualties in thousands

The 'Audit Commission' compares the performance of similar authorities for monitoring purposes. Table 3.2 below shows the reduction Wiltshire achieved for killed and seriously injured casualties against similar authorities. It also shows the regional and national reductions.

Table 3.2 2016 Killed and seriously injured casualties in comparator areas, south west region and Great Britain, compared with 2005-2009 average.

Highway authority	Killed and seriously injured casualties		
	2005-2009	2016	% Change
	Average		-
Somerset	310	183	- 41
Buckinghamshire	281	229	- 18
Gloucestershire	258	279	+ 8
Oxfordshire	355	357	+1
All roads in Wiltshire and Swindon	363	318	- 12
South west region	2323	2226	- 4
Great Britain	30,041	25,893	- 14

The trends in killed and seriously injured casualties by highways authorities since 2005 illustrated in figures 3.1 to 3.4.

Fig 3.1 Killed and seriously injured casualties on all Wiltshire and Swindon roads

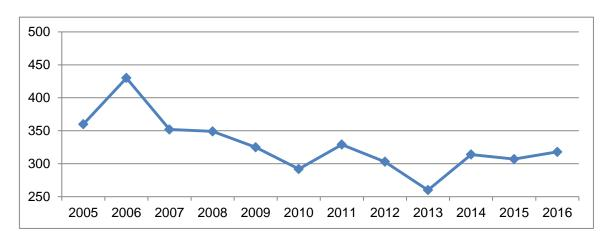


Fig 3.2 Killed and seriously injured casualties on Wiltshire Council roads

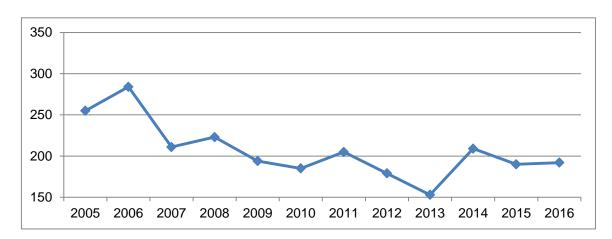


Fig 3.3 Killed and seriously injured casualties on Swindon Borough roads

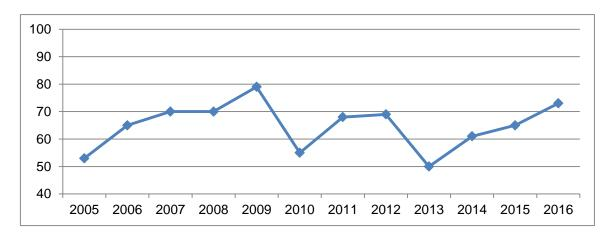
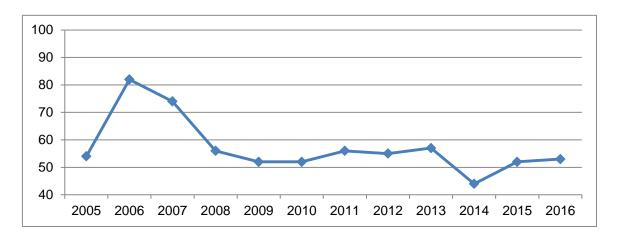


Fig 3.4 Killed and seriously injured casualties on Highways England roads



Killed and seriously injured child casualties

Table 3.3 Child (0-15 years) casualties killed and seriously injured in 2016 by highway authority.

Highway authority	Child killed and seriously injured casualties			
	2005-2009 Average	2016	% Change	
Wiltshire Council	20	8	- 60	
Swindon Borough Council	6	6	0	
Highways England	3	3	0	
All roads in Wiltshire and Swindon	29	17	- 41	
Great Britain	3067	2102	- 31	

The trends in child casualties by highways authorities are shown in figures 3.5 to 3.7. The casualty numbers for Highways England Roads (motorway and trunk) are very low and it is felt that the inclusion of a chart would be of little value.

Fig 3.5 Child casualties killed and seriously injured on all Wiltshire and Swindon roads

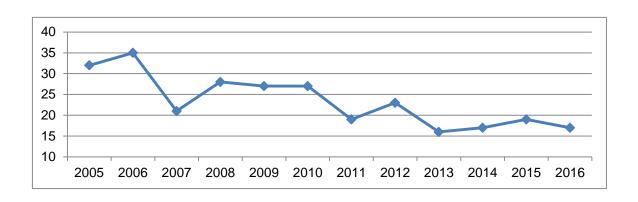


Fig 3.6 Child casualties killed and seriously injured on Wiltshire Council roads

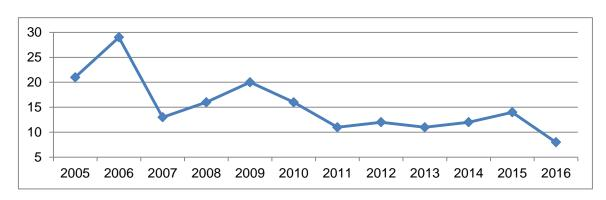
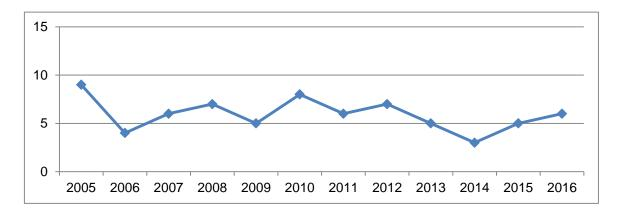


Fig 3.7 Child casualties killed and seriously injured on Swindon Borough roads



Slightly injured casualties

Table 3.4 Slightly injured casualties in 2016 by highway authority

Highway authority	Slightly injured casualties			
	2005-2009 Average	2016	% Change	
Wiltshire Council	1,194	1069	- 10	
Swindon Borough Council	525	488	- 7	
Highways England	326	270	- 17	
All roads in Wiltshire and Swindon	2,045	1827	- 11	
South west region	18,923	12,507	- 34	
Great Britain	216,009	155,491	- 28	

The trends in slightly injured casualties by highways authorities are shown in figures 3.8 to 3.11.

Fig 3.8 All slightly injured casualties on all Wiltshire and Swindon roads

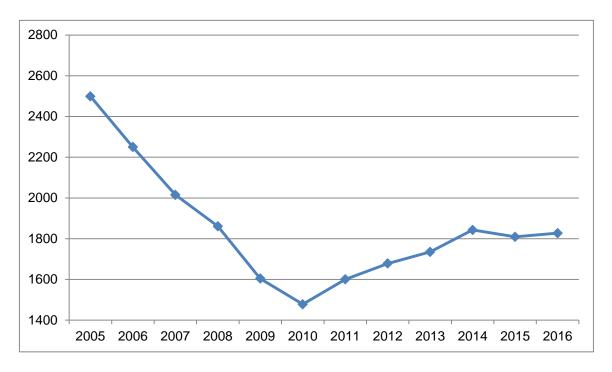


Fig 3.9 Slightly injured casualties on Wiltshire Council roads

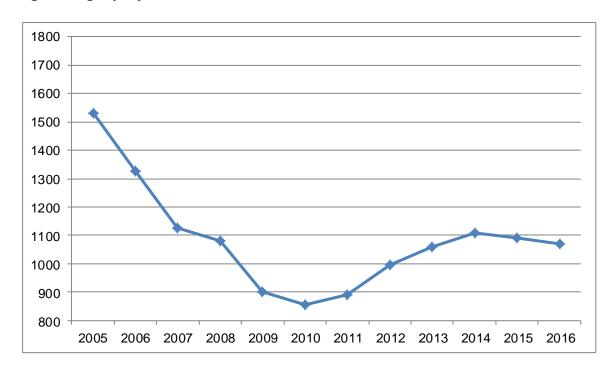


Fig 3.10 Slightly injured casualties on Swindon Borough roads

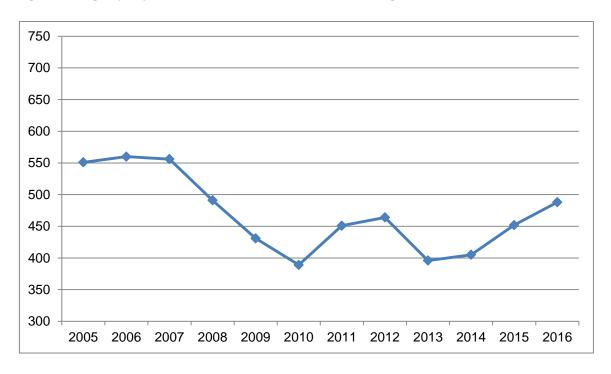
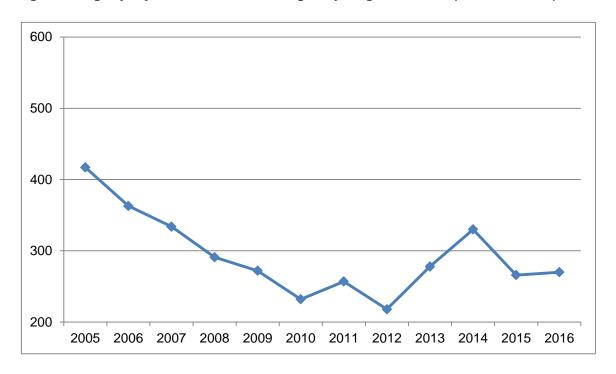


Fig 3.11 Slightly injured casualties on Highway England roads (M4 and Trunk)



Appendix A

Table A1 – Road Safety Education, Training and Publicity

User group	Agency	By whom	Notes / Action
Pre-school education	WC, SBC, Police	RSO, PCSO	In car safety advice given to hospital, antenatal clinics, nurseries, pre-school, children's centres and county registrars and current DfT information leaflet issued. Relating to child car seat and seat belt law.
	SBC	RSO	Public child car seat fitting check events
			National and local road safety publicity
Infant, Junior and Primary school	WC, SBC	RSO	Pedestrian training programme for key stage 1 and 2
			Wiltshire programme "Walk Safe" for schools Swindon programme "WALKsmart " for schools
			Wiltshire year 6 programme "Are You Street Wise?"
			"Junior Good Citizen" open to Year 6 children
			Training for school crossing patrollers
			'Scooter Skills' Training' Road safety and skills training on scooters to encourage school journeys to school other than by car.
	WC, SBC	STA, RSO	Assessment of walking route to school
			Assessment of "Walking Bus" routes
			Training the volunteers for "Walking Buses"
			General road safety advice
			Assessment of parking and safety issues at schools
			School transport issues including seat belt advice and child in-car safety
			National and local road safety publicity
	RSO, DCE	RSO	Curriculum support and resources made available for key stage 1 – 4
	WC	RSO, Health	School travel planning
		Promotion, PCSO	Safer routes to school
			Taking action on school journeys
			"Walk Safe" "WALKsmart" and Bikeability cycle training linked to Wiltshire Healthy Schools.
	WC, SBC	NSI	Cycle Training Bikeability training level 1 and 2

Table A1 – Road Safety Education, Training and Publicity

User group	Agency	By whom	Notes / Action
Secondary Schools	WC, SBC	RSO	Secondary education programme for road safety
			Pre-driving training
	WC, SBC, Police, D&WFS,	D&WFS Police, RSO,	'Safe Drive Stay Alive' Programme delivered by joint emergency services to school (16-18 age group)
	WC, SBC	RSO, NSI	Bikeability Training levels 2 and 3
		RSO,	
1	WC, SBC	RSO,DCE	
	,		General road safety advice
		RSO	Curriculum support and resources
		RSO	Assessment of safe routes to school
		STPA (WC)	Assessment of traffic, parking and safety issues at schools
		STPA, (WC)	School transport issues and training for bus users
		RSO	School travel plan, advice and road safety publicity
		STPA, (WC)	Safer routes to school
		RSO, LPO	Taking action on school journeys
		RSO, ADI	Under 17 car club – national club, supported by local road policing officers. Demonstration drivers on and off road, assessment of driving skill
	WC, SBC, Police	BikeSafe Co-ordinator Police ???	Swindon Young Drivers – local group of Driving Instructors offering practical experience (off-road) and road safety education for 11-16 year-olds (Supported by SBC)
			Scooter rider road safety
	SBC	Local provider	Wheels Workshop – practical workshop and riding activities targeting 'at risk' young people. (Supported by SBC)
Colleges, Further	WC, SBC,	RSO, D&WFS,	'Safe Drive Stay Alive'
education	Police, SWAS	Police, SWAS	Wiltshire partnership for the post 16 transport
			Drink and Drug driving campaigns
			Seat belt campaigns
			Mobile phone and driving campaigns
	SBC	RSO	General road safety education at Fresher's events and other events throughout academic year.

Table A1 – Road Safety Education, Training and Publicity

User group	Agency	By whom	Notes / Action
Older road users	WC, SBC	RSO, ADI	Safe Driving with Age (SAGE) driving assessments and advice to help older drivers drive safely on the road. Advice on driving and highway code.
			National and local road safety publicity
Other road users;			
Scooter riders and motorcyclist	WC, SBC	RSO, PTW training organisation	Scooter rider Campaign
Motorcyclists	WC, Police, SBC	RSO, Police motorcyclists	BikeSafe – the 'Love to Ride Ride to Live' scheme supports the best practice initiative, targeting adults, new to or returning to high powered motorcycles and encourages further training.
Drivers	WC, Police, SBC	RSO, Police, CJU, ADI	National Driver Alertness Course, drivers receive theory and practical training, in accordance with a national syllabus, to address driving concerns and bring about behavioural change as an alternative to prosecution for careless driving (around 400 drivers per year attend courses) referrals from both Wiltshire and Swindon.
	WC, SBC	RSO, ADI	'Pass Plus' to give newly qualified drivers better driving skills.
	14/0	RSO, ADI	Minibus/MPV driving training and assessment
	WC WC	RSO, ADI	Taxi driver assessments
Young learner Drivers	Police, D&WFS,WC, SBC	ADIs	'The Honest Truth' Young Driver Intervention addressing issues which face young drivers and encouraging behaviour change.
Adult cyclists	WC	NSI	Adult cyclist – training level 3 (National Standards)
			Cyclist training level 1 to 3 for health reason
Road safety advice	WC, SBC	RSO	Advice given to uniformed organisations
Community Speed Watch & Speed Indicator Devices	WC, Police, SBC	RSO, Community Volunteers, Area Boards	Speed Management Strategy - Community Speed Watch and Speed Indicator Devices.

Table A1 – Road Safety Education, Training and Publicity

User group	Agency	By whom	Notes / Action
Publicity	WC, SBC	RSO, Police, D&WFS, HE	National and local road safety campaigns in support of the DfT road safety calendar and other national and local campaigns. A partnership/multi agency calendar is being agreed to promote campaigns locally.
			Exhibitions and events throughout Wiltshire to promote road safety. Wiltshire Council road safety guide and other publicity materials and resources
			Motorway service areas exhibitions: eyesight screening, reaction tester.
			Presentation to various groups including military, further education colleges, public events. Use made of police crash car, crash bike and road safety trailer
National Standard Instructor training	WC	DfT Accredited Instructor	Proving accredited training courses to train National standard/Bikeability cyclist instructors.
		Training Organisation (ITO)	Training provided in Wiltshire and nationally.

Key to abbreviations

WC Wiltshire Council

SBC Swindon Borough Council

RSO Road Safety Officer

ADI Approved Driving Instructor

LPO Local Police Officer

D&WFS Dorset and Wiltshire Fire Service

DCE Department for Children and Education

DfT Department for Transport

CJU Criminal Justice Unit

SWAS South Western Ambulance Service

HE Highways England

PCSO Police Community Support Officer

PTW Powered Two Wheelers

STA School Travel Advisor

NSI National Standards Instructor (cycle training)

Table A2 - Enforcement

Area of Action	Agency	By Whom	Comments
Drink drive all age groups 16 +	Police	All uniformed patrol officers	Enforcement of Drink drive legislation
Speed check all age groups 16 +	Police	Road Policing Officers	Targeted speed enforcement in accordance with Partnership Speed Management Strategy
Vehicle checks - LGV/PVC operators and driver - car and light commercial vehicles and drivers	Police, DVSA, Customs and Excise, WC, SBC, Health and safety executive DfT and other	Roads Policing Officers support by other Police officers. Also enforcement officers from other agencies.	Both locally and in support of national operations e.g. 'Operation Mermaid'
Seat belt check all age groups	Police	All uniformed officers	Enforcement of seat belt legislation to compliment publicity campaigns.
Pedal cycle safety, cyclists – all ages	Police	All uniformed officers	Enforcement and educate as appropriate
Vehicle defect rectification scheme all drivers/riders	Police	All uniformed officers	Prosecution follows if scheme is not complied with.
Drug driving all age group 16 +	Police	Trained and authorised Police officers	Enforcement of drug driving legislation using drug recognition and field impairment testing techniques in accordance with DfT code of practice.
Other area of legislation – all age groups	Police	Roads Policing officers	Road safety partnership strategic assessment, national DfT road safety calendar, ACPO or European enforcement calendar e.g. eyesight testing of drivers, construction and use, lighting offences etc.

Key to Abbreviations

WC Wiltshire Council

SBC Swindon Borough Council

DVSA Driver & Vehicle Standards Agency

LGV Large Goods Vehicles

DfT Department for Transport

ACPO Association of Chief Police Officers

PCV Passenger Carrying Vehicle

Table A3 – Highways engineering and maintenance

Area of Action	Agency	By Whom	Comments
Safety audits, highway improvements, major maintenance scheme, major development proposals	WC, SBC, Police, Atkins	Traffic, highway engineers, accident investigation engineers, qualified police officers	Schemes checked at various stages from design to implementation.
Improvement schemes, injury accident sites	WC, SBC, Police, Atkins	Traffic, highway engineers, qualified police officers	Monitoring of injury accident records used to identify sites/ routes for remedial treatment and bids to government for funding. Engineering measures are targeted at the sites with the worst accident problems
Traffic management injury accident sites	WC, SBC, Police, Atkins	Traffic, highway engineers, qualified police officers	As above in accordance with the highway authority policy
Highway maintenance programmes, injury accident sites, low skid resistance sites	WC, SBC, Atkins	Highway engineers	Routine and major maintenance programmes use accident data and SCRIM testing to identify sites for treatment, resurfacing etc.
Precautionary salting ice and snow	WC, SBC, Atkins	Highway engineers	During the winter month's coordinated precautionary salting system in operation. Approximately 25% of the total length of the county highways network is treated
Monitoring Speed	WC, Police, SBC	Suitably qualified persons	Monitor complaints and collision sites for excess speed to produce analysis and intelligence to target speed problems in accordance with the partnership speed management strategy.

Key of abbreviations

WC Wiltshire Council

SBC Swindon Borough Council

SCRIM Sideway-Force Coefficient Routine Investigation Machines

Further information

Further information on government policies, strategies and targets can be found at:

DfT Strategic Framework for Road Safety https://www.gov.uk/government/publications/strategic-framework-for-road-safety

Information about Wiltshire Council service can be made available on request in other languages including BSL and formats such as large print and audio.

Please contact the council by telephone $0300 \ 456 \ 0100$, by text phone

01225 712500, or email customerservice@wiltshire.gov.uk