

Wiltshire Housing Site Allocations Plan

Pre-submission draft plan

Community Area Topic Paper – Calne

June 2017



Wiltshire Council

Information about Wiltshire Council services can be made available on request in other languages including BSL and formats such as $large\ print$ and audio. Please contact the council on $0300\ 456\ 0100$, by textphone on 01225 712500 or by email on customerservices@wiltshire.gov.uk.

如果有需要我們可以使用其他形式(例如:大字體版本或者錄音帶)或其他語言版本向您提供有關威爾特郡政務會各項服務的資訊,敬請與政務會聯繫,電話:0300 456 0100,文本電話:(01225) 712500,或者發電子郵件至:customerservices@wiltshire.gov.uk

يمكن، عند الطلب، الحصول على معلومات حول خدمات مجلس بلدية وبلتشير وذلك بأشكال (معلومات بخط عريض أو سماعية) ولغات مختلفة. الرجاء الاتصال بمجلس البلدية على الرقم ٣٠٠١٤٥٦٠١٠٠ أو من خلال الاتصال النصبي (تيكست فون) على الرقم ٥١٢٢٥ (١٢٢٥) أو بالبريد الالكتروني على العنوان التالي: customerservices@wiltshire.gov.uk

ولٹھا ٹرکونسل (Wiltshire Council) کی سروسز کے بارے معلومات دوسری طرزوں میں فراہم کی جاسکتی ہیں (جیسے کہ بزی چھپائی یا آؤیو ہے) اور درخواست کرنے پروسری زیانوں میں فراہم کی جاسکتی ہیں۔ براہ کرم کونسل سے 0300 456 0100 پر دابط کریں ، ٹیکسٹ فون سے 712500 (01225) پر دابط کریں یا customerservices@wiltshire.gov.uk برای میں سیجین ۔

Na życzenie udostępniamy informacje na temat usług oferowanych przez władze samorządowe hrabstwa Wiltshire (Wiltshire Council) w innych formatach (takich jak dużym drukiem lub w wersji audio) i w innych językach. Prosimy skontaktować się z władzami samorządowymi pod numerem telefonu 0300 456 0100 lub telefonu tekstowego (01225) 712500 bądź za pośrednictwem poczty elektronicznej na adres: customerservices@wiltshire.gov.uk

	Main sections	
1	Introduction	3
2	Calne Community area	5
3	Settlement boundary review	8
4	Overview of the site selection process	9
5	Outcome of the site selection process for Calne	11
6	Outcome of the Calne Community Area Remainder site selection process	12
7	Conclusions	13
	Appendices	
A	Proposals for revised settlement boundaries	14

1. Introduction

Introduction

1.1 Wiltshire Council is preparing a Wiltshire Housing Site Allocations Plan ('the Plan'), which is comprised of a settlement boundary review and housing site allocations. The Plan is supported by a number of documents including Community Area Topic Papers that form the evidence for the Plan. This paper summarises the outcomes of the settlement boundary review and site selection process in relation to the Calne Community Area.

Settlement boundary review

- 1.2 The Council did not review the extent of the boundaries to inform the Wiltshire Core Strategy ('WCS') and relied upon the former district local plans. They would instead be reviewed as a part of preparing the Plan⁽¹⁾.
- 1.3 Consequently, the Council has undertaken a comprehensive review of the boundaries to ensure they are up-to-date and adequately reflect changes which have happened since they were first established. The Plan amends settlement boundaries where necessary. It is also the prerogative of local communities to review them through the preparation of neighbourhood plans.

Housing site allocations

1.4 The WCS refers to the role of this Plan, in combination with the Chippenham Site Allocations Plan, to help ensure a sufficient choice and supply of suitable sites throughout the plan period in accordance with national policy and to compliment neighbourhood planning.

Topic paper structure

- 1.5 Table 1.1 shows the layout of the Calne Community Area Topic Paper ('CATP'). The sections and appendices will differ between community areas depending upon how far they progress through the site selection process.
- 1.6 The following topic papers explain the methodologies used for the settlement boundary review and the site selection process and should be read alongside this CATP.
 - Topic Paper 1: Settlement Boundary Review Methodology
 - Topic Paper 2: Site Selection Process Methodology

Table 1.1 Layout of the Calne Community Area Topic Paper

#	Section		Appendices
2	Community area	Planning policy context for the Calne community area, including an overview of the WCS and, where applicable, any neighbourhood plans that have been made or that are in progress within the community area.	

¹ This Plan does not review the settlement boundary for Chippenham. This has been reviewed by the Chippenham Site Allocations Plan.

3	Settlement boundary review	Identifies those settlements where settlement boundaries have been reviewed by the Plan and those where they are considered to have been reviewed by a sufficiently advanced neighbourhood plan.	Appendix A contains maps of each settlement showing the revised settlement boundary proposals with tables explaining the changes.
4	Overview of the site selection process	Briefly outlines the stages of the site selection process, which is covered in more detail by <i>Topic Paper 2: Site Selection Process Methodology.</i>	
5	Outcome of the site selection process for Calne	Summary of the site selection process for Calne (Stage 1). It outlines the methodology and identifies whether housing site allocations for the town should be included in the Plan.	
6	Outcome of the Calne Community Area Remainder site selection process	Where required a summary of the Calne Community Area Remainder site selection process (Stage 1). It outlines the methodology and identifies whether housing site allocations for the community area remainder should be included in the Plan.	
7	Conclusions	Summary of the process, listing any sites that have been identified as proposed allocations in the Plan and settlements where the boundaries have been reviewed.	

2. Calne Community area

Context

- 2.1 The WCS provides the context for the Plan in relation to the Calne Community Area. Core Policies 1 (Settlement Strategy) and 8 (Calne Area Strategy) set out:
 - the settlement hierarchy for sustainable development in the Calne Community Area, and
 - associated indicative housing requirements.
- Core Policy 8 requires approximately 1,605 new homes to be provided in the Calne Community Area, of which about 1,440 homes should occur at the Market Town of Calne and approximately 165 in the rest of the Community Area over the Plan period 2006 to 2026. This reflects the settlement strategy set out in Core Policy 1 and the role and function of settlements in the Calne Area Strategy. It indicates how much growth should be provided here to ensure the delivery of the overall housing requirement for the Housing Market Area ('HMA').

Settlement strategy

2.3 The settlements listed in *Table 2.1* below fall within the Calne Community Area.

Table 2.1 Settlement Strategy in the Calne Community Area

Market Town	Calne
Large Villages	Derry Hill/ Studley
Small Villages	Bremhill, Cherhill, Compton Bassett, Heddington and Hilmarton

Issues and considerations

- 2.4 Core Policy 8 and the supporting text (paragraph 5.41) of the WCS identify specific issues to be addressed in planning for the Calne Community Area, including:
 - non-strategic growth should be brought forward in accordance with Core Policy 2 and phased throughout the plan period to deliver homes in a balanced manner that will enable infrastructure and traffic congestion issues to be addressed; and measures to improve air quality in Calne must be considered
 - development will investigate solutions to traffic impact reduction on Calne and contributions should deliver infrastructure necessary in the town
 - a transport assessment is required for all major applications and should include identifying solutions to traffic impacts from waste facilities on the edge of Calne
 - it is important that future development is sensitive to the setting of the Avebury section of the Stonehenge and Avebury World Heritage Site.
 - all development within the Community Area will need to conserve the designated landscape of the North Wessex Downs AONB and its setting, and where possible enhance its locally distinctive characteristics.

- 2.5 The Wiltshire Infrastructure Delivery Plan ('the IDP')⁽²⁾ identifies specific essential infrastructure requirements that will need to be addressed in planning for the community area, including.
 - extension of the existing primary school in the town to provide additional places
 - provision of additional nursery school places
 - support development of local primary care health facilities, which are expected to exceed capacity by the end of the Plan period
 - improvements to (including the relocation/ redevelopment) of Calne Fire Station
- However, neither the WCS or the IDP identify insurmountable issues to the extent that they would restrict the delivery of the level of housing proposed over the Plan period.

Housing requirements

The housing requirements for the Calne Community Area are set out in *Table 2.2* below. The table shows the overall housing requirement for the community area over the Plan period 2006-2026. In addition, it shows the number of dwellings that have already been delivered and those that are planned. This leaves an 'indicative residual requirement' of homes yet to be delivered during the remainder of the Plan period.

Table 2.2 Housing requirements for the Calne Community Area at April 2017⁽³⁾

Area	Indicative requirement 2006-2026	Completions 2006-2017	Developable commitments 2017-2026	Indicative residual requirement
Calne Town	1,440	961	807	0
Calne CA Remainder	165	92	153	0
Calne total	1,605	1,053	961	0

Neighbourhood planning

- Neighbourhood plans can also allocate sites for housing and review settlement boundaries. The progress of a neighbourhood plan and the level of housing it is proposing to allocate help determine which settlements to consider through the site selection process. Likewise, the settlement boundary review will not look at settlements that are considered to have had their settlement boundaries reviewed by a sufficiently advanced neighbourhood plan.
- 2.9 Calne Community Area has one made neighbourhood plan and three in preparation. *Table* 2.3 below shows the stage of the neighbourhood planning process reached by these plans. If a neighbourhood plan is sufficiently advanced, having at least submitted a draft neighbourhood plan to the Council for a Regulation 16 Consultation, then this includes information on whether it is allocating housing and reviewing settlement boundaries. For a full explanation of the neighbourhood planning process and the latest position on individual plans, see the neighbourhood planning pages on the Council website⁽⁴⁾.

² Wiltshire Council (December 2016). Wiltshire Infrastructure Delivery Plan 3 2011-2026. Appendix 1: Calne Community Area.

³ Wiltshire Council (June 2017). Topic Paper 3 Housing Land Supply.

Wiltshire Council. (2017). Neighbourhood Planning Latest Progress. Available: http://www.wiltshire.gov.uk/planning-neighbourhood-latest-news. Last accessed April 2017.

Table 2.3 Status of neighbourhood plans in the Calne Community Area at April 2017

Plan Area/ name of NDP	Stage Reached	Is it allocating housing, if so, how much?	Is it reviewing the current settlement boundaries?
Calne	Regulation 16 Consultation (Mar 2017)	Yes, 250 dwellings	No
Bremhill	Regulation 16 Consultation (Dec 2016)	No specific allocations	No
Cherhill Community Right to Build Order	Area Designation (Jun 2016)	No, Right to Build Order for new village hall	Unknown at this stage
Compton Bassett	Plan made (Oct 2016)	Yes, 7 dwellings	No

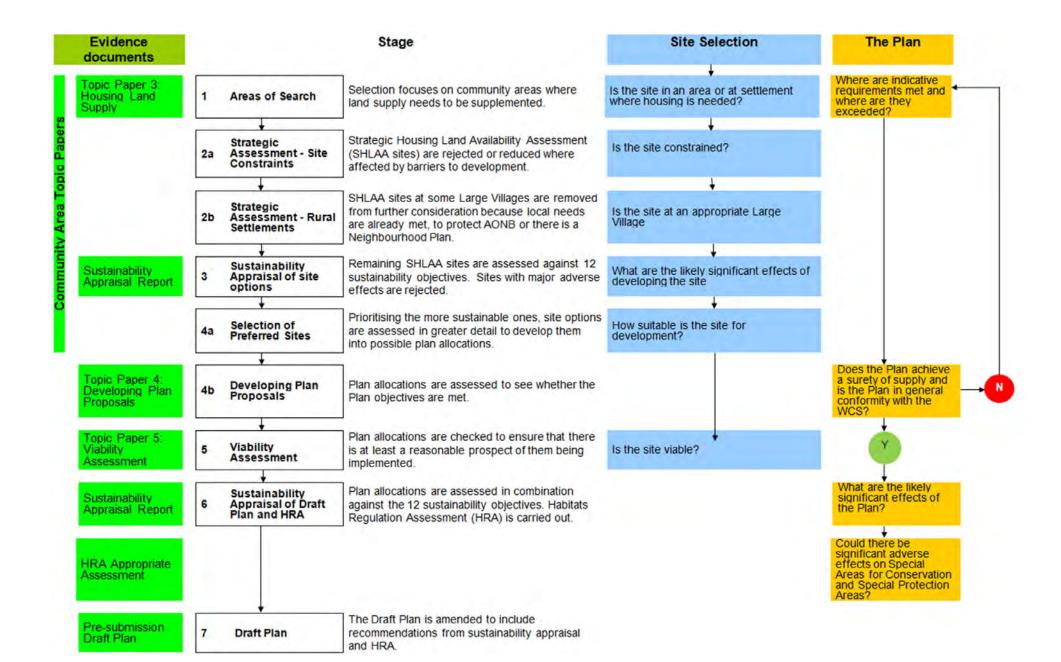
3. Settlement boundary review

- 3.1 The Plan also proposes amendments to the settlement boundaries, as defined in the WCS, of the following settlements within the Calne Community Area Remainder:
 - Calne
 - Derry Hill/ Studley
- **Appendix A** contains maps showing the proposed amendments to these settlement boundaries and tables setting out the justification behind these amendments. The methodology used in the settlement boundary review is set out in *Topic Paper 1: Settlement Boundary Review Methodology* (5).
- 3.3 No settlements in the Calne Community Area are considered to have had their settlement boundaries reviewed through a sufficiently advanced neighbourhood planning process. Therefore, all settlements with currently adopted settlement boundaries within this community area have been considered through the settlement boundary review.

Wiltshire Council (June 2017). Topic Paper 1: Settlement Boundary Review Methodology.

4. Overview of the site selection process

Figure 4.1 provides a simple overview of the site selection process, which is explained fin Topic Paper 2: Site Selection Process Methodology ⁽⁶⁾ .



5. Outcome of the site selection process for Calne

Overview

- 5.1 This section summarises the outcome of the site selection process for the Market Town of Calne. It follows the methodology outlined in Section Four and is covered in more detail by *Topic Paper 2: Site Selection Process Methodology* ⁽⁷⁾.
- The decisions taken after each stage of the process for Calne, along with the reasons for these decisions, are summarised below.

Stage 1: Identifying broad 'areas of search'

- 5.3 The purpose of Stage 1 is to establish where housing site allocations may be needed during the rest of the Plan period. To do this, Stage 1 reviews the indicative residual requirement outstanding for Calne. Generally, the areas with an outstanding requirement to be met form the broad 'areas of search', which are then progressed for further assessment through Stage 2.
- 5.4 Table 2.2 demonstrates that the indicative residual requirement for Calne to be delivered during the Plan period has been met.
- Therefore, the Plan will not need to allocate additional land to help meet an indicative residual requirement. It is proposed that housing sites will not be identified for allocation within Calne and the site selection process ends after Stage 1.

6. Outcome of the Calne Community Area Remainder site selection process

Overview

- 6.1 This section summarises the outcome of the site selection process for the Calne Community Area Remainder. It follows the methodology outlined in Section Four and is covered in more detail by *Topic Paper 2: Site Selection Process Methodology* ⁽⁸⁾.
- 6.2 The decisions taken after each stage of the process for the Calne Community Area Remainder, along with the reasons for these decisions, are summarised below.

Stage 1: Identifying broad 'areas of search'

- 6.3 The purpose of Stage 1 is to establish where housing site allocations may be needed during the rest of the Plan period. To do this, Stage 1 reviews the indicative residual requirement outstanding for the Calne Community Area Remainder. The areas with an outstanding requirement to be met form the broad 'areas of search', which are then progressed for further assessment through Stage 2.
- 6.4 Table 2.2 demonstrates that the indicative residual requirement for the Calne Community Area Remainder to be delivered during the Plan period has been met.
- Therefore, the Plan will not need to allocate additional land within the Calne Community Area Remainder and the site selection process ends after Stage 1.

7. Conclusions

Calne

7.1 The indicative residual requirement for the Market Town of Calne to be delivered during the Plan period has been met. Therefore, the Plan will not need to allocate additional land to help meet an indicative residual requirement. It is proposed that housing sites will not be identified for allocation within Calne and the site selection process ends after Stage 1.

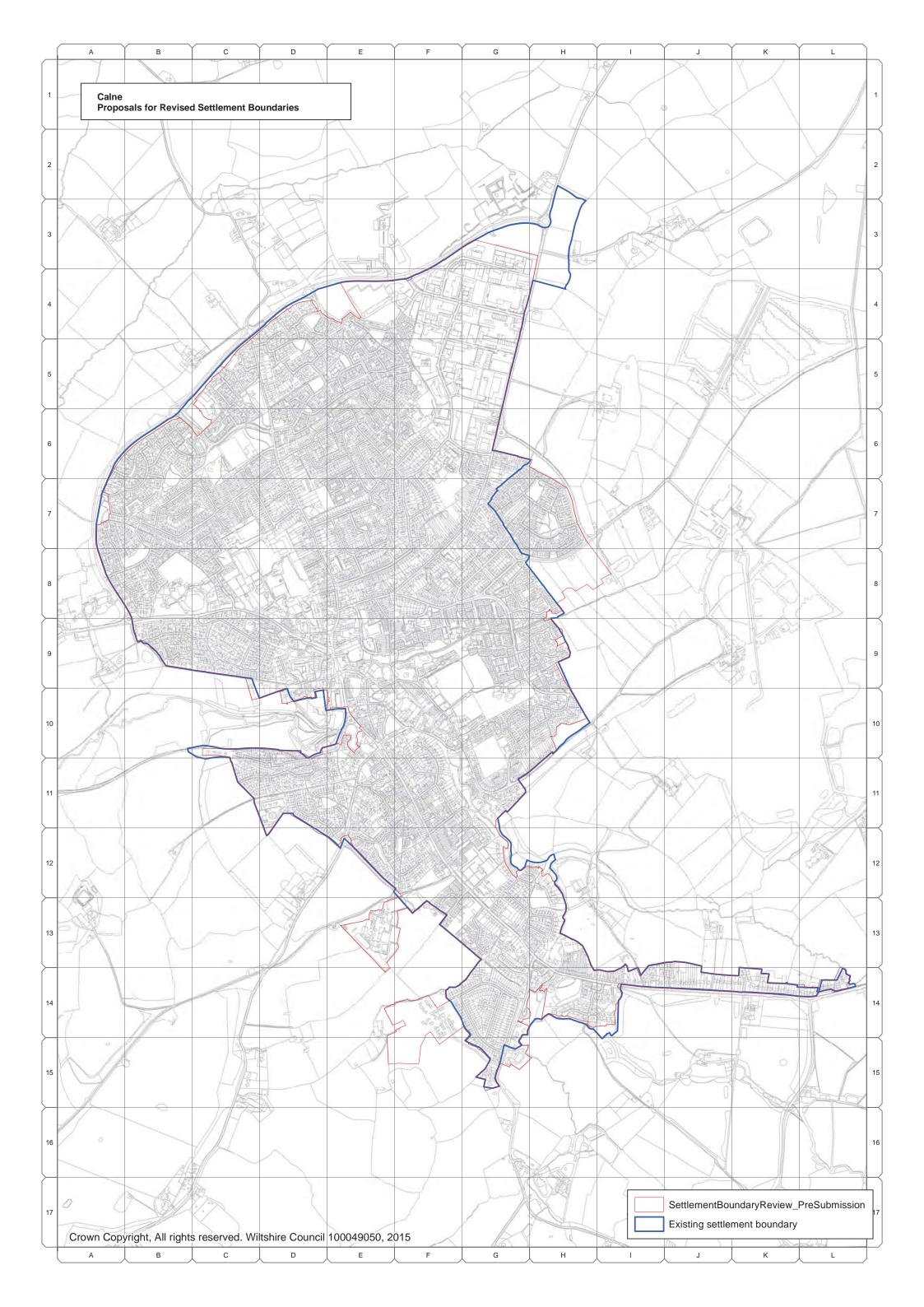
Calne Community Area Remainder

7.2 The indicative residual requirement for Calne Community Area Remainder to be delivered during the Plan period has been met. Therefore, the Plan will not need to allocate additional land to help meet an indicative residual requirement. It is proposed that housing sites will not be identified for allocation within Calne Community Area Remainder and the site selection process ends after Stage 1.

Settlement Boundary Review

- 7.3 The Plan has reviewed the settlement boundaries of the following settlements within the Calne Community Area:
 - Calne
 - Derry Hill/ Studley
- 7.4 No settlements in the Calne Community Area are considered to have had their settlement boundaries reviewed through a sufficiently advanced neighbourhood planning process. Therefore, all settlements with currently adopted settlement boundaries within this community area have been considered through the settlement boundary review.

Appendix A: Proposals for revised settlement boundaries		



Calne

A.1 The preceding map of Calne illustrates both the existing settlement boundary and the proposed revised settlement boundary. *Table A.1* below explains why each of the proposed amendments were made to the existing settlement boundary, in line with the settlement boundary review methodology⁽⁹⁾. The grid reference numbers are those used on the map overleaf.

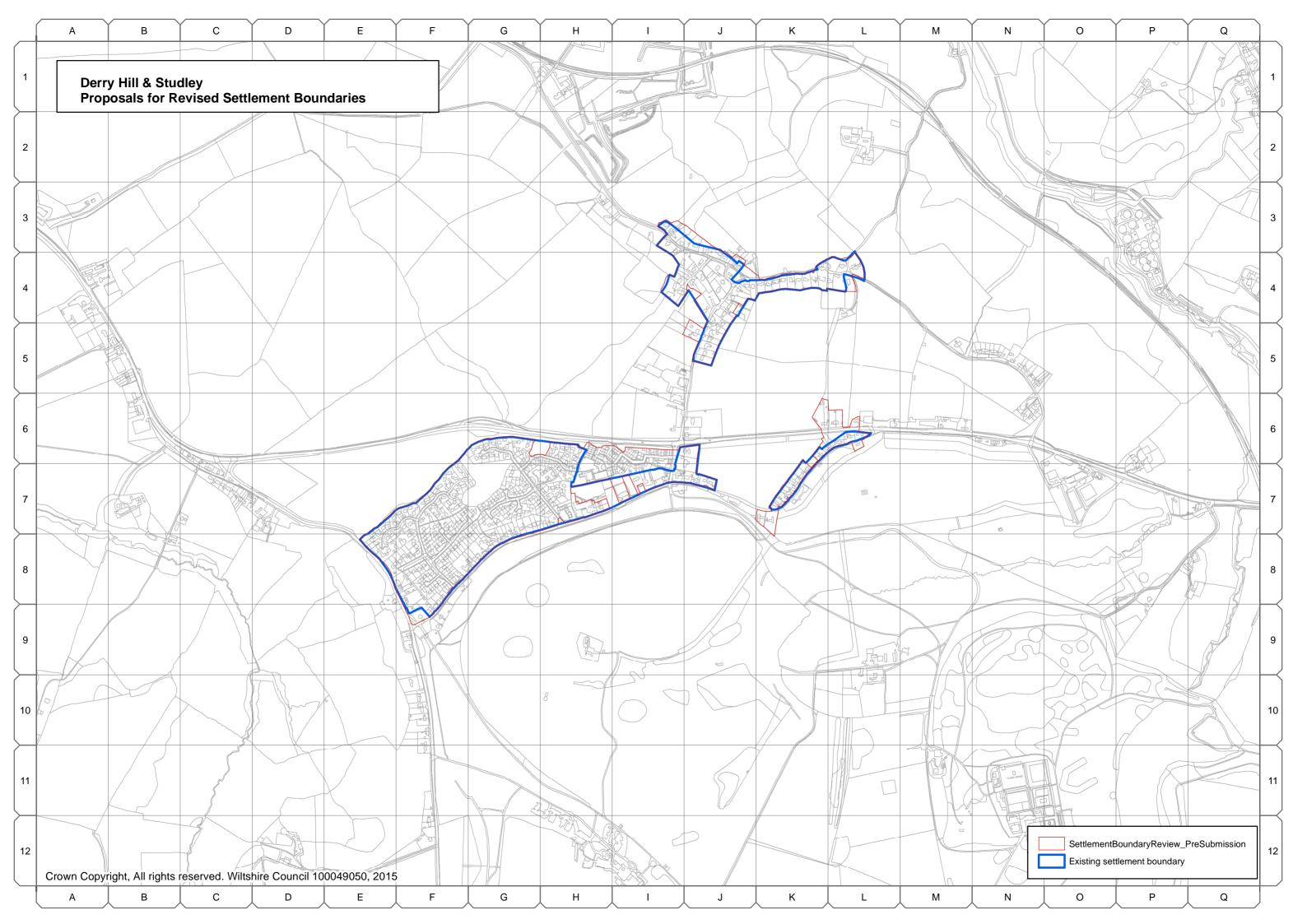
Table A.1 Proposed Amendments to Calne Settlement Boundary

Map Grid Reference ⁽¹⁰⁾	Proposed Amendments
H14	Amend boundary to exclude area more closely related to the open countryside and with the capacity to extend the built form of the settlement.
G15	Amend boundary to include built employment and community facility development physically related to the settlement.
G15, F14	Amend boundary to follow curtilage of properties.
F14, F15, E14, E15	Amend boundary to include built and commenced residential development physically related to the settlement.
E13	Amend boundary to include built community facilities development physically related to the settlement.
E12	Amend boundary to follow but not include clearly defined physical features - the road.
D12, D11	Amend boundary to follow curtilage of properties.
C10	Amend boundary to exclude area of land more closely related to the open countryside.
E10	Amend boundary to exclude area more closely related to the countryside.
D10	Amend boundary to include of built development physically related to the settlement.
C10 (N)	Amend boundary to include of built development physically related to the settlement.
A7	Amend boundary to exclude area of land more closely related to the countryside.
B6, C5, D4	Amend boundary to follow curtilages of properties and to exclude recreational space on the edge of the settlement.
E4	Amend boundary to remove area more closely relating to the countryside and with the capacity to extend the built form of the settlement.
G3, H3, H2	Amend boundary to exclude area of land more closely related to the open countryside.

⁹ Wiltshire Council (June 2017). Topic Paper 1: Settlement Boundary Review Methodology.

Text in brackets denotes location within grid square, to aid reader, e.g. (N) - 'north'; (S) - 'south'; (C) - 'centre'

H6, H7, H8, I8	Amend boundary to include area of built and commenced development physically related to the settlement.
H8	Amend boundary to exclude area of land more closely related to the countryside.
H9	Amend boundary to exclude areas of land more closely related to the countryside.
H10	Amend boundary to exclude area of land more closely related to the countryside.
L14	Amend boundary to follow curtilages of properties and to include built development physically related to the settlement.
114	Amend boundary to exclude area of land more closely related to the open countryside.



Derry Hill/ Studley

A.2 The preceding map of Derry Hill/ Studley illustrates both the existing settlement boundary and the proposed revised settlement boundary. *Table A.2* below explains why each of the proposed amendments were made to the existing settlement boundary, in line with the settlement boundary review methodology⁽¹¹⁾. The grid reference numbers are those used on the map overleaf.

Table A.2 Proposed Amendments to Derry Hill/ Studley Settlement Boundary

Map Grid Reference ⁽¹²⁾	Proposed Amendments
F9	Amend boundary to follow defined physical feature - the road, and to include area more closely related to the built form of the settlement.
G6, H6	Amend boundary to exclude recreational space at the edge of the settlement that primarily relates to the countryside.
H6, I6, H7 (N), I7 (N)	Amend boundary to include residential development physically related to the settlement.
J5	Amend boundary to include residential development physically related to the settlement.
J4	Amend boundary to exclude recreational space at the edge of the settlement that primarily relates to the countryside.
14	Amend boundary to follow clearly defined physical features – curtilages of properties.
13, J3, J4	Amend boundary to include built residential development and to follow clearly defined physical features.
L4 (N)	Amend boundary to follow clearly defined physical features – curtilages of properties.
L4 (C)	Amend boundary to include built residential development that physically relates to the settlement.
J4 (E)	Amend boundary to exclude area that more closely relates to the countryside.
17, H7	Amend boundary to exclude amenity space at the edge of settlement.
H7	Amend boundary to be drawn on the settlement side of the road to exclude the road.
K7	Amend boundary to include built residential development physically related to the settlement.
K6 (S)	Amend boundary to remove area more closely related to the countryside.
K6, L6	Amend boundary to include area of built development physically related to the settlement.

¹¹ Wiltshire Council (June 2017). Topic Paper 1: Settlement Boundary Review Methodology.

¹² Text in brackets denotes location within grid square, to aid reader, e.g. (N) - 'north'; (S) - 'south'; (C) - 'centre'

This document was published by the Spatial Planning team, Wiltshire Council, Economic Development and Planning Services.	
For further information please visit the following website:	
http://www.wiltshire.gov.uk/wiltshsgsiteallocationsplan.htm	