

# Wiltshire Housing Site Allocations Plan

## Community Area Topic Paper – Royal Wootton Bassett and Cricklade

July 2018 Submission version



#### Wiltshire Council

Information about Wiltshire Council services can be made available on request in other languages including BSL and formats such as large print and audio. Please contact the council on 0300 456 0100, by textphone on 01225 712500 or by email on customerservices@wiltshire.gov.uk.

如果有需要我們可以使用其他形式(例如:大字體版本或者錄音帶)或其他語言版本向您提供有關 威爾特郡政務會各項服務的資訊,敬請與政務會聯繫,電話:0300 456 0100,文本電話:(01225) 712500,或者發電子郵件至:customerservices@wiltshire.gov.uk

يمكن، عند الطلب، الحصول على معلومات حول خدمات مجلس بلدية ويلتشير وذلك بأشكال (معلومات بخط عريض أو سماعية) ولغات مختلفة. الرجاء الاتصال بمجلس البلدية على الرقم ٥٣٠٠٤٥٦٠١٠٠ أو من خلال الاتصال النصي (تيكست فون) على الرقم ٥١٢٥٠٠ (٥١٢٢٥) أو بالبريد الالكتروني على العنوان التالي: customerservices@wiltshire.gov.uk

ولٹھا ئز کونسل (Wiltshire Council) کی سرومز کے بارے معلومات دوسری طرز وں میں فرا ہم کی جائلتی میں (جیسے کہ بڑی چھپا کی یا آڈیو ہے ) اور درخواست کرنے پر دوسری زبا نوں میں فرا ہم کی جائلتی ہیں ۔ براہ کرم کونسل سے 0300 456 0100 پر رابطہ کریں ، تیکسٹ فون سے 12507 (01225) پر رابطہ کریں یا دیں میں دین دین دین دین دین دین دین ہے ہیں ۔ یہ ای کہ کی تصحیح پی ۔

Na życzenie udostępniamy informacje na temat usług oferowanych przez władze samorządowe hrabstwa Wiltshire (Wiltshire Council) w innych formatach (takich jak dużym drukiem lub w wersji audio) i w innych językach. Prosimy skontaktować się z władzami samorządowymi pod numerem telefonu 0300 456 0100 lub telefonu tekstowego (01225) 712500 bądź za pośrednictwem poczty elektronicznej na adres: customerservices@wiltshire.gov.uk

	Main sections	
1	Introduction	3
2	Royal Wootton Bassett & Cricklade Community area	5
3	Settlement boundary review	9
4	Overview of the site selection process	10
5	Outcome of the site selection process for Royal Wootton Bassett	12
6	Outcome of the Royal Wootton Bassett and Cricklade Community Area Remainder site selection process	13
7	Conclusions	14
	Appendices	
A	Proposals for revised settlement boundaries	15

## **1. Introduction**

#### Introduction

**1.1** Wiltshire Council is preparing a Wiltshire Housing Site Allocations Plan ('the Plan'), which is comprised of a settlement boundary review and housing site allocations. The Plan is supported by a number of documents including Community Area Topic Papers that form the evidence for the Plan. This paper summarises the outcomes of the settlement boundary review and site selection process in relation to the Royal Wootton Bassett and Cricklade Community Area.

#### Settlement boundary review

- **1.2** The Council did not review the extent of the boundaries to inform the Wiltshire Core Strategy ('WCS') and relied upon the former district local plans. They would instead be reviewed as a part of preparing the Plan<sup>(1)</sup>.
- **1.3** Consequently, the Council has undertaken a comprehensive review of the boundaries to ensure they are up-to-date and adequately reflect changes which have happened since they were first established. The Plan amends settlement boundaries where necessary. It is also the prerogative of local communities to review them through the preparation of neighbourhood plans.

#### Housing site allocations

**1.4** The WCS refers to the role of this Plan, in combination with the Chippenham Site Allocations Plan, to help ensure a sufficient choice and supply of suitable sites throughout the plan period in accordance with national policy and to compliment neighbourhood planning.

#### **Topic paper structure**

- 1.5 Table 1.1 shows the layout of the Royal Wootton Bassett and Cricklade Community Area Topic Paper ('CATP'). The sections and appendices will differ between community areas depending upon how far they progress through the site selection process. <u>Any text appearing as bold, italics and underlined, or struck through indicates a change made after the Council's pre-submission consultation on the draft Plan, either as a result of representations made through the consultation or a factual update.</u>
- **1.6** The following topic papers explain the methodologies used for the settlement boundary review and the site selection process and should be read alongside this CATP.
  - Topic Paper 1: Settlement Boundary Review Methodology
  - Topic Paper 2: Site Selection Process Methodology

<sup>1</sup> This Plan does not review the settlement boundary for Chippenham. This has been reviewed by the Chippenham Site Allocations Plan.

#### Table 1.1 Layout of the Royal Wootton Bassett and Cricklade Community Area Topic Paper

#	Section	Appendices	
2	Community area	Planning policy context for the Royal Wootton Bassett and Cricklade Community Area Topic Paper, including an overview of the WCS and, where applicable, any neighbourhood plans that have been made or that are in progress within the community area.	
3	Settlement boundary review	Identifies those settlements where settlement boundaries have been reviewed by the Plan and those where they are considered to have been reviewed by a sufficiently advanced neighbourhood plan.	Appendix A contains maps of each settlement showing the revised settlement boundary proposals with tables explaining the changes.
4	Overview of the site selection process	Briefly outlines the stages of the site selection process, which is covered in more detail by <i>Topic Paper 2: Site Selection Process Methodology.</i>	
5	Outcome of the site selection process for Royal Wootton Bassett	Summary of the site selection process for Royal Wootton Bassett (Stage 1). It outlines the methodology and identifies whether housing site allocations for the town should be included in the Plan.	
6	Outcome of the Royal Wootton Bassett and Cricklade Community Area R <del>r</del> emainder site selection process	Where required a summary of the Royal Wootton Bassett and Cricklade Community Area Remainder site selection process (Stage 1). It outlines the methodology and identifies whether housing site allocations for the community area remainder should be included in the Plan.	
7	Conclusions	Summary of the process, listing any sites that have been identified as proposed allocations in the Plan and settlements where the boundaries have been reviewed.	

## 2. Royal Wootton Bassett & Cricklade Community area

#### Context

- 2.1 The WCS provides the context for the Plan in relation to the Royal Wootton Bassett and Cricklade Community Area. Core Policies 1 (Settlement Strategy) and 19 (Royal Wootton Bassett and Cricklade Area Strategy) set out:
  - the settlement hierarchy for sustainable development in the Royal Wootton Bassett and Cricklade Community Area, and
  - associated indicative housing requirements.
- 2.2 Core Policy 19 requires approximately 1,455 new homes to be provided in the Royal Wootton Bassett and Cricklade Community Area, of which about 1,070 should occur at the Market Town of Royal Wootton Bassett and approximately 385 homes will be provided in the rest of the Community Area over the Plan period 2006 to 2026. This reflects the settlement strategy set out in Core Policy 1 and the role and function of settlements in the Royal Wootton Bassett and Cricklade Area Strategy. It indicates how much growth should be provided here to ensure the delivery of the overall housing requirement for the Housing Market Area ('HMA').

#### Settlement strategy

2.3 The settlements listed in *Table 2.1* below fall within the Royal Wootton Bassett and Cricklade Community Area.

Table 2.1 Settlement Strategy in the Royal Wootton I	Bassett and Cricklade Community Area
--	--------------------------------------

Market town	Royal Wootton Bassett
Local Service Centres	Cricklade
Large Villages	Lyneham and Purton
Small Villages	Bradenstoke, Broad Town, Hook, Latton, Lydiard Millicent and Purton Stoke

#### **Issues and considerations**

- 2.4 Core Policy 19 and the supporting text (paragraph 5.102) of the WCS identify specific issues to be addressed in planning for the Royal Wootton Bassett and Cricklade Community Area, including:
  - non-strategic growth should be brought forward in accordance with Core Policies 1 and 2 and phased throughout the plan period to deliver homes in a balanced manner that will enable infrastructure issues to be addressed
  - the long established policy of protecting the distinct character and identity of the villages and settlements remains a priority for local communities. This applies particularly to the parts of the Community Area which adjoin the administrative area of Swindon Borough Council where there may be unplanned development pressure. The open countryside should be maintained to protect the character and identity of the area in accordance with Core Policy 51.

- there are a number of environmental constraints around Royal Wootton Bassett, including areas prone to flooding and a SSSI to the south which will need to be considered and appropriately protected before selecting any sites for future housing growth.
- all relevant development within the Community Area will need to conserve the designated landscape of the North Wessex Downs AONB and its setting, and where possible enhance its locally distinctive characteristics
- **2.5** The Wiltshire Infrastructure Delivery Plan ('the IDP')<sup>(2)</sup> identifies specific essential infrastructure requirements that will need to be addressed in planning for the community area, including.
  - provision of a new primary school in the town and extension of existing village primary schools to provide additional places
  - extension of secondary schools to provide additional places
  - provision of additional nursery school places
  - support development of local primary care health facilities, as most practices are at capacity
- **2.6** However, neither the WCS or the IDP identify insurmountable issues to the extent that they would restrict the delivery of the level of housing proposed over the Plan period.

#### Housing requirements

- 2.7 At the time the Plan was released for pre-submission consultation, the Council was undertaking its annual surveying exercise for the 2016/2017 monitoring year. In order to present the most up-to-date housing land supply position at the time, the Council estimated the 2017 housing land supply position (base dated April 2017) in order to inform the Plan. This was based on data known at the time of publication, namely the update to the 2016 Housing Land Supply Statement (published March 2017).
- 2.8 The <u>estimated</u> housing requirements for the Royal Wootton Bassett and Cricklade Community Area are set out in *Table 2.2* below. The table shows the overall housing requirement for the community area over the Plan period 2006-2026. In addition, it shows the number of dwellings that have already been delivered and those that are planned. This leaves an 'indicative residual requirement' of homes yet to be delivered during the remainder of the Plan period. <u>The estimated indicative residual requirements have been used to inform the areas of search where allocations in the Plan are directed.</u>

<sup>2</sup> Wiltshire Council (December 2016). Wiltshire Infrastructure Delivery Plan 3 2011-2026. Appendix 1: Royal Wootton Bassett and Cricklade Community Area.

Table 2.2 Estimated housing requirements for the Royal Wootton Bassett and Cricklade Community Area.<sup>(3)</sup>

Area	Indicative requirement 2006-2026	Completions 2006-2017	Developable commitments 2017-2026	Indicative residual requirement
Royal Wootton Bassett	1,070	997	158	0
Royal Wootton Bassett and Cricklade CA Remainder	385	315	150	0
Community Area Total <sup>(4)</sup>	1,455	1,312	309	0

- 2.9 <u>Since the pre-submission consultation, the Council has published the 2017 Housing</u> <u>Land Supply Statement (published March 2018) (hereafter "2017 HLSS"). This provides</u> <u>a confirmed housing land supply position (base dated April 2017), and this represents</u> <u>the current housing land supply position.</u>
- 2.10 <u>The housing requirements shown in the 2017 HLSS (excluding any proposed</u> <u>allocations) for the Royal Wootton Bassett and Cricklade Community Area are set out</u> <u>in Table 2.3 below.</u>

<u>Area</u>	Indicative requirement 2006-2026	<u>Completions</u> 2006-2017	<u>Developable</u> <u>commitments</u> <u>2017-2026</u>	<u>Indicative</u> <u>residual</u> <u>requirement</u>
Royal Wootton Bassett	<u>1,070</u>	<u>1,014</u>	<u>140</u>	<u>0</u>
<u>Royal Wootton Bassett</u> <u>and Cricklade CA</u> <u>Remainder</u>	<u>_385</u>	<u>305</u>	<u>177</u>	<u>0</u>
<u>Community Area Total<sup>(6)</sup></u>	<u>1,455</u>	<u>1,319</u>	<u>317</u>	<u>0</u>

Table 2.3 Housing requirements for the Royal Wootton Bassett and Cricklade Community Area.<sup>(5)</sup>

#### 2.11 Neighbourhood planning

- 2.12 Neighbourhood plans can also allocate sites for housing and review settlement boundaries. The progress of a neighbourhood plan and the level of housing it is proposing to allocate help determine which settlements to consider through the site selection process. Likewise, the settlement boundary review will not look at settlements that are considered to have had their settlement boundaries reviewed by a sufficiently advanced neighbourhood plan.
- 2.13 Royal Wootton Bassett and Cricklade Community Area has <u>two made seven</u> neighbourhood plans <u>and seven</u> in preparation. Table 2.34 below shows the stage of the neighbourhood planning process reached by these plans. If a neighbourhood plan is sufficiently advanced, having at least submitted a draft neighbourhood plan to the Council for a Regulation 16

<sup>3</sup> Wiltshire Council (June 2017) Topic Paper 3: Housing Land Supply - Table 4.2.

<sup>4</sup> Royal Wootton Bassett & Cricklade CA remainder and Royal Wootton Bassett & Cricklade CA exclude any development at the West of Swindon.

<sup>5</sup> Wiltshire Council (May 2018) Topic Paper 3: Housing Land Supply - Addendum.

<sup>6</sup> Royal Wootton Bassett & Cricklade CA remainder and Royal Wootton Bassett & Cricklade CA exclude any development at the West of Swindon.

Consultation, then this includes information on whether it is allocating housing and reviewing settlement boundaries. For a full explanation of the neighbourhood planning process and the latest position on individual plans, see the neighbourhood planning pages on the Council website<sup>(7)</sup>.

Plan Area/ name of NDP	Stage Reached	Is it allocating housing, if so, how much?	Is it reviewing the current settlement boundaries?
Royal Wootton Bassett	Regulation 16 Consultation (Apr 2017) <u>Neighbourhood Plan</u> <u>'made' (April 2018)</u>	The draft NP allocates a site for 110 dwellings. <u>No</u>	No
North East Wiltshire Villages (Broad Town, Tockenham and Clyffe Pypard)	Area Designation (as modified Mar 2017)	Unknown at this stage	Unknown at this stage
Cricklade	Area Designation (Feb <del>2013)</del> <u>Neighbourhood Plan</u> <u>'made' (March 2018)</u>	Unknown at this stage	<del>Unknown at this stage</del> <u>Yes</u>
Lydiard Millicent	Area Designation ( <del>Mar<u>Sep</u> 2017)</del>	Unknown at this stage	Unknown at this stage
Lydiard Tregoz	Area Designation (Mar 2017)	Unknown at this stage	Unknown at this stage
Lyneham and Bradenstoke	Area Designation (Dec 2016)	Unknown at this stage	Unknown at this stage
Purton	Area Designation (Dec <del>2016)</del> Examination (May 2018)	Unknown at this stage Yes 115 dwellings	<del>Unknown at this</del> <del>stage</del> <u>No</u>
<u>Broad Town</u>	Area designation (July 2017)	<u>Unknown at this</u> stage	<u>Unknown at this</u> <u>stage</u>
<u>Tockenham</u>	Area designation (July 2017)	<u>Unknown at this</u> <u>stage</u>	<u>Unknown at this</u> <u>stage</u>
<u>Clyffe Pypard</u>	<u>Area designation (July 2017)</u>	<u>Unknown at this</u> <u>stage</u>	<u>Unknown at this</u> <u>stage</u>

7 Wiltshire Council. (2017 2018). Neighbourhood Planning Latest Progress. Available:

http://www.wiltshire.gov.uk/planning-neighbourhood-latest-news. Last accessed April 2017 May 2018.

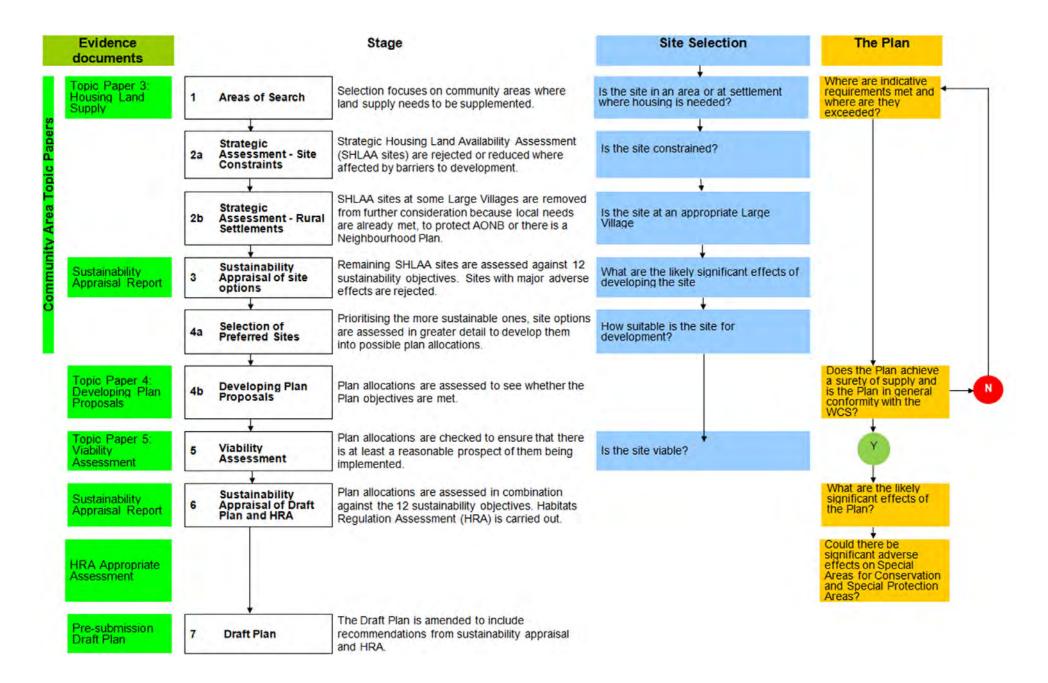
## 3. Settlement boundary review

- **3.1** The Plan also proposes amendments to the settlement boundaries, as defined in the WCS, of the following settlements within the Royal Wootton Bassett and Cricklade Community Area:
  - Royal Wootton Bassett
  - Cricklade
  - Lyneham, and
  - Purton
- **3.2 Appendix A** contains maps showing the proposed amendments to these settlement boundaries and tables setting out the justification behind these amendments. The methodology used in the settlement boundary review is set out in *Topic Paper 1: Settlement Boundary Review Methodology*<sup>(8)</sup>.
- 3.3 <u>'The 'made' Cricklade neighbourhood plan includes a review of the settlement boundary</u> of Cricklade and therefore has not been reviewed as part of this Plan. No other settlements in the Royal Wootton Bassett and Cricklade Community Area are considered to have had their settlement boundaries reviewed through a sufficiently advanced neighbourhood planning process. Therefore, all those settlements with currently adopted settlement boundaries within this community area have been considered through the settlement boundary review.

8 Wiltshire Council (June 2017 <u>May 2018</u>). Topic Paper 1: Settlement Boundary Review Methodology.

## 4. Overview of the site selection process

**4.1** Figure 4.1 provides a simple overview of the site selection process, which is explained fully in *Topic Paper 2: Site Selection Process Methodology*<sup>(9)</sup>. Since the publication of the pre-submission draft Plan, further assessment has been undertaken to include sites that were promoted to the Council through the pre-submission consultation and were in areas of search, or to re-assess sites where new evidence was submitted through the consultation.



## 5. Outcome of the site selection process for Royal Wootton Bassett

#### Overview

- 5.1 This section summarises the outcome of the site selection process for the Market Town of Royal Wootton Bassett. It follows the methodology outlined in Section Four and is covered in more detail by *Topic Paper 2: Site Selection Process Methodology*<sup>(10)</sup>.
- **5.2** The decisions taken after each stage of the process for Royal Wootton Bassett, along with the reasons for these decisions, are summarised below.

#### Stage 1: Identifying broad 'areas of search'

- **5.3** The purpose of Stage 1 is to establish where housing site allocations may be needed during the rest of the Plan period. To do this, Stage 1 reviews the indicative residual requirement outstanding for Royal Wootton Bassett. Generally, the areas with an outstanding requirement to be met form the broad 'areas of search', which are then progressed for further assessment through Stage 2.
- **5.4** *Table 2.2* demonstrates that the indicative residual requirement for Royal Wootton Bassett to be delivered during the Plan period has been met.
- 5.5 Therefore, the Plan will not need to allocate additional land to help meet an indicative residual requirement. It is proposed that housing sites will not be identified for allocation within Royal Wootton Bassett and the site selection process ends after Stage 1.

## 6. Outcome of the Royal Wootton Bassett and Cricklade Community Area Remainder site selection process

#### Overview

- 6.1 This section summarises the outcome of the site selection process for the Royal Wootton Bassett and Cricklade Community Area Remainder. It follows the methodology outlined in Section Four and is covered in more detail by *Topic Paper 2: Site Selection Process Methodology* <sup>(11)</sup>.
- 6.2 The decisions taken after each stage of the process for the Royal Wootton Bassett and Cricklade Community Area Remainder, along with the reasons for these decisions, are summarised below.

#### Stage 1: Identifying broad 'areas of search'

- 6.3 The purpose of Stage 1 is to establish where housing site allocations may be needed during the rest of the Plan period. To do this, Stage 1 reviews the indicative residual requirement outstanding for the Royal Wootton Bassett <u>and Cricklade</u> Community Area Remainder. The areas with an outstanding requirement to be met form the broad 'areas of search', which are then progressed for further assessment through Stage 2.
- 6.4 *Table 2.2* demonstrates that the indicative residual requirement for the Royal Wootton Bassett and Cricklade Community Area Remainder to be delivered during the Plan period has been met.
- 6.5 Therefore, the Plan will not need to allocate additional land within the Royal Wootton Bassett and Cricklade Community Area Remainder and the site selection process ends after Stage 1.

11 Wiltshire Council (June 2017). Topic Paper 2: Site Selection Process Methodology.

## 7. Conclusions

#### **Royal Wootton Bassett**

7.1 The indicative residual requirement for the Market Town of Royal Wootton Bassett to be delivered during the Plan period has been met. Therefore, the Plan will not need to allocate additional land to help meet an indicative residual requirement. It is proposed that housing sites will not be identified for allocation within Royal Wootton Bassett and the site selection process ends after Stage 1.

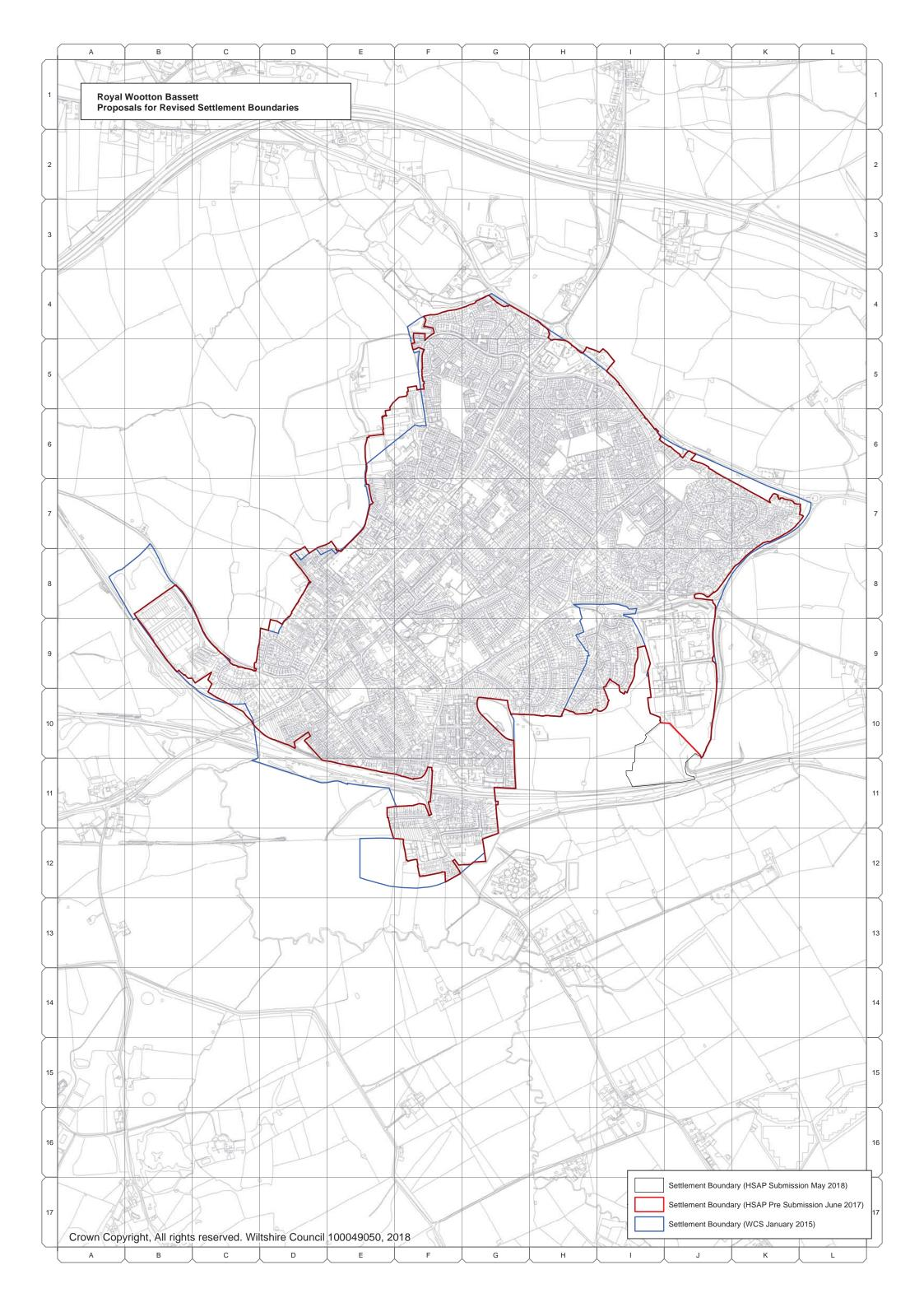
#### **Royal Wootton Bassett and Cricklade Community Area Remainder**

7.2 The indicative residual requirement for the Royal Wootton Bassett and Cricklade Community Area Remainder to be delivered during the Plan period has been met. Therefore, the Plan will not need to allocate additional land to help meet an indicative residual requirement. It is proposed that housing sites will not be identified for allocation within the Royal Wootton Bassett and Cricklade Community Area Remainder and the site selection process ends after Stage 1.

#### **Settlement Boundary Review**

- **7.3** The Plan has reviewed the settlement boundaries of the following settlements within the Royal Wootton Bassett and Cricklade Community Area:
  - Royal Wootton Bassett
  - Cricklade
  - Lyneham, and
  - Purton
- 7.4 <u>The 'made' Cricklade neighbourhood plan includes a review of the settlement boundary</u> of Cricklade and therefore has not been reviewed as part of this Plan. No other settlements in the Royal Wootton Bassett and Cricklade Community Area are considered to have had their settlement boundaries reviewed through a sufficiently advanced neighbourhood planning process. Therefore, all those settlements with currently adopted settlement boundaries within this community area have been considered through the settlement boundary review.

Appendix A: Proposals for revised settlement boundaries



#### **Royal Wootton Bassett**

A.1 The preceding map of Royal Wootton Bassett illustrates both the existing settlement boundary ("WCS January 2015"), and the pre-submission settlement boundary ("HSAP Pre Submission June 2017") and proposed changes following consultation ("HSAP Submission May 2018"). proposed revised settlement boundary. Table A.1 below explains why each of the proposed amendments in the pre-submission settlement boundary were made to the existing settlement boundary, in line with the settlement boundary review methodology<sup>(12)</sup>. The grid reference numbers are those used on the map overleaf.

Map Grid Reference	Proposed Amendments
B8	Amend boundary to exclude recreational or amenity space at the edge of the settlement that relates more to the open countryside.
B9, C9	Amend boundary to exclude recreational or amenity space at the edge of the settlement that relates more to the open countryside.
B10, C10	Amend boundary to include the curtilage of a properties that relate more to the built environment (e.g. a garden) and/ or has limited capacity to extend the built form of the settlement.
C10, D10, D11, E11, F11	Amend boundary to follow but not include clearly defined physical features - the road and railway.
F12	Amend boundary to exclude recreational or amenity space at the edge of the settlement that relates more to the open countryside and to follow clearly defined physical features – the road.
G12	Amend boundary to include the curtilage of a property that relates more to the built environment (e.g. a garden) and/ or has limited capacity to extend the built form of the settlement.
G11	Amend boundary to include the curtilage of a property that relates more to the built environment (e.g. a garden) and/ or has limited capacity to extend the built form of the settlement.
G10	Amend boundary to remove area of land more closely related to the countryside.
H8, H9, H10, I8, I9, I10	Amend boundary to include built residential development that is physically related to the settlement.
J8, J9, K7, K8	Amend boundary to follow but not include clearly defined physical features - the road and railway.

<sup>12</sup> Wiltshire Council (June 2017 <u>May 2018</u>). Topic Paper 1: Settlement Boundary Review Methodology.

l6, J6, K6, K7, L7	Amend boundary to exclude recreational or amenity space at the edge of the settlement that relates more to the open countryside and to follow defined physical feature – the curtilages of properties.
H5, I5	Amend boundary to include built employment development that is physically related to the settlement.
F4	Amend boundary to exclude area of land more closely related to the open countryside and to follow defined physical features – the road and curtilages of properties.
F5	Amend boundary to follow but not include clearly defined physical features - the road.
E5, E6, F5, F6	Amend boundary to include built community facilities development (i.e. school) that is physically related to the settlement.
D7, D8, E7, E8	Amend boundary to include the curtilage of a property that relates more to the built form of the settlement.
D9	Amend boundary to include the curtilage of a property that relates more to the built form of the settlement.

#### A.1.1 <u>Table A.1.1 below explains the proposed changes to the pre-submission settlement</u> <u>boundary following consideration of representations received during the Council's</u> <u>summer 2017 pre-submission consultation, and updates to reflect recent development</u> <u>up to April 2017.</u>

Table A.1.1 Proposed changes to the pre-submission Royal Wootton Bassett Settlement Boundary

Map Grid Reference	Proposed change
<u> 110-111 and J10-J11</u>	<u>Amend pre-submission settlement boundary to include new</u> <u>dwellings at Lower Woodshaw, Brynards' Hill. This is built</u> <u>residential development that is physically related to the</u> <u>settlement.</u>

This page has been intentionally left blank

#### Cricklade

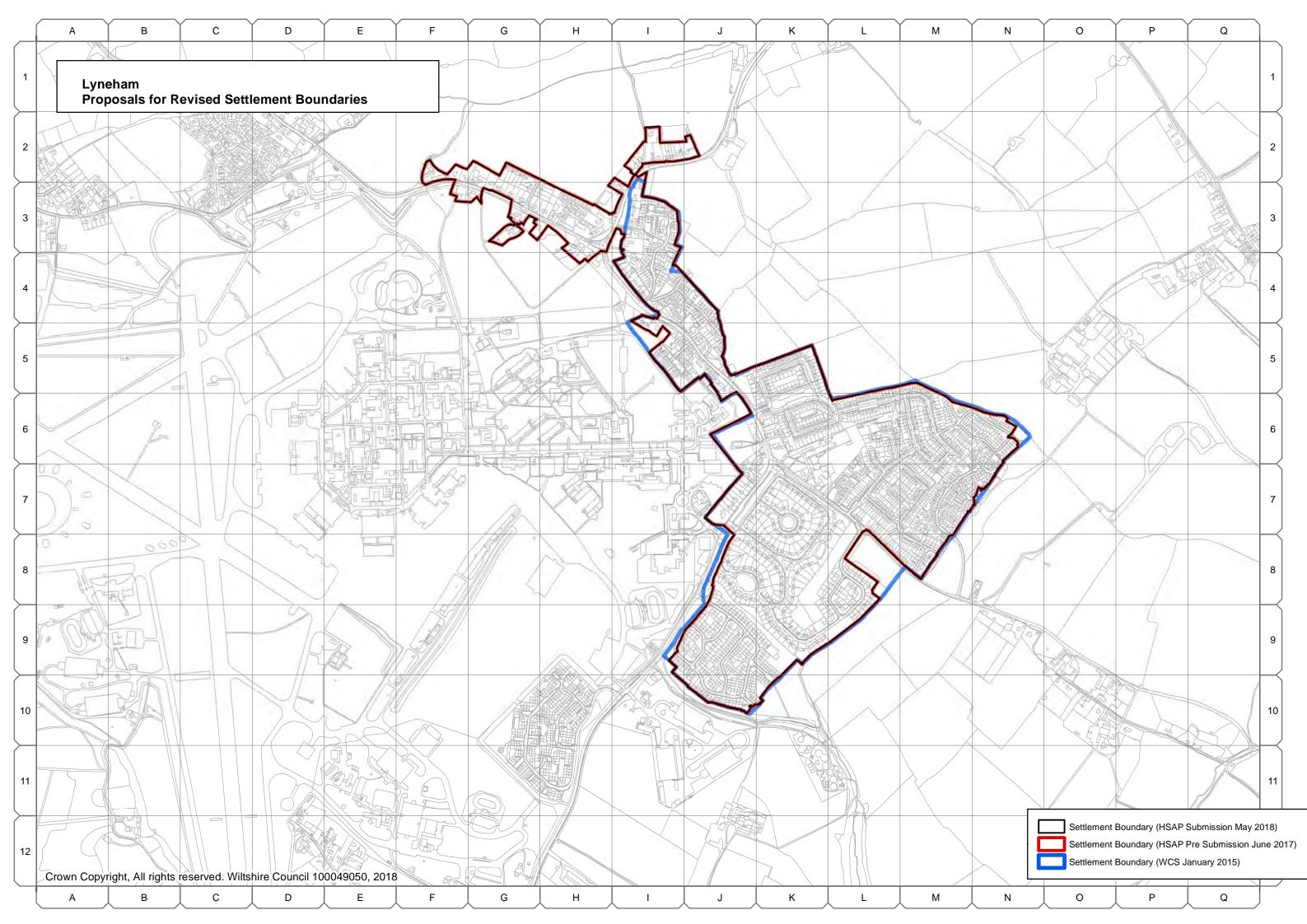
A.2 <u>The Cricklade Neighbourhood Plan has reviewed the settlement boundary for Cricklade.</u> <u>Therefore, the settlement boundary review excludes this settlement from further</u> <u>consideration.</u> The preceding map of Cricklade illustrates both the existing settlement boundary and the proposed revised settlement boundary. Table A.2 below explains why each of the proposed amendments were made to the existing settlement boundary, in line with the settlement boundary review methodology<sup>(13)</sup>. The grid reference numbers are those used on the map overleaf.

<del>Map Grid</del> <del>Reference<sup>(14)</sup></del>	Proposed Amendments
<del>G9, G8</del>	Amend boundary to include area of land more closely related to the built environment than the open countryside, and that has limited capacity to extend the built form of the settlement.
<del>F7 (E)</del>	Amend boundary to include curtilages of properties that have limited capacity to extend the built form of the settlement.
<del>F7 (W)</del>	Amend boundary to include built residential development.
<del>G6, F6</del>	Amend boundary to include built residential and community facility development physically related to the settlement.
<del>F5, E5</del>	Amend boundary to follow settlement side of the road, excluding the road and to include area of built development physically related to the settlement.
<del>F4, G4</del>	Amend boundary to follow clearly defined feature and to include built development and curtilages with limited capacity to extend the built form of the settlement.
<del>G4 (N)</del>	Amend boundary to include area of built residential development physically related to the settlement.
<del>H4, I4</del>	Amend boundary to follow the settlement side of the road, excluding the road.
<del>I4, I5, J4 (SW), J5</del>	Amend boundary to exclude area of land more closely related to the open countryside.
<del>J4</del>	Amend boundary to include area of built residential development physically related to the settlement.
<del>K5</del>	Amend boundary to exclude area of land more closely related to the open countryside and follow settlement side of the road excluding the road.
<del>K6</del>	Amend boundary to include built residential development physically related to the settlement.

<sup>13</sup> Wiltshire Council (June 2017). Topic Paper 1: Settlement Boundary Review Methodology.

<sup>14</sup> Text in brackets denotes location within grid square, to aid reader, e.g. (N) - 'north'; (S) - 'south'; (C) - 'centre'.

<del>L6, L7</del>	Amend boundary to follow the settlement side of the road and to include built development physically related to the settlement.
<del>K7, J7</del>	Amend boundary to include built residential and community facility development closely related to the settlement.
<del>K8, K7, J8</del>	Amend boundary to exclude area of land more closely related to the open countryside.
H8	Amend boundary to include curtilages of properties that relate more closely to the built form of the settlement.
<del>G9 (E)</del>	Amend boundary to include curtilages of properties closely related to the settlement and with limited capacity to extend the built form of the settlement.

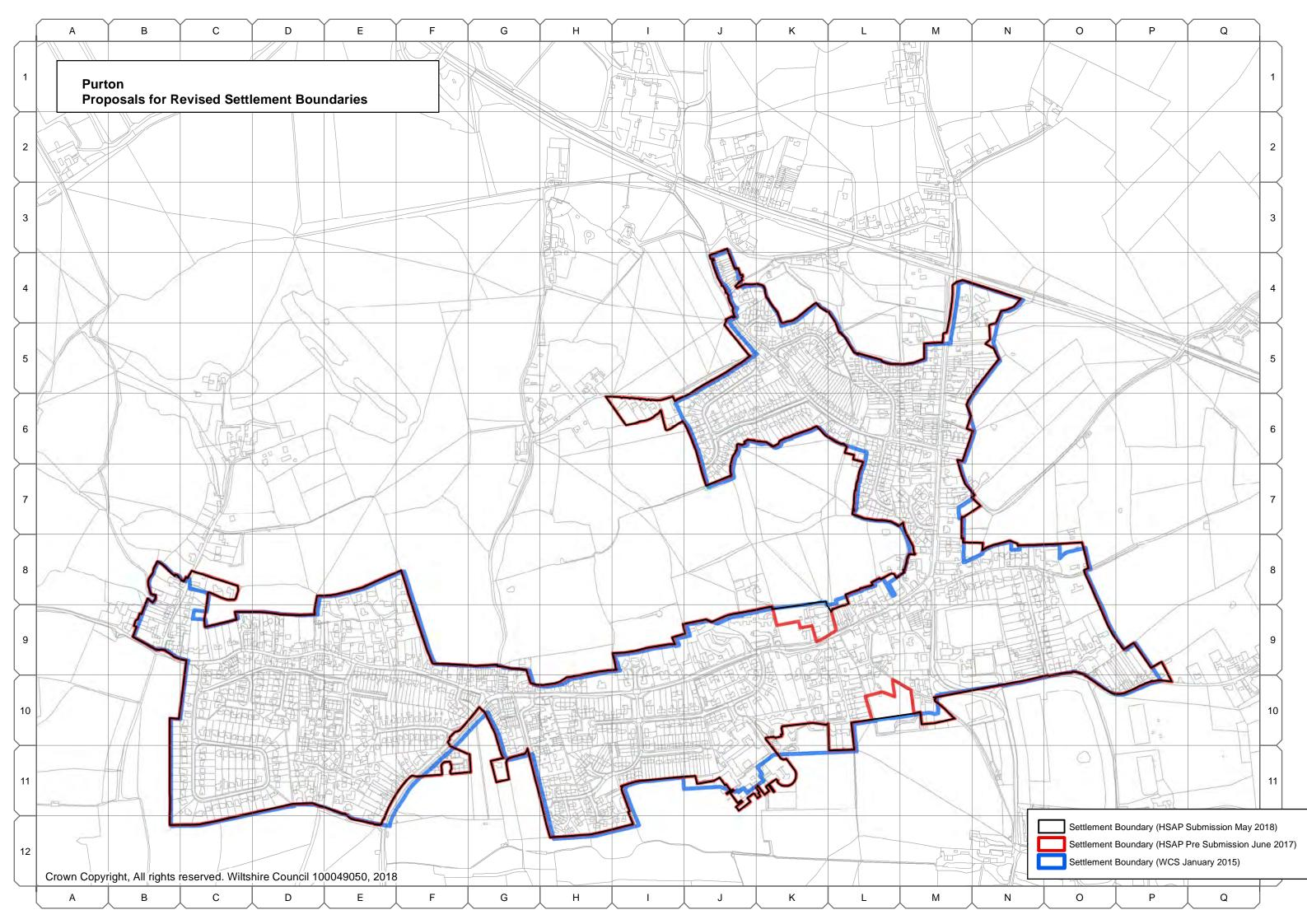


#### Lyneham

A.3 The preceding map of Lyneham illustrates both the existing settlement boundary ("WCS January 2015"), and the pre-submission settlement boundary ("HSAP Pre Submission June 2017") and proposed changes following consultation ("HSAP Submission May 2018"). proposed revised settlement boundary. Table A.3 below explains why each of the proposed amendments in the pre-submission settlement boundary were made to the existing settlement boundary, in line with the settlement boundary review methodology<sup>(15)</sup>. The grid reference numbers are those used on the map overleaf.

Map Grid Reference	Proposed Amendments
F2, F3, G2, G3, H2, H3, H4, I2, I3, J2	Amend boundary to include residential development and curtilages of properties that are physically related to the built form of the settlement.
14	Amend boundary to follow curtilages of properties.
I9, J8, J9	Amend boundary to follow curtilages of properties.
K9, K10	Amend the boundary to exclude recreational or amenity space at the edge of the settlement that relates more to the open countryside.
15	Amend boundary to remove area of land more closely related to the open countryside.
N6	Amend boundary to exclude area more closely related to the countryside.
N7	Amend boundary to follow the settlement side of the road, excluding the road.
L7	Amend boundary to remove area of land more closely related to the open countryside.

15 Wiltshire Council (June 2017 May 2018). Topic Paper 1: Settlement Boundary Review Methodology.



#### **Purton**

A.4 The preceding map of Purton illustrates both the existing settlement boundary ("WCS January 2015"), and the pre-submission settlement boundary ("HSAP Pre Submission June 2017") and proposed changes following consultation ("HSAP Submission May 2018"). proposed revisedsettlement boundary. Table A.4 below explains why each of the proposed amendments in the pre-submission settlement boundary were made to the existing settlement boundary, in line with the settlement boundary review methodology<sup>(16)</sup>. The grid reference numbers are those used on the map overleaf.

Table A.4 Proposed	amendments to P	urton Settlement	Boundary

Map Grid Reference <sup>(17)</sup>	Proposed Amendments
В9	Amend boundary to include built development closely related to the settlement.
C8	Amend boundary to include built development physically related to the settlement.
C9	Amend boundary to include curtilage of property that has limited capacity to extend the built form of the settlement.
D9, D8, E8, F8, F9	Amend boundary to follow defined physical features - curtilages of properties, correcting inaccuracies in previous line.
G9, G10, H10, I9	Amend boundary to follow defined physical features - curtilages of properties, correcting inaccuracies in previous line.
K9, L9	Amend boundary to remove employment land at the edge of the large village.
L8	Amend boundary to follow curtilages of properties and to follow but not include clearly defined physical feature – the road.
M8, M7 (E)	Amend boundary to follow curtilages of properties and to exclude area more closely related to the countryside.
L7, L6, K6, J6, J7	Amend boundary to follow defined physical features - curtilages of properties, correcting inaccuracies in previous line.
I6, H6	Amend boundary to include built residential development closely related to the settlement.
J5 (S)	Amend boundary to follow defined physical features - curtilages of properties, correcting inaccuracies in previous line.
J5 (N)	Amend boundary to include curtilages of properties that have limited capacity to extend the built form of the settlement.

<sup>16</sup> Wiltshire Council (June 2017 <u>May 2018</u>). Topic Paper 1: Settlement Boundary Review Methodology.

17 Text in brackets denotes location within grid square, to aid reader, e.g. (N) - 'north'; (S) - 'south'; (C) - 'centre'.

J4, K4, L4, L5, M5, M4	Amend boundary to follow defined physical features - curtilages of properties, correcting inaccuracies in previous line.
N4, N5, M6	Amend boundary to follow defined physical features - curtilages of properties.
M7 (S), M8, N8	Amend boundary to follow and include curtilages of properties that have limited capacity to extend the built form of the settlement.
O8	Amend boundary to include curtilage of property that has limited capacity to extend the built form of the settlement and relates more closely to the built form of the settlement.
P9, P10	Amend boundary to include built residential development physically related to the settlement.
M10	Amend boundary to include built development and curtilage of property that has limited capacity to extend the built form of the settlement.
L10, M10	Amend boundary to exclude recreational land at the edge of the settlement that closely relates to the countryside.
K10	Amend boundary to exclude recreational land at the edge of the settlement that closely relates to the countryside.
K11, J11	Amend boundary to include built community facility development physically related to the settlement.
I11, I12, H12, H11, G11	Amend boundary to follow curtilages of properties.
G11 (C)	Amend boundary to include built residential development physically related to the settlement.
G10, F10, F11, E11, E12	Amend boundary to include built residential development physically related to the settlement and to follow but not include clearly defined physical feature – the road.

#### A.4.1 <u>Table A.4.1 below explains the proposed changes to the pre-submission settlement</u> <u>boundary following consideration of representations received during the Council's</u> <u>summer 2017 pre-submission consultation, and updates to reflect recent development</u> <u>up to April 2017.</u>

Table A.4.1 Proposed changes to the pre-submission Purton Settlement Boundary

<u>Map Grid</u> <u>Reference</u>	Proposed change
<u>K9</u>	Amend pre-submission settlement boundary to retain the existing settlement boundary around College Farmyard. This is not in employment use nor is it designated as such in planning documents.
<u>K10 and K11</u>	Amend pre-submission settlement boundary to retain the existing settlement boundary around St Mary's School to include the car park and play areas to the southeast. This is the curtilage of community facilities

that relates more closely to the built environment (e.g. a car park/ play areas) and has limited capacity to extend the built form of the settleme in terms of scale and location.
--

This document was published by the Spatial Planning team, Wiltshire Council, Economic Development and Planning Services.

For further information please visit the following website:

http://www.wiltshire.gov.uk/wiltshsgsiteallocationsplan.htm

Information about Wiltshire Council services can be made available in other formats (such as large print or audio) and languages on request. Please contact the council on 0300 456 0100, by textphone on (01225) 712500 or by email on customerservices@wiltshire.gov.uk.