

# Housing land availability

**April 2017** 



#### Wiltshire Council

Information about Wiltshire Council services can be made available in other formats (such as large print or audio) and languages on request. Please contact the council on 0300 456 0100, by textphone on (01225) 712500 or by email on customerservices@wiltshire.gov.uk.

如果有需要我們可以使用其他形式(例如:大字體版本或者錄音帶)或其他語言版本向您提供有關 威爾特郡政務會各項服務的資訊,敬請與政務會聯繫,電話:0300 456 0100,交本電話:(01225) 712500,或者發電子郵件至:customerservices@wiltshire.gov.uk

يمكن، عند الطلب، الحصول على معلومات حول خدمات مجلس يلدية ويلتشير ونلك بأشكال (معلومات بخط عريض أو سساعية) ولغات مختلفة. الرجاء الاتصال بمجلس البلدية على الرقم ٥٠٠٠٤٥٦٠١٠٠ أو من خلال الاتصال النصبي (تيكست فون) على الرقم ٥٠١٢٥ (٢٩٢٥) أو بالبريد الالكتروتي على العنوان التالي: customerservices@wiltshire.gov.uk

ولٹھا ٹرکوشل (Wiltshire Council) کی سروسز کے بارے معلومات دوسری طرزوں میں فراہم کی جاسکتی ہیں ( جیسے کہ بدی چیپائی یا آؤید ہے ) اور درخواست کرنے پر دوسری زبانوں میں فراہم کی جاسکتی ہیں۔ یہ او کرم کونس سے 0300 456 0100 پر دابلد کریں ، ٹیکٹ فوان سے 712500 (01225) پر دابلہ کریں یا customerservices@wiltshire.gov.uk

Na życzenie udostępniamy informacje na temat uslug oferowanych przez władze samorządowe hrabstwa Wiltshire (Wiltshire Council) w innych formatach (takich jak dużym drukiem lub w wersji audio) I w innych językach. Prosimy skontaktować się z władzami samorządowymi pod numerem telefonu 0300 456 0100 lub telefonu tekstowego (01225) 712500 bądź za pośrednictwem poczty elektronicznej na adres: customerservices@wiltshire.gov.uk

# Housing land availability April 2017

Spatial Planning
Economic, Development and Planning
Wiltshire Council
County Hall
Bythesea Road
Trowbridge
Wiltshire
BA14 8JN

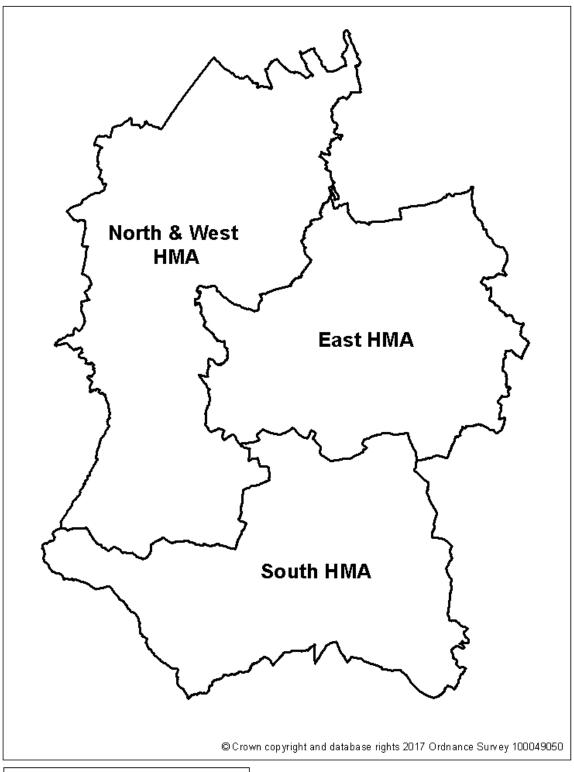
© Wiltshire Council

ISBN: 978-0-86080-599-1

#### Introduction and commentary

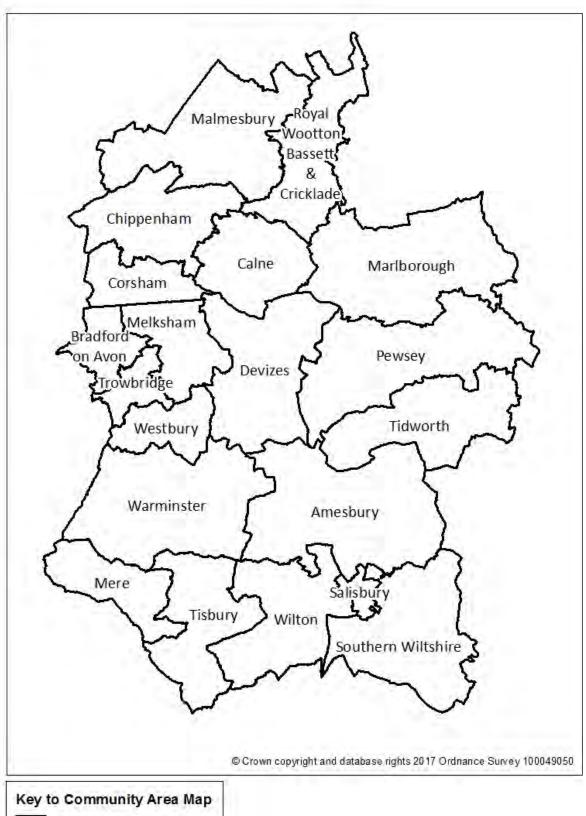
Map of Wiltshire – housing market areas	3
Map of community areas	4
Introduction	5
Commentary	7
Provisions	
Completions and hard and soft commitments as compared to the Wiltshire Core Strategy Housing Requirement	8
Housing completions and hard commitments	
Table 1A - by housing market area - gross	9
Table 1B - by housing market area - losses	10
Table 1C - by housing market area - net	11
Table 2A - by community area - gross	12
Table 2B - by community area - losses	15
Table 2C - by community area - net	18
	21
Table 3A - by principal settlement and market town - gross	
Table 3B - by principal settlement and market town - gross  Table 3B - by principal settlement and market town - losses	24
	24 27
Table 3B - by principal settlement and market town - losses	
Table 3B - by principal settlement and market town - losses  Table 3C - by principal settlement and market town - net  Large sites	27
Table 3B - by principal settlement and market town - losses  Table 3C - by principal settlement and market town - net  Large sites  Large sites survey notes  East - large sites tables 4.1 - 4.4 - Devizes, Marlborough, Pewsey and Tidworth  Community Areas  East - site location maps	27
Table 3B - by principal settlement and market town - losses  Table 3C - by principal settlement and market town - net  Large sites  Large sites survey notes  East - large sites tables 4.1 - 4.4 - Devizes, Marlborough, Pewsey and Tidworth Community Areas	30
Table 3B - by principal settlement and market town - losses  Table 3C - by principal settlement and market town - net  Large sites  Large sites survey notes  East - large sites tables 4.1 - 4.4 - Devizes, Marlborough, Pewsey and Tidworth  Community Areas  East - site location maps  North & West - large sites tables 4.5 - 4.14 - Calne, Chippenham, Corsham, Malmesbury and Royal Wootton Bassett & Cricklade, Bradford on Avon, Melksham, Trowbridge, Warminster	30 31 35
Table 3B - by principal settlement and market town - losses  Table 3C - by principal settlement and market town - net  Large sites  Large sites survey notes  East - large sites tables 4.1 - 4.4 - Devizes, Marlborough, Pewsey and Tidworth  Community Areas  East - site location maps  North & West - large sites tables 4.5 - 4.14 - Calne, Chippenham, Corsham, Malmesbury and Royal Wootton Bassett & Cricklade, Bradford on Avon, Melksham, Trowbridge, Warminster and Westbury Community Areas	30 31 35 37
Table 3B - by principal settlement and market town - losses  Table 3C - by principal settlement and market town - net  Large sites  Large sites survey notes  East - large sites tables 4.1 - 4.4 - Devizes, Marlborough, Pewsey and Tidworth  Community Areas  East - site location maps  North & West - large sites tables 4.5 - 4.14 - Calne, Chippenham, Corsham, Malmesbury and Royal Wootton Bassett & Cricklade, Bradford on Avon, Melksham, Trowbridge, Warminster and Westbury Community Areas  North & West - site location maps  South - large sites tables 4.15 - 4.19 - Amesbury, Mere, Salisbury, Wilton	30 31 35 37 43
Table 3B - by principal settlement and market town - losses  Table 3C - by principal settlement and market town - net  Large sites  Large sites survey notes  East - large sites tables 4.1 - 4.4 - Devizes, Marlborough, Pewsey and Tidworth Community Areas  East - site location maps  North & West - large sites tables 4.5 - 4.14 - Calne, Chippenham, Corsham, Malmesbury and Royal Wootton Bassett & Cricklade, Bradford on Avon, Melksham, Trowbridge, Warminster and Westbury Community Areas  North & West - site location maps  South - large sites tables 4.15 - 4.19 - Amesbury, Mere, Salisbury, Wilton and Southern Wiltshire Community Areas	30 31 35 37 43 50
Table 3B - by principal settlement and market town - losses  Table 3C - by principal settlement and market town - net  Large sites  Large sites survey notes  East - large sites tables 4.1 - 4.4 - Devizes, Marlborough, Pewsey and Tidworth  Community Areas  East - site location maps  North & West - large sites tables 4.5 - 4.14 - Calne, Chippenham, Corsham, Malmesbury and Royal Wootton Bassett & Cricklade, Bradford on Avon, Melksham, Trowbridge, Warminster and Westbury Community Areas  North & West - site location maps  South - large sites tables 4.15 - 4.19 - Amesbury, Mere, Salisbury, Wilton and Southern Wiltshire Community Areas  South - site location maps	30 31 35 37 43 50 53
Table 3B - by principal settlement and market town - losses  Table 3C - by principal settlement and market town - net  Large sites  Large sites  Large sites survey notes  East - large sites tables 4.1 - 4.4 - Devizes, Marlborough, Pewsey and Tidworth Community Areas  East - site location maps  North & West - large sites tables 4.5 - 4.14 - Calne, Chippenham, Corsham, Malmesbury and Royal Wootton Bassett & Cricklade, Bradford on Avon, Melksham, Trowbridge, Warminster and Westbury Community Areas  North & West - site location maps  South - large sites tables 4.15 - 4.19 - Amesbury, Mere, Salisbury, Wilton and Southern Wiltshire Community Areas  South - site location maps  Table 4.20 - replacement dwellings on large sites	30 31 35 37 43 50 53

## Map of Wiltshire – housing market areas





## Map of community areas



Community Area Boundary

### Introduction

This document continues from the series of yearly housing land availability surveys for Wiltshire. This is the ninth such document to be published by Wiltshire Council, as part of its monitoring of policies contained within the development plan.

#### **Policy context**

The base date for this report is 1 April 2017 and the data is presented according to the housing requirements of the Wiltshire Core Strategy.

#### Definition of a home

This report monitors all completions and losses of homes<sup>1</sup>, whether these occur through the conversion of an existing building or are totally new developments. Gypsy and travelling showpeople pitches and nursing home sites, are however, not included in the main body of this document and are presented separately in Tables 5 and 6. To assess the total number of completions, or the outstanding committed sites, the data in Table 5 should be combined with that in the main body of this report. The temporary gypsy and travelling showpeople pitches are not to be included in the total number of completions and are in the table for reference purposes only.

#### Geography

The boundaries of community areas have been established since 2009 and are fundamental to the strategy of the development plan. Data is presented at this level. However, due to the way that the Community Areas have been defined, parts of the continuous urban areas of Salisbury and Trowbridge lie outside their respective community areas. In Tables 4.1 to 4.19 development outside of Trowbridge Community Area but which forms part of the continuous urban area of Trowbridge has been included in the Trowbridge Community Area section. The same applies to Salisbury and will apply to Chippenham where these circumstances occur.

The adopted Wiltshire Core Strategy sets out a settlement framework which differs to that with which previous versions of this report have been aligned. For example, Hilperton was previously included in the figure for Trowbridge in line with the policies of the former Wiltshire and Swindon Structure Plan and the Regional Spatial Strategy. However, in the Wiltshire Core Strategy, Hilperton is now classed as a separate large village.

Consistent with previous monitoring reports, development at the west of Swindon is presented separately.

<sup>&</sup>lt;sup>1</sup>A home is not confined to a C3 dwelling, but includes all self-contained accommodation, including Gypsy and Traveller pitches, self-contained student accommodation, self-contained extra care units, and farm workers accommodation.

**The table on page 8** shows the housing requirement set out in the Wiltshire Core Strategy along with the corresponding completions, hard commitments and soft commitments.

**Tables 1A to 3C** show housing completions (homes built) and hard commitments (under construction or not started) for the housing market areas, the community areas and the strategic settlements within Wiltshire. The data is presented in three tables showing **gross** figures, **losses** and **net** figures.

**Tables 4.1 – 4.19** give details of all large sites (sites of 10 or more dwellings) with planning permission for Wiltshire. The site details within these tables provide the **gross** figures. The large site tables also show soft commitments (local plan allocations and sites subject to completion of a section 106).

**Table 4.20** shows replacement dwellings on large sites.

**Table 5** shows all Gypsy and Travelling Showpeople pitches that have been permitted since April 2006. A gypsy and traveller pitch is assessed as being complete as soon as permission is granted.

**Table 6** shows all nursing homes permitted since April 2012. The table shows the completions and losses by the number of bedrooms.

#### Detailed notes:

- 1. Dwellings are recorded as under construction when foundations have been laid or work has commenced on alterations in the case of changes of use.
- 2. Dwellings are recorded as complete when the dwelling is secure and building work has generally been completed in some instances there may be minor finishing-off work still to be done.
- 3. In terms of completions data, dwelling losses on sites are recorded in the year that the development is started with the new dwellings recorded over the years they are completed.
- 4. In the very occasional event of a site commencing development prior to the granting of planning permission, as an exception to normal practice it is included in the tables throughout this document for reasons of practicality (see large site note 7 for further details).
- 5. Recent changes to permitted development rights allow the conversion from offices to dwellings and agricultural buildings to dwellings, using a prior approval process. Dwellings resulting from this process will be included as completions. Any references in the document to "permission" or "planning permission" include these types of prior approvals.

# Commentary

#### **Dwelling completions**

The Wiltshire Core Strategy sets out the housing requirement for the period 2006 to 2026.

In the **east Wiltshire Housing Market Area (HMA)**, net delivery from 2006 to 2017 has been 10.93% in excess of the annualised requirement in the Wiltshire Core Strategy.

In the **north and west Wiltshire HMA**, net delivery from 2006 to 2017 has been 94.82% of the annualised requirement of the Wiltshire Core Strategy.

In the **south Wiltshire HMA**, net housing delivery from 2006 to 2017 has been 93.91% of the annualised requirement of the Wiltshire Core Strategy.

# Completions and hard and soft commitments as compared to the Adopted Wiltshire Core Strategy Housing Requirement

Net

	Wiltshire Core Strategies	Completions	Hard com	nmitments	Soft com	mitments	Completions
Housing Market Area <sup>1</sup>	requirement 1 April 2006 to 31 March 2026	1 April 2006 to 31 March 2017	Under construction 31 March 2017	Not started 31 March 2017	Authority <sup>2</sup> to grant 31 March 2017	Local <sup>3</sup> plan allocations 31 March 2017	plus hard and soft commitments 31 March 2017
East	5940	3624	245	1461	14	831	6175
North & West	24740	12902	656	7101	624	5,540	26823
South	10420	5382	508	3166	88	1681	10825
West of Swindon <sup>4</sup>	900	622	40	288	0	0	950
Wiltshire	42000	22530	1449	12016	726	8052	44773

<sup>&</sup>lt;sup>1</sup> The Housing Market Areas are defined in the Wiltshire Core Strategy.

<sup>&</sup>lt;sup>2</sup> Resolution to give planning permission subject to completion of a Section 106 legal agreement.

<sup>&</sup>lt;sup>3</sup> This comprises the saved allocations of the Kennet Local Plan, North Wiltshire Local Plan, and the 1st Alteration to the West Wiltshire District Plan as well as those in the Adopted Wiltshire Core Strategy and also including Neighbourhood Plan allocations.

<sup>&</sup>lt;sup>4</sup> Development at the West of Swindon contributes to the specific allowance for development at this location identified within the Wiltshire Core Strategy.

Table 1A - by housing market area - gross

	Type	Size					D١	wellings o	ompleted	1					Dwellings	Gros
Housing market area	of site	of site	2006/ 2007	2007/ 2008	2008/ 2009	2009/ 2010	2010/ 2011	2011/ 2012	2012/ 2013	2013/ 2014	2014/ 2015	2015/ 2016	2016/ 2017	Total 2006/ 2017	under construction 2017	dwelling not starte 2017
East	Brownfield	Small Large	108 260	92 386	105 270	58 144	71 154	40 139	58 72	73 104	60 58	28 57	89 167	782 1811	30 30	148 272
	Greenfield	Small Large	7 2	24 162	22 19	10 59	9 219	7 81	40 30	17 88	25 141	11 96	42 186	214 1083	33 152	68 1036
	Total		377	664	416	271	453	267	200	282	284	192	484	3890	245	152
North & West	Brownfield	Small Large	323 626	421 754	298 462	324 372	236 554	191 314	124 216	157 423	155 352	151 304	189 394	2569 4771	116 204	442 1170
	Greenfield	Small Large	52 411	40 453	41 237	30 228	62 387	44 483	44 664	70 899	91 580	79 389	97 635	650 5366	90 246	26 533
	Total		1412	1668	1038	954	1239	1032	1048	1549	1178	923	1315	13356	656	721
South Wiltshire	Brownfield	Small Large	139 107	161 56	160 107	101 63	108 2	101 98	81 16	72 49	87 106	46 157	118 159	1174 920	48 140	219 46
	Greenfield	Small Large	14 143	26 257	27 227	11 333	19 307	21 246	25 359	33 309	57 313	24 319	47 483	304 3296	33 287	87 248
	Total		403	500	521	508	436	466	481	463	563	546	807	5694	508	3254
Wiltshire	Brownfield	Small Large	570 993	674 1196	563 839	483 579	415 710	332 551	263 304	302 576	302 516	225 518	396 720	4525 7502	194 374	809 1900
	Greenfield	Small Large	73 556	90 872	90 483	51 620	90 913	72 810	109 1053	120 1296	173 1034	114 804	186 1304	1168 9745	156 685	42 885
	Total		2192	2832	1975	1733	2128	1765	1729	2294	2025	1661	2606	22940	1409	1199

Table 1B - by housing market area - losses

	Type	Size						Dwellin	gs lost						Potentia
Housing market area	of site	of site	2006/ 2007	2007/ 2008	2008/ 2009	2009/ 2010	2010/ 2011	2011/ 2012	2012/ 2013	2013/ 2014	2014/ 2015	2015/ 2016	2016/ 2017	Total 2006/ 2017	losses on site not starter 2017
East	Brownfield	Small Large	13 29	31 34	13 0	23 0	15 0	19 0	14 2	16 3	9 8	15 0	13 0	181 76	6
	Greenfield	Small Large	0 0	2 0	1 0	1 0	0 1	0	1 0	3 0	0	0	0	8 1	
	Total		42	67	14	24	16	19	17	22	17	15	13	266	6
North & West	Brownfield	Small Large	40 3	62 2	50 6	32 2	21 2	30 0	30 1	35 2	45 7	20 0	36 12	401 37	10-
	Greenfield	Small Large	3 1	0 1	1 0	1 0	0	0	1	1	2	2	1	12 4	
	Total		47	65	57	35	23	30	32	38	56	22	49	454	11:
South	Brownfield	Small Large	30 2	37 5	30 6	22 2	37 0	20 1	25 0	27 7	19 0	24 0	13 0	284 23	83
	Greenfield	Small Large	0	2	1	0	1	0	0	1	0	0	0	5 0	:
	Total		32	44	37	24	38	21	25	35	19	24	13	312	88
Wiltshire	Brownfield	Small Large	83 34	130 41	93 12	77 4	73 2	69 1	69 3	78 12	73 15	59 0	62 12	866 136	24
	Greenfield	Small Large	3 1	4 1	3 0	2	1 1	0	2	5 0	2	2	1	25 5	
	Total		121	176	108	83	77	70	74	95	92	61	75	1032	26

Table 1C - by housing market area - net

	Type	Size					N	et dwellin	gs gained	<u> </u>					Dwellings	Ne
Housing market area	of site	of site	2006/ 2007	2007/ 2008	2008/ 2009	2009/ 2010	2010/ 2011	2011/ 2012	2012/ 2013	2013/ 2014	2014/ 2015	2015/ 2016	2016/ 2017	Total 2006/ 2017	under construction 2017	dwelling not starte 201
East	Brownfield	Small Large	95 231	61 352	92 270	35 144	56 154	21 139	44 70	57 101	51 50	13 57	76 167	601 1735	30 30	8i 27
	Greenfield	Small Large	7 2	22 162	21 19	9 59	9 218	7 81	39 30	14 88	25 141	11 96	42 186	206 1082	33 152	6° 103
	Total		335	597	402	247	437	248	183	260	267	177	471	3624	245	146
North & West	Brownfield	Small Large	283 623	359 752	248 456	292 370	215 552	161 314	94 215	122 421	110 345	131 304	153 382	2168 4734	116 204	33i 116
	Greenfield	Small Large	49 410	40 452	40 237	29 228	62 387	44 483	43 664	69 899	89 578	77 389	96 635	638 5362	90 246	26 533
	Total		1365	1603	981	919	1216	1002	1016	1511	1122	901	1266	12902	656	710
South	Brownfield	Small Large	109 105	124 51	130 101	79 61	71 2	81 97	56 16	45 42	68 106	22 157	105 159	890 897	48 140	13 45
	Greenfield	Small Large	14 143	24 257	26 227	11 333	18 307	21 246	25 359	32 309	57 313	24 319	47 483	299 3296	33 287	89 248
	Total		371	456	484	484	398	445	456	428	544	522	794	5382	508	316
Wiltshire	Brownfield	Small Large	487 959	544 1155	470 827	406 575	342 708	263 550	194 301	224 564	229 501	166 518	334 708	3659 7366	194 374	56: 189:
	Greenfield	Small Large	70 555	86 871	87 483	49 620	89 912	72 810	107 1053	115 1296	171 1032	112 804	185 1304	1143 9740	156 685	41: 885
	Total		2071	2656	1867	1650	2051	1695	1655	2199	1933	1600	2531	21908	1409	1172

Table 2A - by community area - gross

	Type	Size					D۱	wellings o	omplete	d					Dwellings	Gross
	of	of												Total	under	dwelling
Community area	site	site	2006/ 2007	2007/ 2008	2008/ 2009	2009/ 2010	2010/ 2011	2011/ 2012	2012/ 2013	2013/ 2014	2014/ 2015	2015/ 2016	2016/ 2017	2006/ 2017	construction 2017	not started
Amesbury	Brownfield	Small	27	39	25	14	21	16	13	18	24	8	17	222	11	24
		Large	12	13	0	0	0	11	0	4	0	62	21	123	0	12
	Greenfield	Small Large	7 107	11 154	2 133	4 144	9 52	8 113	6 194	19 16	17 69	5 82	18 158	106 1222	9 86	768
	Total		153	217	160	162	82	148	213	57	110	157	214	1673	106	824
Bradford on Avon	Brownfield	Small Large	21 23	16 33	9	17 0	24 98	15 49	11 31	23 26	31 10	29 2	14 0	210 281	11 1	17 (
	Greenfield	Small Large	0 79	3 117	1 14	0 76	2 25	0	0 16	0 10	2	11 8	11 0	30 345	6 37	14 161
	Total		123	169	33	93	149	64	58	59	43	50	25	866	55	192
Calne	Brownfield	Small Large	13 0	27 24	19 0	30 16	10 0	8	6 0	7 17	11 46	2 39	11 0	144 142	8 12	27 46
	Greenfield	Small Large	3 126	6 141	11 52	5 12	0	4 71	3 88	11 146	11 59	2	1 125	57 823	4 84	14 751
	Total		142	198	82	63	13	83	97	181	127	43	137	1166	108	838
Chippenham	Brownfield	Small Large	73 153	82 194	40 164	45 69	27 34	52 52	14 14	20 30	11 58	21 61	26 51	411 880	33 25	79 412
	Greenfield	Small	9 13	6 16	6 20	10 10	12 11	2	5 0	15 75	14 11	16 73	18 46	113 275	10 16	34 811
	Total	Large	248	298	230	134	84	106	33	140	94	171	141	1679	84	1336
Corsham	Brownfield	Small	34 307	25 82	23 25	11 0	24 0	20 57	9 18	17 31	11 29	7 88	27 27	208 664	9	27 426
	Greenfield	Large Small	5	6	23	1	3	3	2	0	1	7	4	34	7	420
		Large	0	0	0	0	0	0	0	0	0	0	3	3	27	1442
	Total		346	113	50	12	27	80	29	48	41	102	61	909	65	1899
Devizes	Brownfield	Small Large	55 162	43 198	29 132	20 91	15 105	5 43	15 23	23 71	25 28	8 9	35 97	273 959	3	35 129
	Greenfield	Small Large	1 2	13 131	17 18	5 52	7 197	0 70	7 29	5 0	15 4	3 14	15 11	88 528	14 25	26 356
	Total		220	385	196	168	324	118	74	99	72	34	158	1848	42	546
Malmesbury	Brownfield	Small Large	36 14	46 125	50 110	37 62	29 60	22 23	7 19	7 35	13 0	19 0	18 92	284 540	11 26	49 52
	Greenfield	Small Large	17 1	9 24	11 2	2	5 3	15 2	9 1	8	15 21	15 0	10 56	116 113	7 35	47 160
	Total		68	204	173	104	97	62	36	50	49	34	176	1053	79	308
Marlborough	Brownfield	Small Large	21 15	16 23	35 20	11 53	27 49	18 96	11 34	14 0	9	0 0	31 33	193 323	18 28	46 61
	Greenfield	Small Large	6	9	2	0	1 22	2	2	5 0	1 15	0	18 10	46 49	8	25 224
	Total	Ü	42	48	57	66	99	116	47	19	25	0	92	611	54	356

	Type	Size					D۱	wellings o	complete	d					Dwellings	Gross
	of	of												Total	under	dwellings
Community area	site	site	2006/ 2007	2007/ 2008	2008/ 2009	2009/ 2010	2010/ 2011	2011/ 2012	2012/ 2013	2013/ 2014	2014/ 2015	2015/ 2016	2016/ 2017	2006/ 2017	construction 2017	not started
Melksham	Brownfield	Small Large	26 56	45 131	17 1	28 16	20 0	13 0	8 47	17 4	13 0	10 0	15 136	212 391	2 65	27 134
	Greenfield	Small	1	5	0	7	4	5	7	8	11	2	11	61	6	28
	Greeniicia	Large	8	0	0	9	156	191	205	224	80	16	32	921	0	809
	Total		91	181	18	60	180	209	267	253	104	28	194	1585	73	998
Mere	Brownfield	Small Large	11 0	4 0	14 2	3 9	6 2	13 0	7 0	5 0	6 0	1 0	1 0	71 13	0	12 134
	Greenfield	Small Large	0 17	6 30	3 9	1	0 5	1 9	4 0	3	4 0	0	8	30 70	4 0	7
	Total		28	40	28	13	13	23	11	8	10	1	9	184	4	153
Pewsey	Brownfield	Small	12	18	22	10	19	16	9	29	24	10	19	188	7	54
		Large	13	83	54	0	0	0	0	17	4	2	9	182	2	(
	Greenfield	Small Large	0	1 21	3 1	1 0	1 0	3 11	15 1	4 20	6 23	7 0	8 16	49 93	7 37	10 54
	Total		25	123	80	11	20	30	25	70	57	19	52	512	53	118
Royal Wootton Bassett &	Brownfield	Small Large	38 26	53 0	17 20	17 80	26 92	13 71	9 42	15 86	11 105	16 71	9 16	224 609	9	59 15
Cricklade	Greenfield	Small Large	13 0	3 0	4 0	2	5 22	7 77	10 99	9 145	9 258	7 180	4 259	73 1040	11 51	40 492
	Total		77	56	41	99	145	168	160	255	383	274	288	1946	74	606
Salisbury	Brownfield	Small Large	46 55	48 17	54 55	22 29	27 0	31 87	32 2	30 45	38 70	17 13	48 12	393 385	22 118	85 166
	Greenfield	Small Large	0	0	0	1 20	0 120	2 7	1	1 143	4 123	6 186	7 134	22 733	0 107	7 1183
	Total		101	65	109	72	147	127	35	219	235	222	201	1533	247	1441
Southern Wiltshire	Brownfield	Small Large	37 0	32 0	36 5	36 9	28 0	26 0	9 13	11 0	7 6	17 0	27 0	266 33	10 0	51 17
	Greenfield	Small Large	1 19	4 61	11 71	2 164	7 130	9 117	9 144	3 114	19 102	9 33	7 191	81 1146	8 94	3 <sup>2</sup> 536
	Total		57	97	123	211	165	152	175	128	134	59	225	1526	112	638
Tidworth	Brownfield	Small Large	20 70	15 82	19 64	17 0	10 0	1	23 15	7 16	2 26	10 46	4 28	128 347	2	13 82
	Greenfield	Small Large	0	1 10	0	4 5	0	2	16 0	3 68	3 99	1 82	1 149	31 413	4 90	402
	Total		90	108	83	26	10	3	54	94	130	139	182	919	96	504
Tisbury	Brownfield	Small Large	10 1	26 0	13 14	9	14 0	6	14 0	4	6	3	8	113 15	1 0	36
	Greenfield	Small Large	3	0 12	1 2	2	3	0	3 21	3 36	6 19	1 18	4	26 113	1 0	12
	Total	J.	14	38	30	16	17	6	38	43	31	22	12	267	2	48
Trowbridge	Brownfield	Small Large	25 24	73 58	74 59	78 87	30 191	34 50	32 28	29 121	19 56	16 18	36 26	446 718	23 40	81
	Greenfield	Small Large	1 98	2 114	0 85	0 48	16 106	5 88	3 234	9 337	7 305	4 214	6 173	53 1802	17 20	28 80
	Total	Luigo	30	114	0.0	70	100	00	204	331	505	£17	173	1002	20	80

	Туре	Size					Dv	wellings o	omplete	d					Dwellings	Gross
	of	of												Total	under	dwellings
Community area	site	site	2006/ 2007	2007/ 2008	2008/ 2009	2009/ 2010	2010/ 2011	2011/ 2012	2012/ 2013	2013/ 2014	2014/ 2015	2015/ 2016	2016/ 2017	2006/ 2017	construction 2017	not started 2017
Warminster	Brownfield	Small Large	42 20	33 19	28 5	36 16	37 39	9	25 0	19 33	23 1	21 0	13 24	286 157	9 10	53 0
	Greenfield	Small Large	2	0 10	4 0	1 19	12 83	2 52	4 45	6 0	8 6	15 16	17 0	71 231	13 0	43 203
	Total		64	62	37	72	171	63	74	58	38	52	54	745	32	299
Westbury	Brownfield	Small Large	15 3	21 88	21 69	25 26	9 40	5 12	3 17	3 40	12 47	10 25	20 22	144 389	1 0	23 85
	Greenfield	Small Large	1 86	0 31	2 64	2 51	3	1 59	1 24	4 5	13 5	0 13	15 97	42 435	9 16	14 714
	Total		105	140	156	104	52	77	45	52	77	48	154	1010	26	836
Wilton	Brownfield	Small Large	8 39	12 26	18 31	17 16	12 0	9	6 1	4 0	6 30	0 82	17 126	109 351	4 22	11 132
	Greenfield	Small Large	3 0	5 0	10 12	1 0	0 0	1 0	2	4 0	7 0	3 0	3	39 12	11 0	7 0
	Total		50	43	71	34	12	10	9	8	43	85	146	511	37	150
Wiltshire	Brownfield	Small Large	570 993	674 1196	563 839	483 579	415 710	332 551	263 304	302 576	302 516	225 518	396 720	4525 7502	194 374	809 1903
	Greenfield	Small Large	73 556	90 872	90 483	51 620	90 935	72 867	109 1101	120 1339	173 1199	114 935	186 1460	1168 10367	156 725	421 9146
	Total		2192	2832	1975	1733	2150	1822	1777	2337	2190	1792	2762	23562	1449	12279

Table 2B - by community area - losses

	Type	Size						Dwelling	s Lost						Potential	FULL
	of	of												Total	losses on sites	
Community area	site	site	2006/ 2007	2007/ 2008	2008/ 2009	2009/ 2010	2010/ 2011	2011/ 2012	2012/ 2013	2013/ 2014	2014/ 2015	2015/ 2016	2016/ 2017	2006/ 2017	not started 2017	
Amesbury	Brownfield	Small	4	2	6	2	10	2	7	6	4	2	2	47	14	12
		Large	2	0	0	1	0	0	0	0	0	0	0	3	0	0
	Greenfield	Small Large	0	0	0	0	0	0	0	0	0	0	0	1	0	0
	Total		6	3	6	3	10	2	7	6	4	2	2	51	14	12
Bradford on Avon	Brownfield	Small Large	3 1	2 0	2 0	1 0	3 0	5 0	4 0	6 0	4 0	1 0	7 0	38 1	7 0	7 0
	Greenfield	Small Large	0	0	0	0	0	0	0	0	0 2	0	0	0 2	1 0	1 0
	Total		4	2	2	1	3	5	4	6	6	1	7	41	8	8
Calne	Brownfield	Small Large	3	4	4	0	1	2	4 0	4	0	0	1 5	23 11	7 0	7 0
	Greenfield	Small Large	0	0	1	0	0	0	1	0	0	0	0	2	0	0
	Total		3	4	11	0	1	2	5	4	0	0	6	36	7	7
Chippenham	Brownfield	Small Large	10 0	2	7 0	1	1	3	1	2	5 5	8	3	43 10	22 0	22 0
	Greenfield	Small	0	0	0	0	0	0	0	0	0	0	0	0	0	0
	Total	Large	10	3	7	1	1	3	1	4	10	8	6	54	22	22
Corsham	Brownfield	Small	2	4	4	2	2	0	1	4	1	2	4	26	4	4
		Large	0	1	0	0	0	0	0	0	0	0	0	1	0	0
	Greenfield	Small Large	0	0	0	0	0	0	0	0	0	0	0	0	0 0	0
	Total		2	5	4	2	2	0	1	4	1	2	4	27	4	4
Devizes	Brownfield	Small Large	5 0	11 0	3 0	3 0	0	7 0	5 0	5 0	2	3 0	2	46 0	8 1	8
	Greenfield	Small Large	0	1	1	1	0	0	1	0	0	0	0	4	0	0
	Total		5	12	4	4	0	7	6	5	2	3	2	50	9	9
Malmesbury	Brownfield	Small Large	8	20 0	4	5 0	7 0	7 0	1	4	15 0	2	2	75 2	22 0	20 0
	Greenfield	Small Large	2	0	0	0	0	0	0	0	0	0	0	2	3	3
	Total	•	11	20	4	5	7	7	1	4	15	2	4	80	25	23
Marlborough	Brownfield	Small Large	2	8	5 0	5 0	6	3	4	5 0	5 8	1	5 0	49 8	19 0	19 0
	Greenfield	Small Large	0	0	0	0	0	0	0	0	0	0	0	0	1 0	1
	Total	30	2	8	5	5	6	3	4	5	13	1	5	57	20	20

	Туре	Size						Dwelling	s Lost						Potential	FULL
Community area	of site	of site	2006/	2007/	2008/	2009/	2010/	2011/	2012/	2013/	2014/	2015/	2016/	Total 2006/	losses on sites not started	
			2007	2008	2009	2010	2011	2012	2013	2014	2015	2016	2017	2017	2017	
Melksham	Brownfield	Small Large	2	6 1	3 0	6 0	0 0	4 0	2	1 0	7 0	2	3 2	36 3	12 1	12 1
	Greenfield	Small Large	0	0	0	0	0	0	0	0	0 0	0 0	0	0	1 0	1
	Total		2	7	3	6	0	4	2	1	7	2	5	39	14	14
Mere	Brownfield	Small Large	1 0	2 0	2 0	3 0	0	5 0	1 0	2 0	2 0	1 0	0	19 0	2	2
	Greenfield	Small Large	0	0	0	0	0	0	0	0	0	0	0	0	1 0	1
	Total		1	2	2	3	0	5	1	2	2	1	0	19	4	4
Pewsey	Brownfield	Small Large	2 0	7 34	5 0	8	7 0	6 0	3 2	3 1	2	8	4 0	55 37	29 0	29 0
	Greenfield	Small Large	0	1	0	0	0 1	0	0	2	0	0	0	3	0 1	0
	Total		2	42	5	8	8	6	5	6	2	8	4	96	30	29
Royal Wootton	Brownfield	Small Large	4 0	3 0	4 0	2	1 0	4 0	4 0	4 0	4 1	0 0	5 0	35 3	14 1	14 1
Bassett & Cricklade	Greenfield	Small Large	1	0	0	1	0	0	0	0	2	2	0	6	0 0	0
	Total		5	3	4	5	1	4	4	4	7	2	5	44	15	15
Salisbury	Brownfield	Small Large	11 0	14 5	4 0	5 1	7 0	3	6	6 5	3	12 0	6	77 11	13 3	13 3
	Greenfield	Small Large	0	0	0	0	0	0	0	0	0	0	0	0	0	0
	Total		11	19	4	6	7	3	6	11	3	12	6	88	16	16
Southern Wiltshire	Brownfield	Small Large	10 0	13 0	8 2	5 0	12 0	8	6	7 2	3	5 0	3	80 5	25 0	25 0
	Greenfield	Small Large	0	1	1	0	1	0	0	0	0	0	0	3	0	0
	Total	J	10	14	11	5	13	9	6	9	3	5	3	88	25	25
Tidworth	Brownfield	Small Large	4 29	5 0	0	7 0	2	3	2	3 2	0	3	2	31 31	4 0	4
	Greenfield	Small Large	0	0	0	0	0	0	0	1	0	0	0	1	0	0
	Total	Large	33	5	0	7	2	3	2	6	0	3	2	63	4	4
Tisbury	Brownfield	Small	3	2	6	3	6	0	5 0	2	5 0	4	1	37 0	21 0	21 0
	Greenfield	Large Small	0	0	0	0	0	0	0	0	0	0	0	0	1	1
	T-4-1	Large	0	0	0	0	0	0	0	0	0	0	0	0	0	0
Trowbridge	Total Brownfield	Small	3 7	12	14	3	6	0	5 8	2	5 2	2	1	37 69	22 8	22
owbiidge	Diowillield	Large	1	0	0	0	2	0	1	0	0	0	0	4	1	1
	Greenfield	Small Large	0	0	0	0	0	0	0	0	0 0	0	0	0	0	0
	Total		8	12	14	8	6	2	9	5	2	2	5	73	9	9

	Type	Size						Dwelling	gs Lost						Potential	FULL
	of	of												Total	losses on sites	
Community area	site	site	2006/ 2007	2007/ 2008	2008/ 2009	2009/ 2010	2010/ 2011	2011/ 2012	2012/ 2013	2013/ 2014	2014/ 2015	2015/ 2016	2016/ 2017	2006/ 2017	not started 2017	
Warminster	Brownfield	Small Large	1	5 0	6	6	2	2	3	5 0	4	2	3	39 1	4	3
	Greenfield	Small Large	0	0	0	0	0	0	0	0	0	0	1	1	0	0
	Total		1	5	6	6	2	2	3	5	5	2	4	41	4	3
Westbury	Brownfield	Small Large	0 1	4 0	2	1 0	0	1 0	2	0	3 0	1 0	3 0	17 1	4 0	4 0
	Greenfield	Small Large	0 0	0	0	0	0	0	0	1	0	0	0	1 0	0 0	0
	Total		1	4	2	1	0	1	2	1	3	1	3	19	4	4
Wilton	Brownfield	Small Large	1 0	4 0	4 4	4 0	2	2	0	4 0	2	0	1	24 4	7 0	7 0
	Greenfield	Small Large	0	0	0	0	0	0	0	1	0	0	0	1	0	0
	Total		1	4	8	4	2	2	0	5	2	0	1	29	7	7
Wiltshire	Brownfield	Small Large	83 34	130 41	93 12	77 4	73 2	69 1	69 3	78 12	73 15	59 0	62 12	866 136	246 8	241 8
	Greenfield	Small Large	3 1	4 1	3	2	1	0	2	5 0	2	2	1 0	25 5	8 1	8
	Total		121	176	108	83	77	70	74	95	92	61	75	1,032	263	257

Table 2C - by community area - net

	Type	Size					Ne	et dwellin	gs gaine	d					Dwellings	Net
	of	of												Total	under	dwellings
Community area	site	site	2006/ 2007	2007/ 2008	2008/ 2009	2009/ 2010	2010/ 2011	2011/ 2012	2012/ 2013	2013/ 2014	2014/ 2015	2015/ 2016	2016/ 2017	2006/ 2017	construction 2017	not started 2017
Amesbury	Brownfield	Small Large	23 10	37 13	19 0	12 -1	11 0	14 11	6	12 4	20	6 62	15 21	175 120	11 0	10 12
	Greenfield		7	10	2		9	8	6			5			9	
	Greenileid	Small Large	107	154	133	4 144	52	113	194	19 16	17 69	82	18 158	105 1222	86	20 768
	Total		147	214	154	159	72	146	206	51	106	155	212	1622	106	810
Bradford on Avon	Brownfield	Small Large	18 22	14 33	7 9	16 0	21 98	10 49	7 31	17 26	27 10	28 2	7 0	172 280	11 1	10 0
	Greenfield	Small Large	0 79	3 117	1 14	0 76	2 25	0	0 16	0 10	2 -2	11 8	11 0	30 343	6 37	13 161
	Total		119	167	31	92	146	59	54	53	37	49	18	825	55	184
Calne	Brownfield	Small Large	10 0	23 24	15 -6	30 16	9	6 0	2	3 17	11 46	2 39	10 -5	121 131	8 12	20 46
	Greenfield	Small Large	3 126	6 141	10 52	5 12	0	4 71	2 88	11 146	11 59	2	1 125	55 823	4 84	14 751
	Total		139	194	71	63	12	81	92	177	127	43	131	1130	108	831
Chippenham	Brownfield	Small Large	63 153	80 194	33 164	44 69	26 34	49 52	13 14	18 28	6 53	13 61	23 48	368 870	33 25	57 412
	Greenfield	Small Large	9 13	6 15	6 20	10 10	12 11	2	5 0	15 75	14 11	16 73	18 46	113 274	10 16	34 811
	Total	9-	238	295	223	133	83	103	32	136	84	163	135	1625	84	1314
Corsham	Brownfield	Small Large	32 307	21 81	19 25	9	22 0	20 57	8 18	13 31	10 29	5 88	23 27	182 663	9 22	23 426
	Greenfield	Small	5	6	2	1	3	3	2	0	1	7	4	34	7	4
	Total	Large	344	108	0 46	10	0 25	0	28	0	0 40	100	3 57	3 882	27 65	1442 1895
Devizes	Brownfield	Small	50	32	26	17	15	-2	10	18	23	5	33	227	3	27
		Large	162	198	132	91	105	43	23	71	28	9	97	959	0	128
	Greenfield	Small Large	1	12 131	16 18	4 52	7 197	0 70	6 29	5 0	15 4	3 14	15 11	84 528	14 25	26 356
	Total		215	373	192	164	324	111	68	94	70	31	156	1798	42	537
Malmesbury	Brownfield	Small Large	28 14	26 125	46 110	32 62	22 60	15 23	6 19	3 35	-2 0	17 0	16 90	209 538	11 26	27 52
	Greenfield	Small Large	15 0	9 24	11 2	2	5 3	15 2	9 1	8	15 21	15 0	10 56	114 112	7 35	44 160
	Total		57	184	169	99	90	55	35	46	34	32	172	973	79	283
Marlborough	Brownfield	Small Large	19 15	8 23	30 20	6 53	21 49	15 96	7 34	9	4 -8	-1 0	26 33	144 315	18 28	27 61
	Greenfield	Small Large	6	9	2	0 2	1 22	2	2	5 0	1 15	0	18 10	46 49	8	24 224
	Total	9-	40	40	52	61	93	113	43	14	12	-1	87	554	54	336

	Туре	Size					N	et dwellin	gs gaine	d					Dwellings	Net
	of	of												Total	under	dwellings
Community area	site	site	2006/ 2007	2007/ 2008	2008/ 2009	2009/ 2010	2010/ 2011	2011/ 2012	2012/ 2013	2013/ 2014	2014/ 2015	2015/ 2016	2016/ 2017	2006/ 2017	construction 2017	not started 2017
Melksham	Brownfield	Small Large	24 56	39 130	14 1	22 16	20	9	6 47	16 4	6	8	12 134	176 388	2 65	15 133
	Greenfield	Small	1	5	0	7	4	5	7	8	11	2	11	61	6	27
	Orcomicia	Large	8	0	0	9	156	191	205	224	80	16	32	921	0	809
	Total		89	174	15	54	180	205	265	252	97	26	189	1546	73	984
Mere	Brownfield	Small Large	10 0	2 0	12 2	0 9	6 2	8	6 0	3 0	4 0	0	1 0	52 13	0	10 133
	Greenfield	Small Large	0 17	6 30	3 9	1 0	0 5	1 9	4 0	3	4 0	0 0	8	30 70	4 0	6
	Total		27	38	26	10	13	18	10	6	8	0	9	165	4	149
Pewsey	Brownfield	Small Large	10 13	11 49	17 54	2	12 0	10 0	6 -2	26 16	22 4	2	15 9	133 145	7 2	25 0
	Greenfield	Small	0	0	3	1	1	3	15	2	6	7	8	46	7	10
		Large	0	21	1	0	-1	11	1	20	23	0	16	92	37	53
	Total		23	81	75	3	12	24	20	64	55	11	48	416	53	88
Royal Wootton Bassett &	Brownfield	Small Large	34 26	50 0	13 20	15 78	25 92	9 71	5 42	11 86	7 104	16 71	4 16	189 606	9	45 14
Cricklade	Greenfield	Small Large	12 0	3 0	4 0	1 0	5 22	7 77	10 99	9 145	7 258	5 180	4 259	67 1040	11 51	40 492
	Total		72	53	37	94	144	164	156	251	376	272	283	1902	74	591
Salisbury	Brownfield	Small Large	35 55	34 12	50 55	17 28	20 0	28 87	26 2	24 40	35 70	5 13	42 12	316 374	22 118	72 163
	Greenfield	Small Large	0	0	0	1 20	0 120	2	1	1 143	4 123	6 186	7 134	22 733	0 107	7 1183
	Total	Ü	90	46	105	66	140	124	29	208	232	210	195	1445	247	1425
Southern Wiltshire	Brownfield	Small Large	27 0	19 0	28 3	31 9	16 0	18 -1	3 13	4 -2	4	12 0	24 0	186 28	10 0	26 17
	Greenfield	Small	1	3	10	2	6	9	9	3	19	9	7	78	8	34
		Large	19	61	71	164	130	117	144	114	102	33	191	1146	94	536
	Total		47	83	112	206	152	143	169	119	131	54	222	1438	112	613
Tidworth	Brownfield	Small Large	16 41	10 82	19 64	10 0	8	-2 0	21 15	4 14	2 26	7 46	2 28	97 316	2	9 82
	Greenfield	Small Large	0	1 10	0	4 5	0	2	16 0	2 68	3 99	1 82	1 149	30 413	4 90	7 402
	Total		57	103	83	19	8	0	52	88	130	136	180	856	96	500
Tisbury	Brownfield	Small Large	7	24 0	7 14	6	8	6	9	2	1	-1 0	7 0	76 15	1 0	15 0
	Greenfield	Small Large	3	0 12	1 2	2	3	0	3 21	3 36	6 19	1 18	4	26 113	1 0	11
	Total	<b>3</b>	11	36	24	13	11	6	33	41	26	18	11	230	2	26
Trowbridge	Brownfield	Small Large	18 23	61 58	60 59	70 87	26 189	32 50	24 27	24 121	17 56	14 18	31 26	377 714	23 40	73 -1
	Greenfield	Small	1	2	0	0	169	50	3	9	7	4	6	53	17	-1
		Large	98	114	85	48	106	88	234	337	305	214	173	1802	20	80
	Total		140	235	204	205	337	175	288	491	385	250	236	2946	100	180

	Туре	Size					Ne	et dwellin	gs gaine	d					Dwellings	Net
	of	of												Total	under	dwellings
Community area	site	site	2006/ 2007	2007/ 2008	2008/ 2009	2009/ 2010	2010 2011	2011/ 2012	2012/ 2013	2013/ 2014	2014/ 2015	2015/ 2016	2016/ 2017	2006/ 2017	construction 2017	not started 2017
Warminster	Brownfield	Small Large	41 20	28 19	22 5	30 16	35 39	7 0	22 0	14 33	19 0	19 0	10 24	247 156	9 10	49 0
	Greenfield	Small Large	2	0 10	4 0	1 19	12 83	2 52	4 45	6 0	8 6	15 16	16 0	70 231	13 0	43 203
	Total		63	57	31	66	169	61	71	53	33	50	50	704	32	295
Westbury	Brownfield	Small Large	15 2	17 88	19 69	24 26	9 40	4 12	1 17	3 40	9 47	9 25	17 22	127 388	1 0	19 85
	Greenfield	Small Large	1 86	0 31	2 64	2 51	3	1 59	1 24	3 5	13 5	0 13	15 97	41 435	9 16	14 714
	Total		104	136	154	103	52	76	43	51	74	47	151	991	26	832
Wilton	Brownfield	Small Large	7 39	8 26	14 27	13 16	10 0	7 0	6 1	0	4 30	0 82	16 126	85 347	4 22	4 132
	Greenfield	Small Large	3 0	5 0	10 12	1	0 0	1	2	3	7 0	3 0	3	38 12	11 0	7 0
	Total		49	39	63	30	10	8	9	3	41	85	145	482	37	143
Wiltshire	Brownfield	Small Large	487 959	544 1155	470 827	406 575	342 708	263 550	194 301	224 564	229 501	166 518	334 708	3659 7366	194 374	563 1895
	Greenfield	Small Large	70 555	86 871	87 483	49 620	89 934	72 867	107 1101	115 1339	171 1197	112 935	185 1460	1143 10362	156 725	413 9145
	Total		2071	2656	1867	1650	2073	1752	1703	2242	2098	1731	2687	22530	1449	12016

Table 3A - by principal settlement, market town and local service centre - gross

	Type	Size					D۱	vellings o	complete	d					Dwellings	Gross
	of	of												Total	under	dwelling
Urban area	site	site	2006/	2007/	2008/	2009/	2010/	2011/	2012/	2013/	2014/	2015/	2016/	2006/	construction	not starte
			2007	2008	2009	2010	2011	2012	2013	2014	2015	2016	2017	2017	2017	201
Principal settlements	1															
Chippenham	Brownfield	Small	62	73	21	37	23	44	9	19	7	15	16	326	24	5
		Large	153	179	157	68	34	39	14	13	0	61	35	753	25	41
	Greenfield	Small	0	0	4	0	0	1	1	8	7	6	5	32	1	1
		Large	13	0	20	10	11	0	0	0	11	42	42	149	16	181
	Total		228	252	202	115	68	84	24	40	25	124	98	1260	66	229
Salisbury	Brownfield	Small	49	48	59	27	29	31	32	31	38	17	50	411	22	8
		Large	94	17	55	29	0	87	15	45	70	13	12	437	118	166
	Greenfield	Small	0	0	2	1	0	3	1	1	4	6	7	25	0	1
		Large	19	61	71	174	219	115	144	257	218	219	293	1790	76	515
	Total		162	126	187	231	248	236	192	334	330	255	362	2663	216	777
Wilton <sup>1</sup>	Brownfield	Small	5	1	11	8	5	4	0	1	2	0	4	41	3	
		Large	0	16	31	0	0	0	0	0	30	82	126	285	22	132
	Greenfield	Small	0	0	0	0	0	0	0	0	0	0	1	1	1	(
		Large	0	0	0	0	0	0	0	0	0	0	0	0	0	(
	Total		5	17	42	8	5	4	0	1	32	82	131	327	26	137
Trowbridge <sup>2</sup>	Brownfield	Small	17	71	58	62	23	32	27	23	19	20	34	386	22	7:
		Large	24	58	59	87	187	18	8	121	56	18	26	662	40	(
	Greenfield	Small	0	0	0	0	16	4	3	7	5	3	2	40	13	22
		Large	177	213	94	114	123	87	234	337	305	214	173	2071	20	80
	Total		218	342	211	263	349	141	272	488	385	255	235	3159	95	175
West of	Brownfield	Small	0	0	0	0	0	0	0	0	0	0	0	0	0	(
Swindon		Large	0	0	0	0	0	0	0	0	0	0	0	0	0	(
	Greenfield	Small	0	0	0	0	0	0	0	0	0	0	0	0	0	(
		Large	0	0	0	0	22	57	48	43	165	131	156	622	40	288
	Total		0	0	0	0	22	57	48	43	165	131	156	622	40	288

in the Core strategy nousing humbers have been presented for Sailsbury and willron together, almough willron does not form pair or the Principal Settlement. The two settlements have been presented separately to allow them to be aggregated accordingly

Development at Trowbridge includes planned development that falls within the parish of Hilperton associated with the growth of the principle settlement. Hilperton village is defined as a separate settlement and development at the village is counted separately.

Market towns																
Amesbury	Brownfield	Small	8	10	9	8	8	7	5	10	9	8	15	97	5	8
Bulford &		Large	0	13	0	0	0	11	0	4	0	49	21	98	0	12
Durrington																
	Greenfield	Small	4	0	0	4	3	8	1	9	10	3	12	54	1	3
		Large	107	154	133	144	52	113	194	16	69	81	158	1221	86	724
	Total		119	177	142	156	63	139	200	39	88	141	206	1470	92	747
Bradford on	Brownfield	Small	13	4	8	13	13	6	2	18	20	17	9	123	8	9
Avon		Large	13	8	9	0	98	49	31	26	10	2	0	246	1	0
	Greenfield	Small	0	0	0	0	0	0	0	0	1	7	7	15	2	1
		Large	0	0	0	0	0	0	4	10	0	8	0	22	37	161
	Total		26	12	17	13	111	55	37	54	31	34	16	406	48	171
Calne	Brownfield	Small	10	24	17	28	9	7	6	5	4	2	3	115	7	15
		Large	0	24	0	16	0	0	0	17	46	39	0	142	12	0
	Greenfield	Small	0	4	6	4	0	0	0	7	2	1	1	25	3	9
		Large	126	130	26	0	2	71	88	146	59	0	125	773	84	751
	Total		136	182	49	48	11	78	94	175	111	42	129	1055	106	775

	Туре	Size					D	wellings o	complete	d					Dwellings	Gross
Urban area	of site	of site	2006/ 2007	2007/ 2008	2008/ 2009	2009/ 2010	2010/ 2011	2011/ 2012	2012/ 2013	2013/ 2014	2014/ 2015	2015/ 2016	2016/ 2017	Total 2006/ 2017	under construction 2017	dwellings not started 2017
Corsham	Brownfield	Small Large	17 307	15 82	13 25	6 0	12 0	12 57	4	8	3 17	1	12 10	103 498	6 0	24 111
	Greenfield	Small Large	2	0	0	0	0	0	1 0	0	1 0	4 0	0 3	8	3 27	1 184
	Total		326	97	38	6	12	69	5	8	21	5	25	612	36	320
Devizes	Brownfield	Small Large	44 139	17 179	15 127	10 91	7 105	2 43	6 23	12 71	19 25	3 0	22 97	157 900	0	21 99
	Greenfield	Small Large	0 2	3 71	0 14	0 49	7 197	0 70	2 25	0 0	9 0	0 0	2 10	23 438	7 25	1 356
	Total		185	270	156	150	316	115	56	83	53	3	131	1518	32	477
Malmesbury	Brownfield	Small Large	6 0	19 125	19 99	8 62	16 60	12 23	0 19	2 8	4 0	12 0	5 92	103 488	6 26	14 0
	Greenfield	Small Large	0	0 0	2	0 0	0 0	11 0	3 0	2	1 11	0 0	2 56	21 67	0 35	7 89
	Total		6	144	120	70	76	46	22	12	16	12	155	679	67	110
Marlborough	Brownfield	Small Large	14 15	9 23	20 5	4 53	15 49	8 96	5 23	8	7 0	0	21 33	111 297	10 28	13 61
	Greenfield	Small Large	0	6 0	0	0	0	1 0	0	0	0	0	5 0	12 0	4 0	1 175
	Total		29	38	25	57	64	105	28	8	7	0	59	420	42	250
Melksham	Brownfield	Small Large	22 56	34 131	17 1	14 16	15 0	10 0	3 47	12 4	11 0	3 0	13 124	154 379	2 65	17 134
	Greenfield	Small Large	0 8	2	0 0	7 9	0 144	1 191	2 205	3 224	4 80	1 16	2 32	22 909	3	15 550
	Total		86	167	18	46	159	202	257	243	95	20	171	1464	70	716
Royal Wootton Bassett	Brownfield	Small Large	14 8	22 0	5 20	1 80	6 82	1 37	2 33	7 86	0 105	7 66	6 9	71 526	0	24 0
Dassell	Greenfield	Small Large	6 0	0 0	0 0	0 0	0 0	0 20	0 51	5 102	1 93	0 44	0 101	12 411	0 11	2 91
	Total		28	22	25	81	88	58	86	200	199	117	116	1020	11	117
Tidworth & Ludgershall	Brownfield	Small Large	13 70	6 51	11 60	12 0	4 0	1 0	19 15	2 16	0 26	1 46	4 28	73 312	2	8 82
	Greenfield	Small Large	0	0 10	0 0	0 0	0 0	0 0	9	1 68	1 99	0 82	1 149	12 408	3 90	1 402
	Total		83	67	71	12	4	1	43	87	126	129	182	805	95	493

	Туре	Size					D	wellings o	omplete	d					Dwellings	Gross
Urban area	of site	of site	2006/ 2007	2007/ 2008	2008/ 2009	2009/ 2010	2010/ 2011	2011/ 2012	2012/ 2013	2013/ 2014	2014/ 2015	2015/ 2016	2016/ 2017	Total 2006/ 2017	under construction 2017	dwellings not started 2017
Warminster	Brownfield	Small Large	35 20	31 19	22 5	24 6	32 39	4 0	23 0	15 33	15 1	18 0	7 24	226 147	8 10	35 0
	Greenfield	Small Large	0	0	0	0 19	0 83	2 52	2 45	4 0	5 6	15 16	9	37 221	6 0	22 203
	Total		55	50	27	49	154	58	70	52	27	49	40	631	24	260
Westbury	Brownfield	Small Large	11 3	13 76	20 69	22 26	6 40	2 12	1 17	1 40	10 47	9 25	17 22	112 377	1 0	17 58
	Greenfield	Small Large	1 86	0 31	0 64	1 51	2	0 59	0 24	0 5	12 5	0 13	13 97	29 435	2 16	9 714
	Total		101	120	153	100	48	73	42	46	74	47	149	953	19	798
Local Service Centre	es															
Cricklade	Brownfield	Small Large	5 0	10 0	0	0	8	1 11	0	0	0	0	0	28 11	2	1
	Greenfield	Small Large	0	0	0	0	0	0	0	0	0	3 0	0	3	1	0 95
	Total		5	10	0	0	8	12	2	0	2	3	0	42	3	96
Downton	Brownfield	Small Large	3 0	2 0	0	1 0	0	4 0	0	0 0	1 6	3 0	5 0	19 6	3 0	2 17
	Greenfield	Small Large	0	0 0	0 0	0 10	0 31	0 9	0 0	0 0	0 7	0 0	1 28	1 85	0 35	1 36
	Total		3	2	0	11	31	13	0	0	14	3	34	111	38	56
Market Lavington	Brownfield	Small Large	7 0	10 0	1 0	2 0	1 0	2 0	0 0	2 0	0 0	0 0	1 0	26 0	2	3
	Greenfield	Small Large	0	0 0	6 0	0 0	0 0	0 0	0 0	0 0	1 0	0 0	0 0	7 0	1 0	3
	Total		7	10	7	2	1	2	0	2	1	0	1	33	3	6
Mere	Brownfield	Small Large	7 0	3 0	8 2	1 9	5 2	9	3 0	3 0	1 0	0 0	0 0	40 13	0	7 134
	Greenfield	Small Large	0 17	0 30	0 9	0 0	0 5	0 9	3 0	1 0	1 0	0 0	1 0	6 70	0 0	1
	Total		24	33	19	10	12	18	6	4	2	0	1	129	0	142
Pewsey	Brownfield	Small Large	2 13	0 83	5 54	4 0	7 0	0 0	0 0	20 17	15 4	4 2	9 1	66 174	4 0	17 0
	Greenfield	Small Large	0	0 0	0 0	0	0	0 0	11 1	0 20	0 23	3	1	15 47	2 11	0
	Total		15	83	59	4	7	0	12	57	42	9	14	302	17	20
Tisbury	Brownfield	Small Large	5 1	8	12 14	0	4 0	5 0	2	1	0	2	1 0	40 15	0	9
	Greenfield	Small Large	0	0 12	0 2	0 5	1 0	0	2 21	0 36	3 19	1 18	1 0	8 113	0	2
	Total		6	20	28	5	5	5	25	37	22	21	2	176	0	11

Table 3B - by principal settlement, market town and service centre - losses

leb a a a a a a															
lab a a a a a a	of	of												Total	losses on site
Jrban area	site	site	2006/	2007/	2008/	2009/	2010/	2011/	2012/	2013/	2014/	2015/	2016/	2006/	not starte
			2007	2008	2009	2010	2011	2012	2013	2014	2015	2016	2017	2017	201
Principal settlement	s														
Chippenham	Brownfield	Small	7	2	5	0	1	1	0	2	4	5	1	28	
		Large	0	0	0	0	0	0	0	0	1	0	3	4	
	Greenfield	Small	0	0	0	0	0	0	0	0	0	0	0	0	
		Large	0	0	0	0	0	0	0	0	0	0	0	0	
	Total		7	2	5	0	1	1	0	2	5	5	4	32	1
Salisbury	Brownfield	Small	11	14	5	5	7	3	6	6	3	13	6	79	
		Large	0	5	0	1	0	1	0	5	0	0	0	12	
	Greenfield	Small	0	0	0	0	0	0	0	0	0	0	0	0	
		Large	0	0	0	0	0	0	0	0	0	0	0	0	
	Total		11	19	5	6	7	4	6	11	3	13	6	91	
Vilton <sup>1</sup>	Brownfield	Small	1	2	0	1	0	0	0	0	1	0	1	6	
		Large	0	0	0	0	0	0	0	0	0	0	0	0	
	Greenfield	Small	0	0	0	0	0	0	0	0	0	0	0	0	
		Large	0	0	0	0	0	0	0	0	0	0	0	0	
	Total		1	2	0	1	0	0	0	0	1	0	1	6	
rowbridge <sup>2</sup>	Brownfield	Small	7	10	13	6	4	2	7	3	4	2	5	63	
		Large	1	0	0	0	1	0	1	0	0	0	0	3	
	Greenfield	Small	0	0	0	0	0	0	0	0	0	0	0	0	
		Large	0	0	0	0	0	0	0	0	0	0	0	0	
	Total		8	10	13	6	5	2	8	3	4	2	5	66	
Vest of	Brownfield	Small	0	0	0	0	0	0	0	0	0	0	0	0	
Swindon		Large	0	0	0	0	0	0	0	0	0	0	0	0	
	Greenfield	Small	0	0	0	0	0	0	0	0	0	0	0	0	
		Large	0	0	0	0	0	0	0	0	0	0	0	0	

<sup>&</sup>lt;sup>1</sup>In the Core Strategy housing numbers have been presented for Salisbury and Wilton together, although Wilton does not form part of the Prinicipal Settlement. The two settlements have been presented separately to allow them to be aggregated accordingly

<sup>&</sup>lt;sup>2</sup>Development at Trowbridge includes planned development that falls within the parish of Hilperton associated with the growth of the principle settlement. Hilperton village is defined as a separate settlement and development at the village is counted separately.

Market towns															
Amesbury	Brownfield	Small	1	1	3	1	4	1	0	2	2	2	0	17	2
Bulford &		Large	2	0	0	1	0	0	0	0	0	0	0	3	0
Durrington															
	Greenfield	Small	0	0	0	0	0	0	0	0	0	0	0	0	0
		Large	0	0	0	0	0	0	0	0	0	0	0	0	0
	Total		3	1	3	2	4	1	0	2	2	2	0	20	2
Bradford on	Brownfield	Small	1	2	2	1	1	1	1	2	1	1	6	19	1
Avon		Large	1	0	0	0	0	0	0	0	0	0	0	1	0
	Greenfield	Small	0	0	0	0	0	0	0	0	0	0	0	0	0
		Large	0	0	0	0	0	0	0	0	2	0	0	2	0
	Total		2	2	2	1	1	1	1	2	3	1	6	22	1
Calne	Brownfield	Small	0	4	2	0	0	2	1	1	0	0	0	10	0
		Large	0	0	6	0	0	0	0	0	0	0	5	11	0
	Greenfield	Small	0	0	0	0	0	0	0	0	0	0	0	0	0
		Large	0	0	0	0	0	0	0	0	0	0	0	0	0
	Total		0	4	8	0	0	2	1	1	0	0	5	21	0

	Туре	Size						Dwellin	gs lost						Potential
Urban area	of site	of site	2006/ 2007	2007/ 2008	2008/ 2009	2009/ 2010	2010/ 2011	2011/ 2012	2012/ 2013	2013/ 2014	2014/ 2015	2015/ 2016	2016/ 2017	Total 2006/ 2017	losses on sites not started 2017
Corsham	Brownfield	Small Large	2	3 1	1	1	1	0	0	2	0	1	3	14 1	2
	Greenfield	Small Large	0	0	0 0	0 0	0	0	0	0 0	0 0	0 0	0	0	0
	Total		2	4	1	1	1	0	0	2	0	1	3	15	2
Devizes	Brownfield	Small Large	3 0	4 0	0	1 0	0	1 0	3 0	3	1 0	0 0	1 0	17 0	2
	Greenfield	Small Large	0	0 0	0	0									
	Total		3	4	0	1	0	1	3	3	1	0	1	17	2
Malmesbury	Brownfield	Small Large	2	2	1 0	2 0	4 0	1 0	0	1 0	7 0	0 0	0 2	20 2	2
	Greenfield	Small Large	0	0 0	0	0									
	Total		2	2	1	2	4	1	0	1	7	0	2	22	2
Marlborough	Brownfield	Small Large	1 0	1 0	1 0	2	0	1 0	1 0	2	3 8	0 0	2	14 8	3
	Greenfield	Small Large	0	0 0	0	0	0 0	0	0 0	0	0	0	0 0	0	0
	Total		1	1	1	2	0	1	1	2	11	0	2	22	3
Melksham	Brownfield	Small Large	1 0	2	3 0	2	0	0 0	0 0	0 0	2	2	3 2	15 3	4 1
	Greenfield	Small Large	0	0 0	0	0									
	Total		1	3	3	2	0	0	0	0	2	2	5	18	5
Royal Wootton Bassett	Brownfield	Small Large	0	1 0	0	0 2	0	0	1 0	0 0	2 1	0 0	0	4 3	4
Dassell	Greenfield	Small Large	0	0	0 0	0	0	0	0	0 0	0 0	0 0	0	0	0
	Total		0	1	0	2	0	0	1	0	3	0	0	7	4
Tidworth & Ludgershall	Brownfield	Small Large	1 29	1 0	0 0	1 0	2	1 0	0	1 2	0 0	0	0	7 31	2
	Greenfield	Small Large	0	0	0 0	0	0	0	0	0 0	0 0	0 0	0	0	0
	Total		30	1	0	1	2	1	0	3	0	0	0	38	2

	Туре	Size						Dwellin	gs lost						Potential
Urban area	of site	of site	2006/ 2007	2007/ 2008	2008/ 2009	2009/ 2010	2010/ 2011	2011/ 2012	2012/ 2013	2013/ 2014	2014/ 2015	2015/ 2016	2016/ 2017	Total 2006/ 2017	losses on sites not started 2017
Warminster	Brownfield	Small Large	0	2	2	5 0	1	0	0	1	0 1	2	2	15 1	1
	Greenfield	Small Large	0	0 0	0	0									
	Total		0	2	2	5	1	0	0	1	1	2	2	16	1
Westbury	Brownfield	Small Large	0	4 0	2	1 0	0 0	0	2	0 0	2	0	2	13 0	4
	Greenfield	Small Large	0 0	0 0	0 0	0 0	0 0	0	0 0	0 0	0 0	0 0	0 0	0	0
	Total		0	4	2	1	0	0	2	0	2	0	2	13	4
Local Service Centre	es														
Cricklade	Brownfield	Small Large	1	0	0	0	0	0	1 0	1 0	0	0	0	3	1
	Greenfield	Small Large	0	0	0	0	0	0	0	0	2 0	0	0	2 0	0
	Total		1	0	0	0	0	0	1	1	2	0	0	5	1
Downton	Brownfield	Small Large	0	0	0	0	2	0	2	0 2	3	0	0	7 2	1
	Greenfield	Small Large	0	0 0	0	0 0	0 0	0	0	0 0	0 0	0	0 0	0	0
	Total		0	0	0	0	2	0	2	2	3	0	0	9	1
Market Lavington	Brownfield	Small Large	1 0	0 0	0 0	1 0	0 0	1 0	0	0 0	0 0	0 0	0 0	3	0
	Greenfield	Small Large	0	0 0	0	0	0 0	0	0	0 0	0 0	0	0 0	0	0
	Total		1	0	0	1	0	1	0	0	0	0	0	3	0
Mere	Brownfield	Small Large	0	0 0	1 0	3	0 0	1 0	0	1 0	0 0	0 0	0 0	6 0	0
	Greenfield	Small Large	0 0	0	0 0	0 0	0 0	0	0	0	0 0	0 0	0 0	0	0
	Total		0	0	1	3	0	1	0	1	0	0	0	6	1
Pewsey	Brownfield	Small Large	0	0 34	2	1 0	0 0	0	0 2	2	0 0	0	1 0	6 37	7
	Greenfield	Small Large	0	0	0	0	0	0	0	0	0	0	0	0	0
	Total		0	34	2	1	0	0	2	3	0	0	1	43	7
Tisbury	Brownfield	Small Large	2	1 0	2	0	1 0	0	0	1 0	0	0	0	7 0	3
	Greenfield	Small Large	0	0	0	0	0	0	0	0	0	0	0	0	0
	Total		2	1	2	0	1	0	0	1	0	0	0	7	3

Table 3C - by principal settlement, market town and service centre - net

	Type	Size					Ne	et dwellin	gs gaine	d					Dwellings	N
	of	of												Total	under	dwellin
Jrban area	site	site	2006/	2007/	2008/	2009/	2010/	2011/	2012/	2013/	2014/	2015/	2016/	2006/	construction	not starte
			2007	2008	2009	2010	2011	2012	2013	2014	2015	2016	2017	2017	2017	20
rincipal settleme	ents															
Chippenham	Brownfield	Small	55	71	16	37	22	43	9	17	3	10	15	298	24	
		Large	153	179	157	68	34	39	14	13	-1	61	32	749	25	4
	Greenfield	Small	0	0	4	0	0	1	1	8	7	6	5	32	1	
		Large	13	0	20	10	11	0	0	0	11	42	42	149	16	18
	Total		221	250	197	115	67	83	24	38	20	119	94	1228	66	22
alisbury	Brownfield	Small	38	34	54	22	22	28	26	25	35	4	44	332	22	
		Large	94	12	55	28	0	86	15	40	70	13	12	425	118	1
	Greenfield	Small	0	0	2	1	0	3	1	1	4	6	7	25	0	
		Large	19	61	71	174	219	115	144	257	218	219	293	1790	76	
	Total		151	107	182	225	241	232	186	323	327	242	356	2572	216	:
/ilton <sup>1</sup>	Brownfield	Small	4	-1	11	7	5	4	0	1	1	0	3	35	3	
		Large	0	16	31	0	0	0	0	0	30	82	126	285	22	
	Greenfield	Small	0	0	0	0	0	0	0	0	0	0	1	1	1	
		Large	0	0	0	0	0	0	0	0	0	0	0	0	0	
	Total		4	15	42	7	5	4	0	1	31	82	130	321	26	1
rowbridge <sup>2</sup>	Brownfield	Small	10	61	45	56	19	30	20	20	15	18	29	323	22	
		Large	23	58	59	87	186	18	7	121	56	18	26	659	40	
	Greenfield	Small	0	0	0	0	16	4	3	7	5	3	2	40	13	
		Large	177	213	94	114	123	87	234	337	305	214	173	2071	20	
	Total		210	332	198	257	344	139	264	485	381	253	230	3093	95	1
est of	Brownfield	Small	0	0	0	0	0	0	0	0	0	0	0	0	0	
windon		Large	0	0	0	0	0	0	0	0	0	0	0	0	0	
	Greenfield	Small	0	0	0	0	0	0	0	0	0	0	0	0	0	
		Large	0	0	0	0	22	57	48	43	165	131	156	622	40	2
	Total		0	0	0	0	22	57	48	43	165	131	156	622	40	:

in the Core Strategy nousing numbers have been presented for Sailsbury and willron togetner, attribugh willron obes not form part of the Principal Settlement. The two settlements have been presented separately to allow them to be aggregated accordingly

<sup>&</sup>lt;sup>2</sup>Development at Trowbridge includes planned development that falls within the parish of Hilperton associated with the growth of the principle settlement. Hilperton village is defined as a separate settlement and development at the village is counted separately.

Market towns																
Amesbury	Brownfield	Small	7	9	6	7	4	6	5	8	7	6	15	80	5	6
Bulford &		Large	-2	13	0	-1	0	11	0	4	0	49	21	95	0	12
Durrington																
	Greenfield	Small	4	0	0	4	3	8	1	9	10	3	12	54	1	3
		Large	107	154	133	144	52	113	194	16	69	81	158	1221	86	724
	Total		116	176	139	154	59	138	200	37	86	139	206	1450	92	745
Bradford on	Brownfield	Small	12	2	6	12	12	5	1	16	19	16	3	104	8	8
Avon		Large	12	8	9	0	98	49	31	26	10	2	0	245	1	0
	Greenfield	Small	0	0	0	0	0	0	0	0	1	7	7	15	2	1
		Large	0	0	0	0	0	0	4	10	-2	8	0	20	37	161
	Total		24	10	15	12	110	54	36	52	28	33	10	384	48	170
Calne	Brownfield	Small	10	20	15	28	9	5	5	4	4	2	3	105	7	15
		Large	0	24	-6	16	0	0	0	17	46	39	-5	131	12	0
	Greenfield	Small	0	4	6	4	0	0	0	7	2	1	1	25	3	9
		Large	126	130	26	0	2	71	88	146	59	0	125	773	84	751
	Total		136	178	41	48	11	76	93	174	111	42	124	1034	106	775

	Туре	Size					Ne	et dwellin	gs gaine	d					Dwellings	Net
Urban area	of site	of site	2006/ 2007	2007/ 2008	2008/ 2009	2009/ 2010	2010/ 2011	2011/ 2012	2012/ 2013	2013/ 2014	2014/ 2015	2015/ 2016	2016/ 2017	Total 2006/ 2017	under construction 2017	dwellings not started 2017
Corsham	Brownfield	Small Large	15 307	12 81	12 25	5 0	11 0	12 57	4	6	3 17	0	9 10	89 497	6 0	22 111
	Greenfield	Small Large	2	0	0	0	0	0	1 0	0	1 0	4 0	0 3	8	3 27	1 184
	Total		324	93	37	5	11	69	5	6	21	4	22	597	36	318
Devizes	Brownfield	Small Large	41 139	13 179	15 127	9 91	7 105	1 43	3 23	9 71	18 25	3 0	21 97	140 900	0	19 99
	Greenfield	Small Large	0 2	3 71	0 14	0 49	7 197	0 70	2 25	0 0	9 0	0 0	2 10	23 438	7 25	1 356
	Total		182	266	156	149	316	114	53	80	52	3	130	1501	32	475
Malmesbury	Brownfield	Small Large	4 0	17 125	18 99	6 62	12 60	11 23	0 19	1 8	-3 0	12 0	5 90	83 486	6 26	12 0
	Greenfield	Small Large	0	0 0	2	0 0	0 0	11 0	3 0	2	1 11	0 0	2 56	21 67	0 35	7 89
	Total		4	142	119	68	72	45	22	11	9	12	153	657	67	108
Marlborough	Brownfield	Small Large	13 15	8 23	19 5	2 53	15 49	7 96	4 23	6 0	4 -8	0	19 33	97 289	10 28	10 61
	Greenfield	Small Large	0	6 0	0	0	0	1 0	0	0	0	0	5 0	12 0	4 0	1 175
	Total		28	37	24	55	64	104	27	6	-4	0	57	398	42	247
Melksham	Brownfield	Small Large	21 56	32 130	14 1	12 16	15 0	10 0	3 47	12 4	9	1 0	10 122	139 376	2 65	13 133
	Greenfield	Small Large	0 8	2	0 0	7 9	0 144	1 191	2 205	3 224	4 80	1 16	2 32	22 909	3	15 550
	Total		85	164	15	44	159	202	257	243	93	18	166	1446	70	711
Royal Wootton Bassett	Brownfield	Small Large	14 8	21 0	5 20	1 78	6 82	1 37	1 33	7 86	-2 104	7 66	6 9	67 523	0	20 0
Dassell	Greenfield	Small Large	6 0	0 0	0 0	0 0	0 0	0 20	0 51	5 102	1 93	0 44	0 101	12 411	0 11	2 91
	Total		28	21	25	79	88	58	85	200	196	117	116	1013	11	113
Tidworth & Ludgershall	Brownfield	Small Large	12 41	5 51	11 60	11 0	2	0 0	19 15	1 14	0 26	1 46	4 28	66 281	2	6 82
	Greenfield	Small Large	0	0 10	0	0 0	0	0 0	9	1 68	1 99	0 82	1 149	12 408	3 90	1 402
	Total		53	66	71	11	2	0	43	84	126	129	182	767	95	491

	Туре	Size					Ne	et dwellin	gs gaine	d					Dwellings	Net
Urban area	of site	of site	2006/ 2007	2007/ 2008	2008/ 2009	2009/ 2010	2010/ 2011	2011/ 2012	2012/ 2013	2013/ 2014	2014/ 2015	2015/ 2016	2016/ 2017	Total 2006/ 2017	under construction 2017	dwellings not started 2017
Warminster	Brownfield	Small Large	35 20	29 19	20 5	19 6	31 39	4	23 0	14 33	15 0	16 0	5 24	211 146	8 10	34 0
	Greenfield	Small Large	0	0	0	0 19	0 83	2 52	2 45	4 0	5 6	15 16	9	37 221	6 0	22 203
	Total		55	48	25	44	153	58	70	51	26	47	38	615	24	259
Westbury	Brownfield	Small Large	11 3	9 76	18 69	21 26	6 40	2 12	-1 17	1 40	8 47	9 25	15 22	99 377	1 0	13 58
	Greenfield	Small Large	1 86	0 31	0 64	1 51	2	0 59	0 24	0 5	12 5	0 13	13 97	29 435	2 16	9 714
	Total		101	116	151	99	48	73	40	46	72	47	147	940	19	794
Local Service Centres Cricklade	Brownfield	Small Large	4 0	10	0	0	8	1 11	1 0	-1 0	2	0	0	25 11	2 0	0
	Greenfield	Small Large	0	0	0	0	0	0	0	0	- <u>2</u>	3	0	1 0	1 0	0 95
	Total		4	10	0	0	8	12	1	-1	0	3	0	37	3	95
Downton	Brownfield	Small Large	3	2	0	1	- <u>2</u>	4	- <u>2</u>	0 -2	- <u>2</u>	3	5 0	12 4	3	1 17
	Greenfield	Small Large	0	0	0	0 10	0 31	0	0	0	0 7	0	1 28	1 85	0 35	1
	Total		3	2	0	11	29	13	-2	-2	11	3	34	102	38	55
Market Lavington	Brownfield	Small Large	6 0	10 0	1 0	1 0	1 0	1 0	0	2 0	0	0	1 0	23 0	2	3
	Greenfield	Small Large	0	0	6 0	0 0	0	0	0	0	1	0 0	0 0	7 0	1 0	3
	Total		6	10	7	1	1	1	0	2	1	0	1	30	3	6
Mere	Brownfield	Small Large	7 0	3 0	7 2	-2 9	5 2	8	3 0	2	1 0	0 0	0 0	34 13	0	7 133
	Greenfield	Small Large	0 17	0 30	0 9	0 0	0 5	0 9	3 0	1 0	1 0	0 0	1 0	6 70	0 0	1
	Total		24	33	18	7	12	17	6	3	2	0	1	123	0	141
Pewsey	Brownfield	Small Large	2 13	0 49	3 54	3 0	7 0	0 0	0 -2	18 16	15 4	4 2	8 1	60 137	4 0	10 0
	Greenfield	Small Large	0	0 0	0 0	0 0	0 0	0 0	11 1	0 20	0 23	3 0	1 3	15 47	2 11	0
	Total		15	49	57	3	7	0	10	54	42	9	13	259	17	13
Tisbury	Brownfield	Small Large	3 1	7 0	10 14	0 0	3 0	5 0	2	0 0	0 0	2	1 0	33 15	0	6
	Greenfield	Small Large	0	0 12	0 2	0 5	1 0	0 0	2 21	0 36	3 19	1 18	1 0	8 113	0	2
	Total		4	19	26	5	4	5	25	36	22	21	2	169	0	8

# Large sites survey notes

#### General

- 1. Large sites are defined as those with 10 or more dwellings or with an area of 0.32 ha or over when the number of dwellings to be built is unknown. The tables are by housing market area and the sites included in the tables are up to and including the year in which development is completed.
- 2. Very occasionally sites are completed apart from one or two dwellings that remain not started. If this situation continues for a considerable number of years then, as an exception to 1 above, the site is removed from the large sites table.
- 3. Application numbers are limited to the most significant ones, and are included to assist in site identification.
- 4. Density includes internal site roads, paths, etc. but excludes public open spaces and other major uses within the site such as schools and other community uses.
- 5. Dwellings:

Built = total nos. of dwellings completed on each site

U/C = under construction

N/S = with permission but not started

- 6. Permissions not started include an estimate of 30 dwellings per hectare for outline permissions where the number of houses to be built is not known.
- 7. Very occasionally, development starts on sites prior to the granting of permission. These sites may be approved subject to the completion of Section 106 agreements; before permission has been granted since 31 March; or detailed permission may exist but for a different layout and number of dwellings to that being built. In this report, for reasons of practicality, the sites are included as if they had planning permission for the number of dwellings now being built.
- 8. In addition to sites with planning permission and those referred to in 7 above, some other sites, such as soft commitments, are listed in the tables for large sites, but are not accounted for in any other part of this document except the Wiltshire Core Strategy Table. They are identified as follows:

#### Legal Agreement (LA)

The Local Planning Authority has agreed in principle to permit the application, subject to successful negotiation of legal agreements. These are normally within the terms of Section 106 of the Town and Country Planning Act 1990.

Local Plan Allocations (LPA).

These sites are allocated for housing development by saved policies in a local plan.

Wiltshire Core Strategy Allocations (WCS)

These sites are proposed for residential or mixed-use development within the Wiltshire Core Strategy.

Neighbourhood Plan Allocations (NP)

These sites are proposed for housing development within individual Neighbourhood Plans.

Small sites have been included in the large sites tables should they fall in the area of a LPA. These sites have not been entered on the maps.

#### East - large sites tables 4.1 - 4.4 - Devizes, Marlborough, Pewsey and Tidworth Community Areas

Table 4.1 : Devizes Community Area

Ref. no	Location	Developer/applicant	Applic. no.	Perm. type	Area (ha.) D	/llgs.	Density	Dw built	/ellings u/c	n/s	Notes
Devizes & Bis	hop Cannings (Map E1)										
1/LPA/32	Devizes Hospital / North Gate / The Wharf				0.59	54 96	162.7	0 96	0	54 0	Remainder of allocation in the Adopted Kennet Local Plan 2011.  Sites (including small sites) completed up to March 2013
		Total			0.59	150	254.2	96	0	54	,,,,,
1089 1410	Land at Lay Wood south of Horton Road	David Wilson Homes	15.12095	Detail	17.64	230	13.0	10	25	195	
1201 5290	Southfield House Victoria Road		14.10471	Full	0.69	47	68.1	47	0	0	Demolition care home and construction of 47extra care apartments Completed since March 2016.
1201 5350	Assize Court, Northgate Street		15.3905	Full	0.17	18	105.9	0	0	18	
1570 1400	Land at Quakers Road Devizes		15.1388	O/L	4.78	123	25.7	0	0	123	
NP/E03	Stonebridge House, Nursteed Road				0.60	14	23.3	0	0	14	Devizes Neighbourhood Plan Allocation
NP/E04	Land adjacent to Elm Tree Gardens		15.8898	Full	0.43	4	14.0	0	0	4	Remainder of Devizes Neighbourhood Plan Allocation
			15.0090	ruii	0.43	ь	14.0	U	0	U	
		Total			0.43	10	23.3	0	6	4	
NP/E05	Land off Hillworth Road				1.95	47	24.1	0	0	47	Devizes Neighbourhood Plan Allocation
NP/E06	26 Northgate Gardens				0.30	8	26.7	0	0	8	Devizes Neighbourhood Plan Allocation
NP/E07	Railway Cuttings, Hillworth Road				0.30	9	30.0	0	0	9	Devizes Neighbourhood Plan Allocation
NP/E08	North Arakan Road					0		0	0	0	Remainder of Devizes Neighbourhood Plan Allocation
1089 1420	Land to North East of Hambleton Avenue	Aster Communities	16.10323	Detail	0.72	38	52.8	0	0	38	
		Total			0.72	38	52.8	0	0	38	
NP/E09	Garage and Old Dairy, New Park Street				0.19	5	26.3	0	0	5	Devizes Neighbourhood Plan Allocation
NP/E10	South of the "Meadows", Hartmoor Road.				0.63	18	28.6	0	0	18	Devizes Neighbourhood Plan Allocation
NP/E11	Magistrates Court, Elcombe Gardens				0.29	8	27.6	0	0	8	Devizes Neighbourhood Plan Allocation
NP/E12	Former Cross Manufacturing Premises				0.54	13	24.1	0	0	13	Devizes Neighbourhood Plan Allocation
NP/E13	Whole of Garden Trading Est				1.70	38	22.4	0	0	38	Devizes Neighbourhood Plan Allocation
NP/E14	Katherine McNeil Clinic, Byron Road Former Katherine McNeil Clinic Site	Doric Developments	13.0715	Full	1.43	0 50	35.0	0 50	0	0	Remainder of Devizes Neighbourhood Plan Allocation Completed since March 2016.
1570 1390	Tomici radionio morton cimic cito										

NP/E15	St Peter's School, Bath Road		E44.4700	0/1	0.75	1	24.7	0	0	1	Remainder of Devizes Neighbourhood Plan Allocation
1201 3940			E14.4796	O/L	0.75	26	34.7	U	0	26	
		Total			0.75	27	36.0	0	0	27	
NP/E16	Wadworth Warehouse, Northgate St				0.63	30	47.6	0	0	30	Devizes Neighbourhood Plan Allocation
NP/E17	Browfort, Bath Road					5		0	0	5	Remainder of Devizes Neighbourhood Plan Allocation
1201 5410	Browfort Campus Bath Road		16.4371	Full	0.75	55	73.3	0	0	55	55 extra care (assisted living) apartments for the frail elderly.
<u>l</u>		Total			0.75	60	80.0	0	0	60	
Easterton (Ma	o E2)										
1212 1330	Former Jam Factory Kings Road	Westlea Housing Association	16.7015	Full	1.13	26	23.0	0	0	26	Variation to E12.0077 to allow for changes to layout and design
		Westlea Housing Association	16.7016	Detail	0.10	4	40.0	0	0	4	Cites (including amplification) completed up to March 2040
l		Total			0.25 1.48	12 42	48.0 28.4	12 12	0	30	Sites (including small sites) completed up to March 2016
Urchfont (Map	E3)										
NP/E23	Land at Uphill				0.35	7	20.0	0	0	7	Urchfont, Wedhampton and Lydeway Neighbourhood Plan Allocation
NP/E24	Land East of the Baishe				0.13	1	7.7	0	0	1	Urchfont, Wedhampton and Lydeway Neighbourhood Plan Allocation
NP/E25	Land at Alcudia, The Ham				0.13	1	7.7	0	0	1	Urchfont, Wedhampton and Lydeway Neighbourhood Plan Allocation
NP/E26	Donneroomho					0		0	0	0	Remainder of Urchfont, Wedhampton and Lydeway Neighbourhood Plan Allocation
1672 1740	Peppercombe Peppercombe, Peppercombe Lane		16.1152	Full	0.70	5	7.1	0	0	5	Allocation
		Total			0.70	5	7.1	0	0	5	
NP/E27	Hales Farm				0.60	12	20.0	0	0	12	Urchfont, Wedhampton and Lydeway Neighbourhood Plan Allocation
NP/E29	The Beeches, Blackboard Lane				0.22	5	22.7	0	0	5	Urchfont, Wedhampton and Lydeway Neighbourhood Plan Allocation
NP/E30	Wildmans Garage				0.20	5	25.0	0	0	5	Urchfont, Wedhampton and Lydeway Neighbourhood Plan Allocation
NP/E31	Land opposite Sawmills				0.08	1	12.5	0	0	1	Urchfont, Wedhampton and Lydeway Neighbourhood Plan Allocation
Potterne (Map	E4)										
NP/E18	Blackberry Lane - Site A6				0.16	5	31.3	0	0	5	Potterne Neighbourhhod Plan Allocation
NP/E19	Land off Firs Hill Way - Site A3				0.15	5	33.3	0	0	5	Potterne Neighbourhhod Plan Allocation
NP/E20	Land South and off Mead Close - Site A4				0.20	5	25.0	0	0	5	Potterne Neighbourhhod Plan Allocation
NP/E21	Ryeleaze Field - Site A5				0.70	4	5.7	0	0	4	Potterne Neighbourhhod Plan Allocation

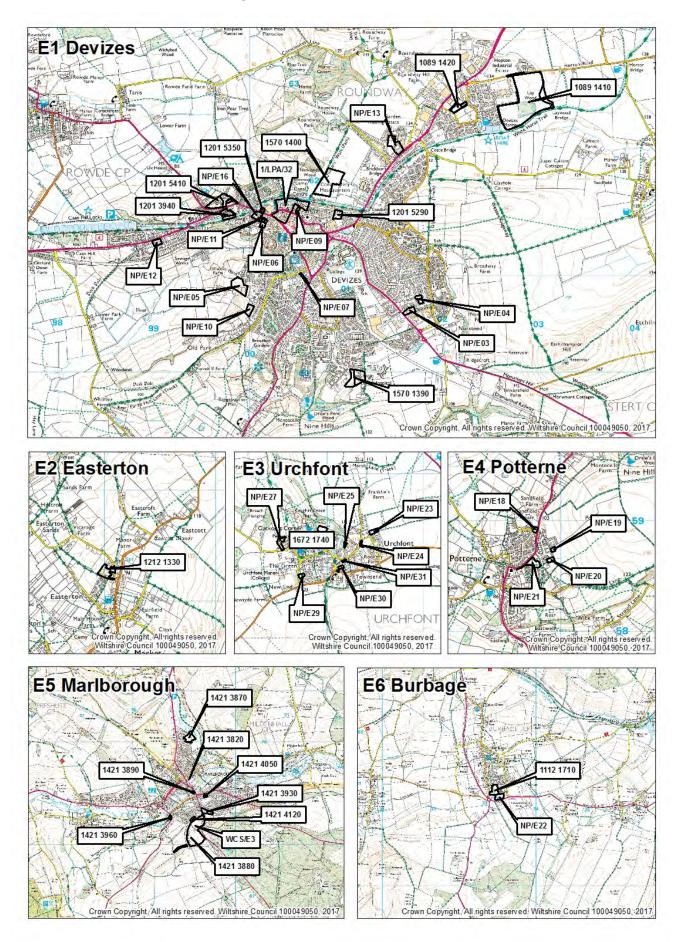
Table 4.2 : Marlborough Community Area

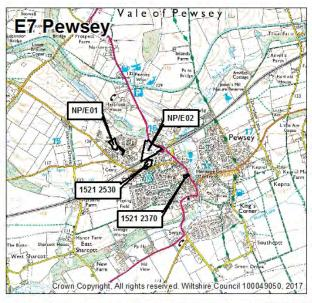
Ref. no	Location	Developer/applicant	Applic. no.	Perm. typ Are	a (ha.) Dw	gs.	Density	D\ built	vellings u/c	n/s	Notes
Marlborough (	Map E5)										
1421 3820	10 The Green	Marlborough & District Housing	12.1157	Full	0.25	6	24.0	0	0	6	New block of 6 'Over 55' apartments.
		Wilshire Jones Properties Ltd	15.2815	Full	0.04	5	125.0	5	0	0	5 open market flats. Completed since March 2016
		Total			0.29	11	37.9	5	0	6	
1421 3930	Former Wiltshire Council Depot, Salisbury Road		14.1649	Full	1.57	28	17.8	28	0	0	28 assisted living units & 64 bed care home. Completed since March 201
1421 3890	Bridge Garage, London Road		13.5263	Full	0.20	10	50.0	0	0	10	Redevelopment of garage to accommodate 10 new dwellings
1421 3960	Granham Garage Granham Close	McCarthy & Stone Retirement	15.10978	Full	0.35	27	77.1	0	0	27	Erection of retirement apartments
1421 4050	The Old Yard London Road		15.3121	Full	0.34	28	82.4	0	28	0	Erection of 28 sheltered apartments for the elderly.
WCS/E3	Salisbury Road					45		0	0	45	Remainder of Wiltshire Core Strategy Proposed Allocation
1421 3880	Land West of Salisbury Road		15.2026	O/L	14.60	175	12.0	0	0	175	
		Total			14.60	220	15.1	0	0	220	
1421 3870	Land off Rabley Wood View		15.1052	O/L	2.65	39	14.7	0	0	39	
1421 4120	Upper Ground Floor Cherry Orchard House	Bridgewood plc Southern Health NHS Trust	16.8971	Full	0.39	13	33.3	0	0	13	
	Lower Ground Floor Cherry Orchard House	Bridgewood plc Southern Health NHS Trust	16.6007	PNCOU	0.04	5	125.0	0	0	5	
		Total			0.43	18	41.9	0	0	18	
Fyfield & Wes	t Overton (Map E11)										
1692 1400	Manor Farm West Overton		15.12650	Full	2.87	10	3.5	10	0	0	Completed since March 2016
Winterbourne	Monkton (Map E12)										
1732 1040	Manor Farm Winterbourne Monkton		14.2910	Full	3.45	10	2.9	0	0	10	

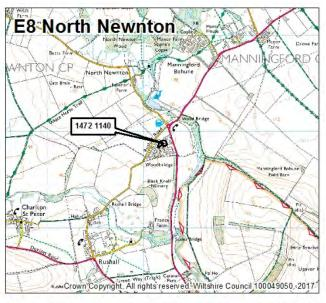
Table 4.3 : Pewsey Community Area

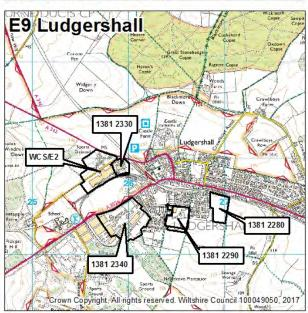
Pewsey (Map E7)         1521 2370       25 North Street       11.1127       Full       0.13       10       76.6       10       0       0       Completed since Man 12.12 150 Man 12.12 150         1521 2330       Land to Rear Of Wilcot Road       Pewsey Ltd       12.12 16       Full       0.50       14       28.0       0       0       13       2 Fection of 10 house         NP/E01       Mariborough Road Site       Land to Rear Of Wilcot Road       Land to Rear Of Wilcot Road       Land to Rear Of Wilcot Road       10       0       0       0       0       0       49       Pewsey Neighbourhous         NP/E02       Old Hospital Site       Land to State Road       F. Dewey Ltd.       10.1104       Full       0.39       10       25.8       8       2       0       9       Pewsey Neighbourhous         Burbage (Map Ex)         Burbage (Map Ex)         1112 1710       Land East of High Street       Persimmon Homes       15.0885       Detail       2.50       45       18.0       13       26       6       4       14.2237       16.0       18.0       18.0       13       26       6       4       14.2237       18.0       18.0       18.0       0	s and 4 flats  ood Plan Allocation  ood Plan Allocation
Pewsey Ltd   12.1216   Full   0.50   14   28.0   0   11   3   Erection of 10 housest   12.12530   Marlborough Road Site   1.2.1216   Full   0.50   14   28.0   0   11   3   Erection of 10 housest   12.1216   Full   1.2.1216   F	s and 4 flats  ood Plan Allocation  ood Plan Allocation
IP/E01 Marlborough Road Site  1P/E02 Old Hospital Site  1P/E03 Old Hos	ood Plan Allocation
NP/E02 Old Hospital Site 2.41 9 3.7 0 0 9 Pewsey Neighbourhor North Newnton (Map E8)  1472 1140 Former Builders Yard, Park Road F. Dewey Ltd. 10.1104 Full 0.39 10 25.8 8 2 0 Surbage (Map E6)  1112 1710 Land East of High Street Persimmon Homes 15.0885 Detail 2.50 45 18.0 13 26 6 NP/E22 Grafton Road 1.60 30 18.8 0 0 30 Burbage Neighbourhord Newnton (Map E13)  1472 1160 Whistledown Upavon (Map E13)	ood Plan Allocation
North Newnton (Map E8)  1472 1140 Former Builders Yard, Park Road F. Dewey Ltd. 10.1104 Full 0.39 10 25.8 8 2 0  3urbage (Map E6)  1112 1710 Land East of High Street Persimmon Homes 15.0885 Detail 2.50 45 18.0 13 26 6  NP/E22 Grafton Road 16.0 30 18.8 0 0 30 8urbage Neighbourh  Upavon (Map E13)	
472 1140 Former Builders Yard, Park Road F. Dewey Ltd. 10.1104 Full 0.39 10 25.8 8 2 0  8urbage (Map E6)  112 1710 Land East of High Street Persimmon Homes 15.0885 Detail 2.50 45 18.0 13 26 6  4P/E22 Grafton Road 1.60 30 18.8 0 0 30 Burbage Neighbourh  Upavon (Map E13)  472 1160 Whistledown Upavon 1.4.4237 O/L 2.26 45 19.9 0 0 45	
Aurbage (Map E6)  112 1710 Land East of High Street Persimmon Homes 15.0885 Detail 2.50 45 18.0 13 26 6  IP/E22 Grafton Road 1.60 30 18.8 0 0 30 Burbage Neighbourh  Ipavon (Map E13)  472 1160 Whistledown Upavon 14.4237 O/L 2.26 45 19.9 0 0 45	
112 1710 Land East of High Street Persimmon Homes 15.0885 Detail 2.50 45 18.0 13 26 6  IP/E22 Grafton Road 1.60 30 18.8 0 0 30 Burbage Neighbourh  Upavon (Map E13)  472 1160 Whistledown Upavon 14.4237 O/L 2.26 45 19.9 0 0 45	
NP/E22 Grafton Road 1.60 30 18.8 0 0 30 Burbage Neighbourh  Upavon (Map E13)  1472 1160 Whistledown Upavon 14.4237 O/L 2.26 45 19.9 0 0 45	
Upavon (Map E13)  1472 1160 Whistledown Upavon 14.4237 O/L 2.26 45 19.9 0 0 45	
1472 1160 Whistledown Upavon 14.4237 O/L 2.26 45 19.9 0 0 45	ood Plan - Regulation 16
Table 4.4 : Tidworth Community Area	
Ref. no Location Developer/applicant Applic. no. Perm. typ Area Dwllgs. Density Dwellings Notes (ha.) built u/c n/s	
Ludgershall (Map E9)	
WCS/E2 Drummond Park 13.58 393 28.9 0 0 393 Remainder of the Wil	tshire Core Strategy Proposed Allocation
1381 2330 14.5846 Full 2.43 82 33.7 0 0 82 Demolition of redund	ant warehouse and erection of 82 dwellings
Total 16.01 475 30 0 0 475	
381 2290 Ludgershall Garden Centre Granby Gardens Foreman Homes 14.6522 Full 5.47 181 33.1 50 36 95	
381 2280 Land adjacent to Empress Way 13.0234 O/L 4.79 109 22.8 0 0 109	
1381 2340 Land at Tidworth Road (Corunna Barracks) 15.2770 Detail 14.54 246 16.9 0 0 246 Military Housing. The	se figures are not included in Tables 1-3.
Fidworth (Map E10)	
481 1700 Area 19 Land adjacent Deans Close 15.11362 Detail 13.60 322 23.7 155 80 87 Military Housing. The	se figures are not included in Tables 1-3.
481 1710 Land at Zouch Manor Taylor Wimpey 13.0397 Det. 3.77 100 26.5 100 0 0 Completed since Man 481 1690 Riverbourne Fields Persimmon 12.1447 Det. 7.05 289 41.0 289 0 0 Phase 1. Completed	rch 2016
1481 1710 Land at Zouch Manor Taylor Wimpey 13.0397 Det. 3.77 100 26.5 100 0 0 Completed since Mar 1481 1690 Riverbourne Fields Persimmon 12.1447 Det. 7.05 289 41.0 289 0 0 Phase 1. Completed Persimmon 15.5084 Det. 10.53 311 29.5 59 54 198 Phase 2	rch 2016
1481 1710 Land at Zouch Manor Taylor Wimpey 13.0397 Det. 3.77 100 26.5 100 0 0 Completed since Manual Manua	rch 2016

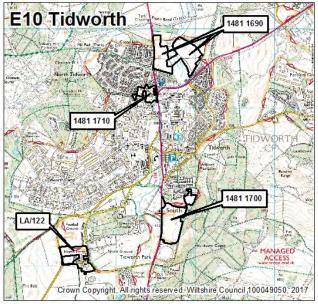
## East - site location maps

















North & West - large sites tables 4.5 - 4.14 - Calne, Chippenham, Corsham, Malmesbury, Royal Wootton Bassett & Cricklade, Bradford on Avon, Melksham, Trowbridge, Warminster and Westbury Community Areas

Table 4.5 : C	alne Community Area										
Ref. no	Location	Developer/applicant	Applic. no.	Perm. type	Area (ha.)	Dwllgs.	Density	D built	wellings u/c	n/s	Notes
-					(IId.)			Duiit	u/c	11/5	
Calne (Map I	N1)										
2091 3410	Land at Sandpit Road		15.7282	Detail	0.45	12	26.7	0	12	0	Erection of 12 Dwellings
2091 3710	Land off Sandpit Road	LPC Trull Ltd	16.7531	O/L	0.89	21	23.6	0	0	21	
2091 3480	Land East of Oxford Road		16.7209	Detail	14.01	200	14.3	0	0	200	
2091 3660	Land East of Oxford Rd (Site B)		15.11230	O/L	1.31	42	32.1	0	0	42	
2091 3640	Land at Oxford Road		15.12431	O/L	1.29	41		0	0	41	
2091 3470	Land off Silver Street and White Horse Way	C G Fry & Son Ltd	13.6774	Detail	3.00	72	3.0	0		72	
			15.0397	Detail	3.60	83	3.6	0	0	83	
		Total			6.60	155	23.5	0	0	155	
2091 3540	Marden Farm		14.8305	Detail	11.80	125	10.6	82	25	18	
2091 3700	Marden Farm Rookery Park		15.10682	Full	2.18	56	25.7	3	26	27	
2091 3720	Land South of Abberd Lane Calne		13.2833	O/L	0.42	1	2.4	0	0	1	Remainder of Outline application
			15.5254	Detail	6.26	124	19.8	40	21	63	
		Total			6.68	125	18.7	40	21	64	
2102 1810	Land at Former Blounts Court Nursery Studley Lane		15.10457	O/L	3.10	53	17.1	0	0	53	
2091 3580	Land and Garages at 50-56 Abberd Way	Westlea Housing Association	14.10595	Full	0.19	12	63.2	0	12	0	Demolition of 4 flats and garages - erect 12 Dwellings
NP/NW07	Land North of Low Lane				14.31	120	8.4	0	0	120	Remainder Calne Community Neighbourhood Plan Allocation (250 dwgs) - Regulation 16
2091 3650	Land at Prince Charles Drive	Robert Hitchins Limited	14.11179	O/L	6.67	130	19.5	0	0	130	Residential Development of upto 130 Dwellings
		Total			20.98	250	11.9	0	0	250	
	Quemerford House & Mill										
2/LPA/14	Quemerford House and Land					20		0		20	Remainder allocation in the Adopted North Wiltshire Local Plan 2011
		Total			0.08	28		8	-	20	Sites (including small sites) completed up to March 2009
		Total			0.00		337.0			20	
Compton Ba	ssett (Map N2)										
2199 1060	RAF Yatesbury Jugglers Lane Yatesbury	K K Partners Ltd	14.0153	Full	12.47	46	3.7	0	0	46	Restoration & Conversion of Former RAF Base into dwellings
NP/NW04	Briar Leaze				1.39	7	5.0	0	0	7	Compton Bassett Neighbourhood Plan Allocation
Table 4.6 : C	hippenham Community Area										
Ref. no	Location	Developer/applicant	Applic. no.	Perm. type	Area (ha.)	Dwllgs.	Density	D built	wellings u/c	n/s	Notes
Chippenham	n (Map N3)										
2141 4290	Land adj. Rowden Lane	Redcliffe Homes	12.4160	Full	3.09	95	30.7	95	5 0	0	Completed since March 2016
2141 5790	Westinghouse Recreation Ground	Linden Homes	11.0134	Full	2.15	76	35.3	0	16	60	
2141 6110	Land at Audley Road	Box Property Group	12.2000	Full	0.09	10	111.1	10	0	0	Completed since March 2016
2141 6410	Parklands Malmesbury Road		14.11382	Full	0.40	11	27.5	6	0	5	

CH1	Patterdown and Rowden					400		0	0	400	Remainder of Chippenham Allocation DPD
2141 6590	Rowden Park Patterdown Road	Redcliffe Homes Ltd Total	14.12118	O/L	127.2	1000		0	0	1000 1400	1000 dwgs. C3, A1-A5, D1 & D2. Primary School.
2141 6500	Part of Former Hygrade Site	McCarthy and Stone	15.03759	Full	0.71	39	54.9	18	21	0	Retirement Appartments
2141 6530	47 Hill Comer Road		16.4349	Detail	0.36	12	33.3	0	4	8	
2141 6570	Langley Park		16.3515	O/L	8.70	378		0	0	378	Remainder of Outline Application
	Langley Park Foundry Lane	Total	16.4273	Full	0.57	400		0	0	400	
2/LA/67	Hunters Moon, Easton Lane	Bloor Homes	13.1747	O/L & Full	32.25	450	14.0	0	0	450	s106 Outline for 450 dwgs (103 in the Full - Phase 1) and primary school
2/LPA/17	Works, Cocklebury Road				0.47	27		0	0	27	Remainder of allocation in the Adopted North Wiltshire Local Plan 2011
		Total			0.47	39 66		39 39	0	0 27	Sites completed up to March 2008
CH2	Rawlings Green					650	)	0	0	650	Chippenham Allocation DPD
Sutton Beng	er (Map N4)										
2572 1630	Faccenda Chicken Factory, High Street	Redrow	12.4072	Detail	3.37	63	18.7	63	0	0	Complete since March 2016
2572 1700	The Park High Street		14.12070	Full	0.66	13	19.7	13	0	0	Complete since March 2016
LA/123	Land adjacent to Sharplands Sutton Lane		16.11427	Full	0.40	10	25.0	0	0	10	
LA/120	Arms Farm High Street		16.4961	O/L	0.64	14	21.9	0	0	14	Permitted 10/04/2017
Langley Bur	rell (Map N3)										
2141 6260	Land at North Chippenham, Hill Corner Road, West of A350, Chippenham		12.0560	O/L	49.27	750	15.2	0	0	750	750 dwgs. 12,710sqm B1,B2, B8. A1, D1, D2. Primary School.
Hullavington	(Map N5)										
2302 1450	Lawn Farm, 21 The Street		13.1316	Full	0.39	14	35.9	14	0	0	Completed since March 2016
Christian Ma	lford (Map N4)										
NP/NW08	Land at the End of Lye Common on the North Side Site HS1				0.24	•	5 25.0	0	0	6	Christian Malford Neighbourhood Plan - Regulation 16
NP/NW09	Redundant Farmyard Site Adjacent to The Old Parlour Site HS2				0.42	6	5 14.3	0	0	6	Christian Malford Neighbourhood Plan - Regulation 16
NP/NW10	Redundant Farmyard Site Adjacent to Fordlands Site HS3				0.20	4	20.0	0	0	4	Christian Malford Neighbourhood Plan - Regulation 16
NP/NW11	Redundant Farmyard Site at Mermaid Farm Site HS4				0.23	6	5 26.1	0	0	6	Christian Malford Neighbourhood Plan - Regulation 16
NP/NW12	Land to the East of Malford Farmhouse Site HS5				0.36	4		0	0	4	Christian Malford Neighbourhood Plan - Regulation 16
NP/NW13	Land to the West of The Bakehouse Site HS6				0.43	4	9.3	0	0	4	Christian Malford Neighbourhood Plan - Regulation 16
	orsham Community Area										
Ref. no	Location	Developer/applicant	Applic. no.	Perm. type	Area [ (ha.)	Owllgs.	Density	Dwe built	ellings u/c	n/s	Notes
Corsham (Ma	ap N6)										
2039 1980	Royal Arthur Park	Lunney Assets Corp.	10.4093	Full	8.38	221	26.4	86	0	135	Retirement Complex including 221 extra care dwellings and 75 bed care home
2201 4040	Corsham Police Station, Priory Street	Princeton Homes Ltd	14.10498	Full	0.28	10	35.7	10	0	0	Completed since March 2016
2201 3900	Land at Copenacre, Bath Road	Copenacre Developments LLP	14.7172	O/L	3.10	100	32.3	0	0	100	
2203 3780	Land to the South of Potley Lane	De Vernon Trustees	16.2523	Detail	3.04	64	21.1	3	27	34	

2201 4070	Land North of Bath Road	Gladman Developments Ltd	13.5188	O/L	9.57	150	15.7	0	0	150	
		Gladinan Developments Ltd									
2201 4090	Land South East of Mod Copenacre Bath Road		15.11882	Detail	1.40	29	20.7	10	19	0	
2201 4080	Land at Bradford Road	Recliffe Homes	16.9292	Detail	9.53	170	17.8	0	0	170	
Box (Map No	5)										
2033 1920	Rudloe Manor, Box Hill	Wingsbridge Ltd	08.0986	Full	1.63	12	7.4	8	2	2	Demolish MOD buildings, convert manor into 2 dwellings and build 10 new dwellings.
2205 3100	Land South of Bradford Road Rudloe	Hannick Homes	13.5724	O/L	4.05	88	21.7	0	0	88	Up to 88 dwellings including affordable housing.
2201 4090	Former MOD Rudloe No. 2 Westwells Road		14.11354	O/L	8.35	180		0	0	180	
Table 4.8 : N	lalmesbury Community Area										
Ref. no	Location	Developer/applicant	Applic. no.	Perm. type	Area D' (ha.)	wllgs. D	Density	Dwe built	ellings u/c	n/s	Notes
Malmesbury	(Man N7)										
		Dadam 9 Minter Cours	07.0075	Det	444	454	20.5	454	0	0	Completed since Month 2000
2520 1970	Cowbridge Mill Cedar House, Riverside, Cowbridge Mill	Redrow & Minton Group Minton Malmesbury Ltd	07.0975 15.3472	Det. Full	4.14 0.27	151 30	36.5 111.1	151 30	0	0	Completed since March 2016 Completed since March 2016
		Total			4.41	181	41.0	181	0	0	
2431 2760	Land South of Filands	Bloor Homes (Swindon)	15.5015	Detail	9.84	180	18.3	56	35	89	Development comprising of 180 dwellings and provision of land for primary school
2523 2030	Manor Farm Corston		15.11955	Full	1.24	13	10.5	0	0	13	
2431 2780	Burnham House	Bouygues UK - Abbeyfield	14.8832	Full	0.49	49	100.6	49	0	0	Construction of ExtraCare Facility. Completed since March 2016.
1 2860	109 & Foxlea Gloucester Road	Boaygood on Tibboynoid	15.5255	Full	0.23	26	113.0	0	26		26 Sheltered Apartments for the Elderly
			15.5255	Full							
NP/NW01	Backbridge Farm Site 3A & Punters Farm Site 15				12.61	170	13.5	0	0	170	Malmesbury Neighbourhood Plan
NP/NW02	Burton Hill Site 6, Malmesbury PCC Site 11 & Malmesbu PCC Site 10	ury			4.56	39	3.7	0	0	39	Malmesbury Neighbourhood Plan
Ashton Keyi	nes (Map N8)										
2019 1700	Wheatleys Farm High Road		14.11978	O/L	1.53	18	11.8	0	0	18	
NP/NW06					0.50	11		0	0		Ashtar Kaynar Neighbaurhaad Dlan
	A B Carter Haulage Contractors, 14 Happy Land				0.50	- ''	22.0	U	U	11	Ashton Keynes Neighbourhood Plan
Great Some	rford (Map N9)										
2252 1610	Brook Farmhouse		13.5915	Det.	1.36	30	22.1	0	0	30	
NP/NW14	Seagry Road (NP1)				0.78	12	15.4	0	0	12	Great Somerford Neighbourhood Plan - Regulation 16
NP/NW15	Dauntsey Road (NP2)				0.43	7	16.3	0	0	7	Great Somerford Neighbourhood Plan - Regulation 16
NP/NW16	Frog Lane (NP3)				0.15	2	13.3	0	0	2	Great Somerford Neighbourhood Plan - Regulation 16
NP/NW17	Land Adjacent to Brook Farm (NP4)				0.41	8	19.5	0	0	8	Great Somerford Neighbourhood Plan - Regulation 16
NP/NW18	Land behind the Old Police House (NP5)				0.21	6	28.6	0	0	6	Great Somerford Neighbourhood Plan - Regulation 16
NP/NW19	Broadfield Farm (NP8)				1	18	18.0	0	0	18	Great Somerford Neighbourhood Plan - Regulation 16
Little Somer	ford (Map N9)										
	Hill House Nursing Home		09.0362	Full	0.44	12	27.3	0	0	12	12 Extra Care units
Crudwell (M				-	<del></del>			-	-	-=	
•											
2222 2520	Ridgeway Farm Tetbury Lane		16.9797	Detail	0.47	10	21.3	0	0	10	

Ref. no	Location	Developer/applicant	Applic. no.	Perm. type		Dwllgs. D	ensity		ellings		Notes
					(ha.)			built	u/c	n/s	
Royal Woott	on Bassett (Map N11)										
	Former St Ivel site, Station Road										
2591 3050	Former Beaufort Brewery, St Ivel, Station Road	Castlewood Commercial Properties Ltd	11.3978	Full	0.34 7.35	18 414	52.9 56.3	18 414	0	0	Completed since March 2016
		Total			7.69	432	56.2	432	0	0	Sites completed up to March 2016
2591 2980	Land at Brynard's Hill	Wainhomes	10.2399	Full	4.77	100	21.0	100	0	0	Completed since March 2016
2001 2000	Land at Brynard 5 min	Wainhomes	10.3055	Full	3.60	50	13.9	50	0	0	Completed since March 2016
		Wainhomes	12.4026	Full	1.24	43	34.7	43	0	0	Completed since March 2016
		Wainhomes	15.10486	Full	5.86	92	15.7	0	7	85	
		Total			15.47	285	18.4	193	7	85	
2591 3020	Gerard Buxton Sports Ground, Rylands Way	Persimmon Homes	12.3941	Full	3.09	129	41.7	119	4	6	Revision to N08.0024 with a reduction in dwellings and demolition of 19 Longleaze.
2599 2900	Wiltshire Golf & Country Club Vastern	Wiltshire Leisure Village Ltd	14.11318	Full	6.10	30	4.9	12	0	18	Flexible Use for Retirement Accommodation for over 55's
NP/NW20	Land off Maple Drive				4.76	110	23.1	0	0	110	Royal Wootton Bassett Neighbourhood Plan - Regulation 16
Purton (Map	N12)										
	Moredon Bridge, Purton Road										
2520 2700	Land at Moredon Bridge	Wainhomes	11.2763	Full	2.78 12.73	56 194	20.1	56 194	0 0	0	Completed since March 2016
		Total			15.51	250	15.2 16.1	250	0	0	Sites completed up to March 2015
2510 2710	Ridgeway Farm, Common Platt	Toylor Wimpoy	10.4575	O/L	0.14	60	428.6	0	0	60	Personal of Outline application
2519 2710	Ridgeway Farm, Common Platt, Lydiard Millicent	Taylor Wimpey Taylor Wimpey	13.1615	Detail	7.86	218	27.7	214	1	3	Remainder of Outline application Phase 1
		Taylor Wimpey	14.10200	Detail	22.00	422	19.2	158	39	225	That I
		Total			30.00	700	23.3	372	40	288	
Lyneham (M	ap N13)	Total			30.00	700	25.5	372	40	200	
2422 1640	23 Calne Road		13.2365	Full	0.15	10	66.7	10	0	0	Completed since March 2016
2422 1720	81 The Green		14.10444	Full	0.50	15	30.0	0	0	15	Extra Care Facility with Guest Bedrooms
Cricklade (M			14.10444	T GIII	0.00	10	00.0	Ü	Ü	10	Exit data rading with deed bedooms
2211 2510	Stones Farm, West Mill Lane		15.9960	O/L	0.77	25	32.5	0	0	25	
2211 2520	Land at The Forty Cricklade		13.7132	O/L	2.98	70	23.5	0	0	70	
Table 4.10· F	Gradford on Avon Community Area										
Ref. no	Location	Developer/applicant	Applic. no.	Perm. type		Dwllgs. D	ensity		ellings	-/-	Notes
Bradford on	Avon (Map W1)				(ha.)			built	u/c	n/s	
5041 3590	Kingston Mills, Kingston Road	Taylor Woodrow Developments Ltd	06.2394	Full	2.37	170	71.7	169	1	0	Mixed use residential/offices/retail
5041 4010	Land South West Of Kingston Farm Buildings	CG Fry & Sons Ltd	13.0643	Full	7.76	138	17.8	0	37	101	Mixed Use development comprising 138 dwellings
5041 4080	Land north of Holt Road and Cemetery Lane	Spitfire Homes Ltd	14.7689	O/L	3.36	60	17.9	0	0	60	60 dwellings (including affordable dwellings)

1.60

40

41.3

0 0 66 Holt Neighbourhood Plan

NP/NW05 The Tannery

l able 4.11 :	Melksham Community Area										
Ref. no	Location	Developer/applicant	Applic. no.	Perm. type	Area Di (ha.)	wllgs. De	ensity	Dwel built	llings u/c	n/s	Notes
Melksham (N	Map W3)										
	Land east of Melksham										
5290 3140	Land North of Cranesbill Road	Guildhall Estates (East Melksham) Ltd	14.0211	Full	0.73	17	23.3	17	0	0	Completed since March 2016
		Total			26.07 26.80	755 772	29.0 28.8	755 772	0	0	Sites completed up to March 2014
5299 2940	Forest And Sandridge Church Of England School		13.0527	Full	0.57	12	21.1	12	0	0	Completed since March 2016
5281 4050	Blenheim House Care Centre	Majestic 3 Ltd	13.1153	Full	0.32	15	46.9	15	0	0	Demolition of care home & construction of close care units. Completed since March 2016
5281 3670	Former George Ward School, Shurnhold	Persimmon Homes (Wessex)	14.11295	Detail	7.34	261	35.6	119	34	108	
5281 4140	3 Lowbourne	Applewood Designs Ltd	13.7076	Full	0.17	17	100.0	0	0	17	Demolition of existing club building and erection of 17 flats
5281 4170	Land off Lewington Close and Longford Road	Selwood Housing	14.4399	Full	0.30	12	40.0	12	0	0	Completed since March 2016
5281 4160	303 Sandridge Common	Newland Homes Ltd	15.11559	Full	0.54	24	44.4	24	0	0	Completed since March 2016
5281 4190	Withleigh House Spa Road		16.9536	Full	0.38	31	81.6	0	31	0	31 Retirement Living apartments
5281 4280	Land North Of Sandridge Common Sandridge Road	Robert Hitchins Ltd	15.12454	O/L	3.13	100	31.9	0	0	100	
5290 2970	Land East of Spa Road		14.10461	O/L	20.51	450	21.9	0	0	450	
5290 3190	Land South of Western Way Bowerhill		16.1123	O/L	11.39	235	20.6	0	0	235	235 dwellings and primary school
LA/121	Land East Of Semington Road		16.0497	O/L	8.03	150	18.7	0	0	150	150 dwellings and new village hall
Semington (	Map W4)										
5332 1460	Land at St George's Road		16.1678	O/L	2.33	24	10.3	0	0	24	
	Trowbridge Community Area										
Ref. no	Location	Developer/applicant	Applic. no.	Perm. type	Area Di (ha.)	wllgs. De	ensity	Dwel built	llings u/c	n/s	Notes
Trowbridge	(Man W5)										
	(map 110)										
5/LPA/21	Court Street					70		0	0	70	Residual of the allocation in the Adopted West Wiltshire District Plan 2011
		Total			0.24 0.24	70 42 112	175.0	0 42 42	0 0 0	70 0 70	Residual of the allocation in the Adopted West Wiltshire District Plan 2011 Sites completed up to March 2015
5/LPA/21	Court Street		08 0896	Full	0.24	42 112		42 42	0	0	
		Total  Wainhomes (South West) Holdings Ltd Wiltshire Council	08.0896 16.5154	Full Full	0.24 10.44 0.90	42 112 277 50	26.5 55.6	42 42 226 0	0 0 0	0 70 1 50	Sites completed up to March 2015  50 affordable homes
5/LPA/21	Court Street  Land at Southview Farm	Wainhomes (South West) Holdings Ltd			0.24 10.44	42 112 277	26.5	42 42 226	0 0	0 70	Sites completed up to March 2015
5/LPA/21	Court Street  Land at Southview Farm	Wainhomes (South West) Holdings Ltd Wiltshire Council			0.24 10.44 0.90 0.88	42 112 277 50 23	26.5 55.6 26.1	42 42 42 226 0 23	0 0 0 0 0	0 70 1 50 0	Sites completed up to March 2015  50 affordable homes
5/LPA/21 5411 6491 5411 7890 5411 7710	Court Street  Land at Southview Farm Land at Sparrow Street, Southview Park  Land North East of Green Lane Farm  Castlemead	Wainhomes (South West) Holdings Ltd Wiltshire Council Total Abbey Developments Persimmon Homes (Wessex)	16.5154 11.1932 11.0466	Pull Det Det.	0.24 10.44 0.90 0.88 12.22 4.95	42 112 277 50 23 350 174	26.5 55.6 26.1 28.6 35.2	42 42 42 226 0 23 249 174	0 0 0 0 0 0	0 70 1 50 0 51 0	Sites completed up to March 2015  50 affordable homes Sites completed up to March 2012  Completed Since March 2016  Completed since March 2016
5/LPA/21 5411 6491 5411 7890 5411 7710 5411 7710	Court Street  Land at Southview Farm Land at Sparrow Street, Southview Park  Land North East of Green Lane Farm  Castlemead Castlemead	Wainhomes (South West) Holdings Ltd Wiltshire Council  Total  Abbey Developments  Persimmon Homes (Wessex) Barton Willmore	11.1932 11.0466 14.11125	Det Det. Det.	0.24 10.44 0.90 0.88 12.22 4.95 1.69 3.63	277 50 23 350 174	26.5 55.6 26.1 28.6 35.2 32.5 19.3	42 42 42 226 0 23 249 174	0 0 0 0 0 0 0 0 0 0 0 0 0 0 0 0 0 0 0 0	0 70 1 50 0 51 0	Sites completed up to March 2015  50 affordable homes Sites completed up to March 2012  Completed Since March 2016  Completed since March 2016  Completed since March 2016
5/LPA/21 5411 6491 5411 7890 5411 7710	Court Street  Land at Southview Farm Land at Sparrow Street, Southview Park  Land North East of Green Lane Farm  Castlemead	Wainhomes (South West) Holdings Ltd Wiltshire Council Total Abbey Developments Persimmon Homes (Wessex)	16.5154 11.1932 11.0466	Pull Det Det.	0.24 10.44 0.90 0.88 12.22 4.95 1.69 3.63 0.85 1.12	42 112 277 50 23 350 174 55 70 28 40	26.5 55.6 26.1 28.6 35.2 32.5 19.3 32.9 35.7	42 42 42 226 0 23 249 174 55 70 28 40	0 0 0 0 0 0 0	0 70 1 50 0 51 0	Sites completed up to March 2015  50 affordable homes Sites completed up to March 2012  Completed Since March 2016
5/LPA/21 5411 6491 5411 7710 5411 7710 5411 7710 5411 7710	Court Street  Land at Southview Farm Land at Sparrow Street, Southview Park  Land North East of Green Lane Farm  Castlemead Castlemead Castlemead	Wainhomes (South West) Holdings Ltd Wiltshire Council  Total  Abbey Developments  Persimmon Homes (Wessex) Barton Willmore Barton Willmore	11.1932 11.0466 14.11125 14.3248	Det  Det. Det. Det. Det.	0.24 10.44 0.90 0.88 12.22 4.95 1.69 3.63 0.85	42 112 277 50 23 350 174 55 70 28	26.5 55.6 26.1 28.6 35.2 32.5 19.3 32.9	226 0 23 249 174 55 70 28	0 0 0 0 0 0 0	0 70 1 50 0 51 0	Sites completed up to March 2015  50 affordable homes Sites completed up to March 2012  Completed Since March 2016
5/LPA/21 5411 6491 5411 7710 5411 7710 5411 7710 5411 7710	Court Street  Land at Southview Farm Land at Sparrow Street, Southview Park  Land North East of Green Lane Farm  Castlemead Castlemead Castlemead	Wainhomes (South West) Holdings Ltd Wiltshire Council  Total  Abbey Developments  Persimmon Homes (Wessex) Barton Willmore Barton Willmore Persimmon (Wessex)	11.1932 11.0466 14.11125 14.3248	Det  Det. Det. Det. Det.	0.24 10.44 0.90 0.88 12.22 4.95 1.69 3.63 0.85 1.12 13.70	42 112 277 50 23 350 174 55 70 28 40 457	26.5 55.6 26.1 28.6 35.2 32.5 19.3 32.9 35.7 33.4	226 0 23 249 174 55 70 28 40 457	0 0 0 0 0 0 0	0 70 1 50 0 51 0 0 0 0 0 0	Sites completed up to March 2015  50 affordable homes Sites completed up to March 2012  Completed Since March 2016
5/LPA/21 5411 6491 5411 7710 5411 7710 5411 7710 5411 7710	Court Street  Land at Southview Farm Land at Sparrow Street, Southview Park  Land North East of Green Lane Farm  Castlemead Castlemead Castlemead Castlemead	Wainhomes (South West) Holdings Ltd Wiltshire Council  Total  Abbey Developments  Persimmon Homes (Wessex) Barton Willmore Barton Willmore Persimmon (Wessex)  Total	11.1932 11.0466 14.11125 14.3248 15.4073	Det Det. Det. Det. Det. Det. Det.	0.24 10.44 0.90 0.88 12.22 4.95 1.69 3.63 0.85 1.12 13.70 20.99	42 112 277 50 23 350 174 55 70 28 40 457 650	26.5 55.6 26.1 28.6 35.2 32.5 19.3 32.9 35.7 33.4 31.0	42 42 42 226 0 23 249 174 55 70 28 40 457 650	0 0 0 0 0 0 0	0 70 1 50 0 51 0 0 0 0 0 0 0	Sites completed up to March 2015  50 affordable homes Sites completed up to March 2012  Completed Since March 2016  Sites completed up to March 2016  Sites completed up to March 2016
5/LPA/21  5411 6491  5411 7710  5411 7710  5411 7710  5411 7710  5411 77580	Court Street  Land at Southview Farm Land at Sparrow Street, Southview Park  Land North East of Green Lane Farm  Castlemead Castlemead Castlemead Castlemead Terry's Social Club, Hill Street	Wainhomes (South West) Holdings Ltd Wiltshire Council  Total  Abbey Developments  Persimmon Homes (Wessex) Barton Willmore Barton Willmore Persimmon (Wessex)  Total	11.1932 11.0466 14.11125 14.3248 15.4073	Det. Det. Det. Det. Det. Full	0.24  10.44 0.90 0.88 12.22 4.95  1.69 3.63 0.85 1.12 13.70 20.99 0.07	42 112 277 50 23 350 174 55 70 28 40 457 650	26.5 55.6 26.1 28.6 35.2 32.5 19.3 32.9 35.7 33.4 31.0 228.6	42 42 42 226 0 23 249 174 55 70 28 40 457 650	0 0 0 0 0 0 0 0	0 70 1 50 0 51 0 0 0 0 0 0 0	Sites completed up to March 2015  50 affordable homes Sites completed up to March 2012  Completed Since March 2016  Sites completed up to March 2016  Sites completed since March 2016  Completed since March 2016
5/LPA/21 5411 6491 5411 7710 5411 7710 5411 7710 5411 7710 5411 7750 5411 7580	Court Street  Land at Southview Farm Land at Sparrow Street, Southview Park  Land North East of Green Lane Farm  Castlemead Castlemead Castlemead Castlemead Castlemead Terry's Social Club, Hill Street Adcroft Villa 1a Adcroft Drive	Wainhomes (South West) Holdings Ltd Wiltshire Council  Total  Abbey Developments  Persimmon Homes (Wessex) Barton Willmore Barton Willmore Persimmon (Wessex)  Total  Upsalls Property Mangement	11.1932 11.0466 14.11125 14.3248 15.4073 09.2934 13.3058	Det Det. Det. Det. Det. Full	0.24  10.44 0.90 0.88 12.22 4.95  1.69 3.63 0.85 1.12 13.70 20.99 0.07	42 112 277 50 23 350 174 55 70 28 40 457 650	26.5 55.6 26.1 28.6 35.2 32.5 19.3 32.9 35.7 33.4 31.0 228.6 90.9	42 42 42 226 0 23 249 174 55 70 28 40 457 650	0 0 0 0 0 0 0 0 0 0 0 0	0 70 1 50 0 51 0 0 0 0 0 0 0 0	Sites completed up to March 2015  50 affordable homes Sites completed up to March 2012  Completed Since March 2016  Completed since March 2016  Completed since March 2016  Completed since March 2016  Sites completed up to March 2016  Sites completed since March 2016  Completed since March 2016  Completed since March 2016  Completed since March 2016
5/LPA/21  5411 6491  5411 7890  5411 7710 5411 7710 5411 7710  5411 7750  5411 7590  5411 7710	Court Street  Land at Southview Farm Land at Sparrow Street, Southview Park  Land North East of Green Lane Farm  Castlemead Castlemead Castlemead Castlemead Castlemead Castlemead Castlemead Terry's Social Club, Hill Street Adcroft Villa 1a Adcroft Drive Parcel P8 and P9B Land to the South of Paxcroft Mead	Wainhomes (South West) Holdings Ltd Wiltshire Council  Total  Abbey Developments  Persimmon Homes (Wessex) Barton Willmore Barton Willmore Persimmon (Wessex)  Total  Upsalls Property Mangement	11.1932 11.0466 14.11125 14.3248 15.4073 09.2934 13.3058 15.11267	Det Det. Det. Det. Det. Det. Full Full	0.24 10.44 0.90 0.88 12.22 4.95 1.69 3.63 0.85 1.12 13.70 20.99 0.07 0.11	42 112 277 50 23 350 174 55 70 28 40 457 650	26.5 55.6 26.1 28.6 35.2 32.5 19.3 32.9 35.7 33.4 31.0 228.6 90.9	42 42 42 226 0 23 249 174 55 70 28 40 457 650	0 0 0 0 0 0 0 0 0 0 0 0 0 0 0 0 0 0 0	0 70 1 50 0 51 0 0 0 0 0 0 0 0	Sites completed up to March 2015  50 affordable homes Sites completed up to March 2012  Completed Since March 2016  Completed since March 2016  Completed since March 2016  Completed since March 2016  Sites completed up to March 2016  Sites completed since March 2016  Completed since March 2016  Completed since March 2016  Completed since March 2016
5/LPA/21  5411 6491  5411 7890  5411 7710 5411 7710 5411 7710 5411 7750 5411 7590 5411 7710  5411 8490	Court Street  Land at Southview Farm Land at Sparrow Street, Southview Park  Land North East of Green Lane Farm  Castlermead Castlermead Castlermead Castlermead Castlermead Castlermead Castlermead Castlermead Castlermead Land Addroft Drive  Parcel P8 and P9B Land to the South of Paxcroft Mead Land adjacent to Elmhurst Hilperton Road	Wainhomes (South West) Holdings Ltd Wiltshire Council  Total  Abbey Developments  Persimmon Homes (Wessex) Barton Willmore Barton Willmore Persimmon (Wessex)  Total  Upsalls Property Mangement  Persimmon (Wessex)	11.1932 11.0466 14.11125 14.3248 15.4073 09.2934 13.3058 15.11267 15.4948	Det Det. Det. Det. Det. Det. Full Full Full	0.24 10.44 0.98 0.88 12.22 4.95 1.69 3.63 0.85 1.12 13.70 20.99 0.07 0.11 0.57	42 112 277 50 23 350 174 55 70 28 40 457 650 16 10 26	26.5 55.6 26.1 28.6 35.2 32.5 19.3 32.9 36.7 33.4 31.0 228.6 90.9 45.6	42 42 226 0 0 23 249 174 55 70 28 40 457 650 16 10	0 0 0 0 0 0 0 0 0 0 0 0 0 0 0 0 0 0 0	0 70 1 50 0 51 0 0 0 0 0 0 0 0 0	Sites completed up to March 2015  50 affordable homes Sites completed up to March 2012  Completed Since March 2016
5/LPA/21  5411 6491  5411 7890  5411 7710  5411 7710  5411 7710  5411 7750  5411 7590  5411 7710  5411 8490  5411 8490	Court Street  Land at Southview Farm Land at Sparrow Street, Southview Park  Land North East of Green Lane Farm  Castlemead Castleme	Wainhomes (South West) Holdings Ltd Wiltshire Council  Total  Abbey Developments  Persimmon Homes (Wessex) Barton Willmore Barton Willmore Persimmon (Wessex)  Total  Upsalls Property Mangement  Persimmon (Wessex)  McCarthy & Stone	11.1932 11.0466 14.11125 14.3248 15.4073 09.2934 13.3058 15.11267 15.4948 16.3974	Pull  Det  Det. Det. Det. Det. Det. Full Full Full Full	0.24 10.44 0.90 0.88 12.22 4.95 1.69 3.63 0.85 1.12 13.70 20.99 0.07 0.11 0.57 1.00 0.60	42 112 277 50 23 350 174 55 70 28 40 457 650 16 10 26 20 40	26.5 55.6 55.6 26.1 28.6 35.2 32.5 19.3 32.9 35.7 33.4 31.0 228.6 90.9 45.6 20.0 66.7	42 42 226 0 23 249 174 55 70 28 40 457 650 16 10 26	0 0 0 0 0 0 0 0 0 0 0 0 0 0 0 0 0 0 0	0 70 1 50 0 51 0 0 0 0 0 0 0 0	Sites completed up to March 2015  50 affordable homes Sites completed up to March 2012  Completed Since March 2016  Retirement living apartments

Table 4.13: Warminster Community Area Ref. no Location Developer/applicant Applic. no. Perm. type Area Dwllgs. Density Dwellings Warminster (Map W6) 5/LPA/38 Land at Market Place / East Street Remainder of (30 dwgs) allocation in the Adopted West Wiltshire District Plan 2011. 5441 6570 Land To Rear Of 62 And 66 Market Place 14.0484 88.9 5441 6600 Auto Electrics 14.2782 Full 0.07 42.9 5441 6530 Made to Measure Ltd Carsons Yard 13.3919 Full 0.04 25.0 0 Completed since March 2016 5441 6670 20 Market Place 15.9429 Full 0.00 250.0 Ω 0 0.31 23 74.2 23 Sites (including small sites) completed up to March 2014 Total 0.51 5/LPA/55 Land at West Street Remainder of allocation in the Adopted West Wiltshire District Plan 2011. 0.04 25.0 Ω 0 Sites (including small sites) completed up to March 2005 Total 0.04 12 300.0 0 11 Rear of Westbury Road 5/LPA/58 Remainder of allocation in the Adopted West Wiltshire District Plan 2011. 14.7406 5441 6290 Full 0.19 0 5441 5760 13.3824 1.5 Completed since March 2016 Full 1.33 0 0 Sites (including small sites) completed up to March 2014 3 97 Total 5 49 5441 6330 Warminster United Services Club 10.2407 Full 0.13 12 92.3 12 Completed since March 2016 Ω Ω 5441 6340 R&R Coaches Ltd, Bishopstrow Road 14.0823 Full 0.33 10 30.3 0 10 0 Build 10 dwellings on previous coach depot 5441 6730 Fairview House Gipsy Lane Selwood Housing 14.5980 0.29 12 41.4 12 0 Completed since March 2016 WCS/NW7 West of Warminster 697 697 Remainder of (900 dwgs) Wiltshire Core Strategy Proposed Allocation 5441 6860 Land to west of St Andrews Road Redrow Homes Ltd 14.6562 Full 203 203 5/LPA/59 Station Road 30 0 30 Allocation in the Adopted West Wiltshire District Plan 2011. Table 4.14: Westbury Community Area Ref. no Dwellings Location Developer/applicant Applic. no. Perm. type Area Dwllgs. Density Notes (ha.) built u/c n/s Westbury (Map W7) 5461 3105 Oakdene, Leigh Park Persimmon Homes Ltd. 3.54 99.0381 Det. 104 29.4 98 0 Sites completed up to March 2013. In previous years the Local Centre was included in the 1009 Local Plan area in error. 32 39 1009 31.2 Total 35 93 1113 31.0 1107 Site returned to large sites table due to discharge of conditions showing the permission is 5182 1400 Heywood House, Park Lane 07.1377 27 Extant Full 2.55 27 10.6 0 0 Land at Slag Lane and Hawkeridge Road David Wilson Homes 5461 4250 10.3406 Full 3.77 117 31.0 117 0 Completed since March 2016 5461 4370 Land at The Mead Barratt Homes (Bristol) 14.10977 8.87 220 24.8 96 16 108 Det. Bell Orchard 5461 4490 Selwood Housing 14.12035 Full 0.21 11 52.4 11 0 0 Completed since March 2016 5461 4520 Land West of Dartmoor Road Persimmon Homes (Wessex) 14.7665 Full 0.37 14 37.8 14 0 Completed since March 2016 5461 4630 Land at Westbury Sailing Lake, Station Road Square Bay (Westbury) LLP 15.12551 O/L 21.86 300 13.7 0 300 5461 4660 Westbury and District Hospital The Butts 15.11604 2.34 58 24.8 0 0 5461 4670 Land North of Bitham Park Trowbridge Road Robert Hitchins Ltd 14.9262 O/L 11.21 300 26.8

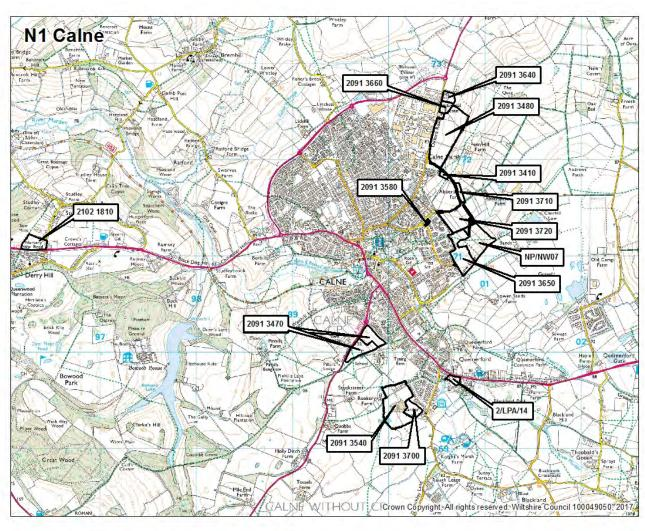
5/LPA/49

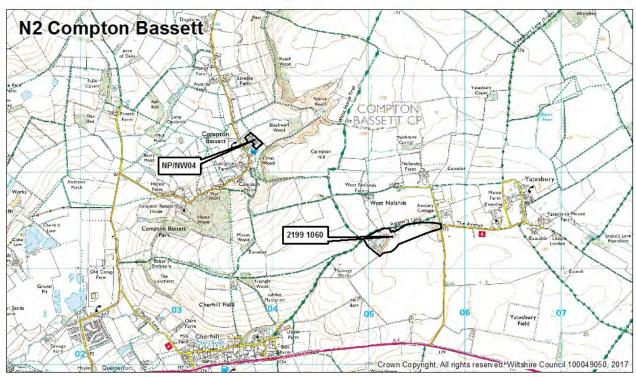
Land off Oldfield Road

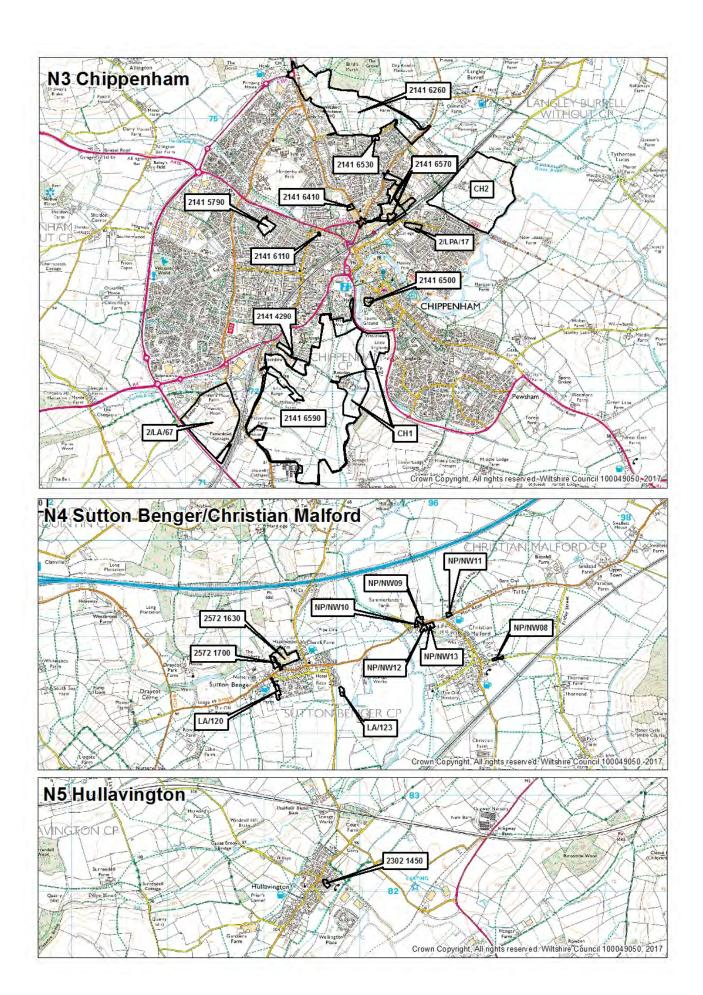
30

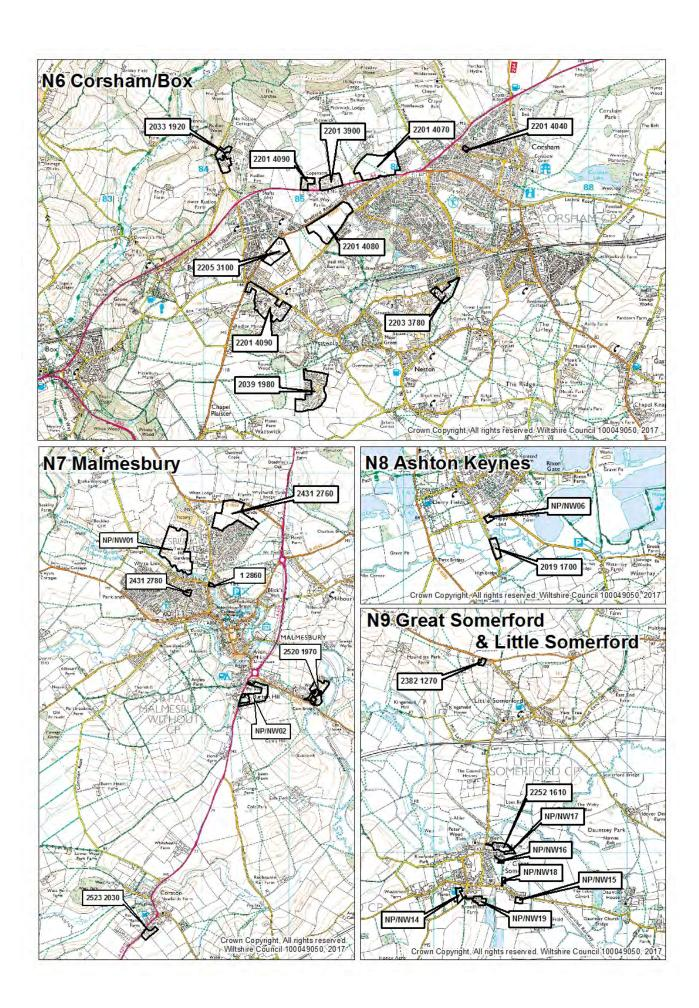
30 Allocation in the Adopted West Wiltshire District Plan 2011.

## North - site location maps

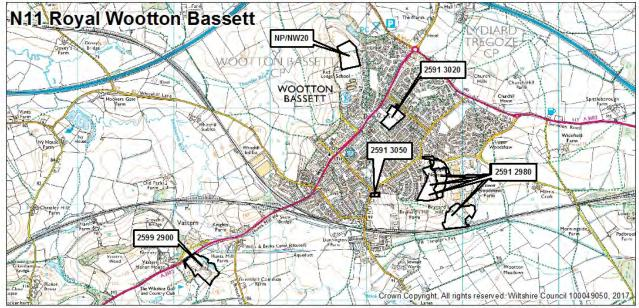


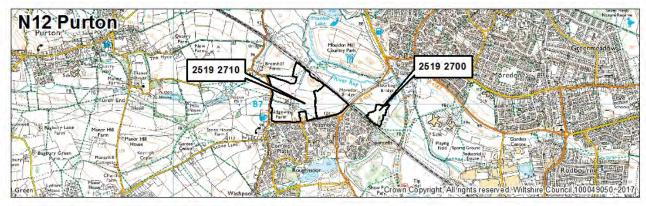








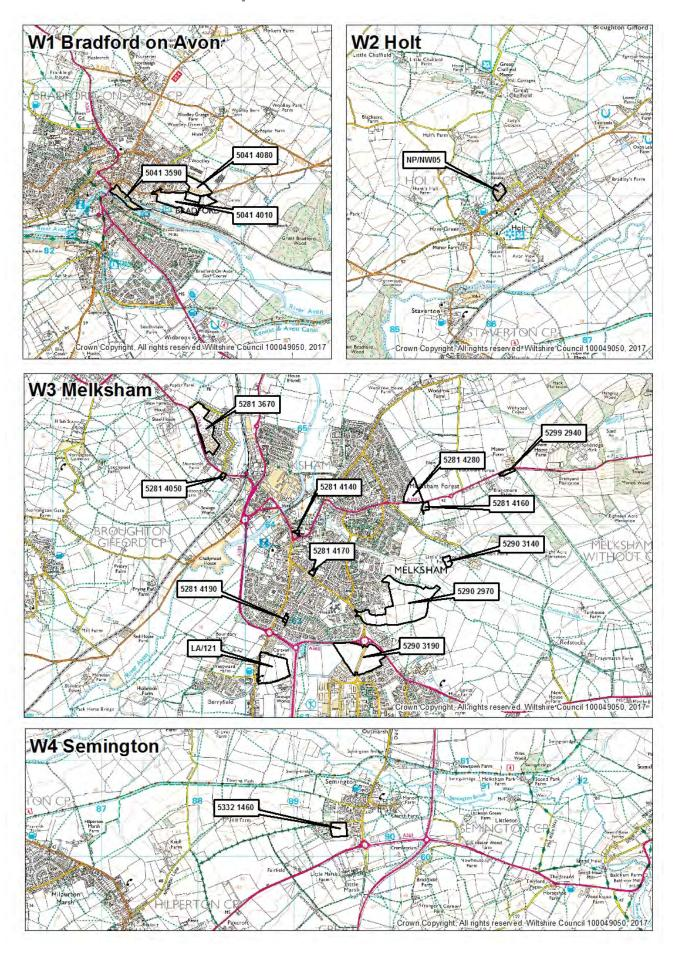


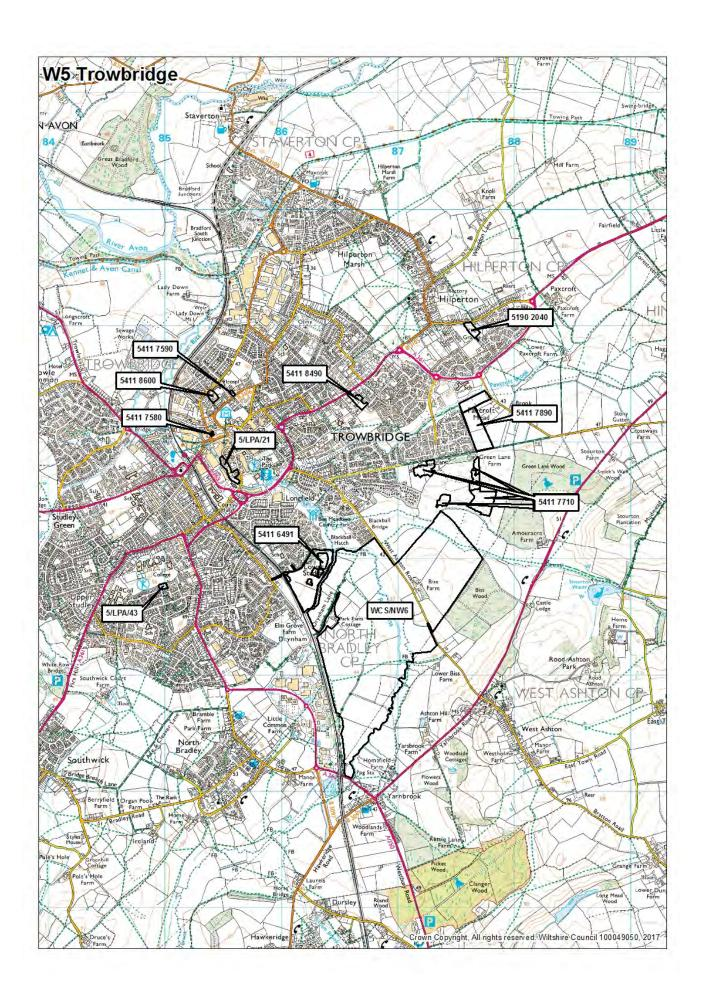


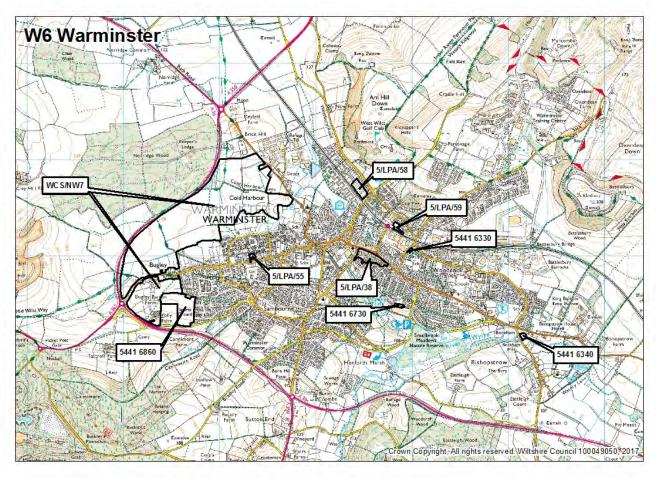


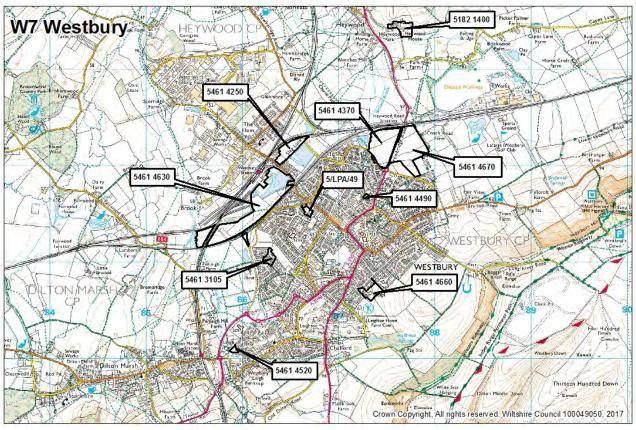


## West - site location maps









#### South - large sites tables 4.15 - 4.19 - Amesbury, Mere, Salisbury, Wilton and Southern Wiltshire Community Areas

Ref.no	Amesbury Community Area  Location	Developer/applicant	Applic no	Perm. type	Area	Dwllgs.	Density	Г	wellings		Notes
Kel.IIO	Location	Бечеюрег/аррпсанс	Applic. no.	генн. туре	(ha.)	Dwiigs.	Density	built	u/c	n/s	Notes
					()						
mesbury (	Map SAL1)										
	Kings Gate, Amesbury										
VCS/S1	Lond to the points of Archara Cata	Danimona Hamas	44.0000	Deteil	0.74	182		0	0	182	Remainder of the allocation in the Adopted South Wiltshire Core Strategy.
3041 2790	Land to the south of Archers Gate	Persimmon Homes Bovis Homes	14.6993 15.10691	Detail Detail	2.71 3.78	129 153		126 0	0	3 153	
		Bloor Homes (Newbury)	16.0124	Detail	5.18	143		64	26	53	
		,	16.4139	Detail	0.94	60		0	60	0	60 new extra care apartments
041 2790	Land to the south and west of the Archers Gate	Bloor Homes	15.2530	O/L	29.00	515		0	0	515	515 dwellings, country park, primary school & children's play area
		Total Kings Gate			4.38 45.99	118 1300	26.9406 28.3	118 308	0 86	906	Sites completed up to March 2016
		rotal rangs Gate			40.00	1000	20.0	000	- 00	300	
8041 2760	37/39 High Street, Amesbury	Pro Vision	12.1491	Full	0.18	13	72.2	13	0	0	Completed since March 2016
8041 2830	Land adjacent Hideaway Garage London Road		15.6962	Full	0.14	12	85.7	0	0	12	Erection of 12 flats
3041 2850	Land adjacent to 15 Butterfield Drive		15.10374	Full	0.2	10	50.0	10	0	0	Completed since March 2016
Allington (N	fap SAL1)										
3023 1100	Land off A338 and Bourne View Allington		15.3668	O/L	1.82	24	13.2	0	0	24	
Durrington	(Map SAL1)										
3279 2210	Land north of The Packway and east of Larkhill		15.5540	Full	29.17	444	15.2	0	0	444	Military Housing. These figures are not included in Tables 1-3.
Bulford (Ma	p SAL1)										
3141 1410	Land South west of Bulford Road extending to Doubl Hedges	le	15.4006	Full	4.25	101	23.8	0	0	101	Military Housing. These figures are not included in Tables 1-3.
dmiston (N	lap SAL2)										
3373 2000	50 Winterslow Road (rear of Chalk House) Porton		14.2043	Full	1.33	20	15.0	0	0	20	
NP/S01	Southway, Porton Camp PC1				0.96	15	15.6	0	0	15	Idmiston Neighbourhood Plan
NP/S02	Land off Church Road, Idmiston ID1				0.41	2	4.9	0	0	2	Idmiston Neighbourhood Plan
NP/S03	Land adjoining P7A, Idmiston Rd, Porton P7B				0.61	10	16.4	0	0	10	Idmiston Neighbourhood Plan
NP/S04	Land opposite Horefield Estate, Idmiston Road, Porton P7A				0.57	10	17.5	0	0	10	Idmiston Neighbourhood Plan
NP/S05	Land between Porton Road & Beech End, Tidworth Road, Porton P12				1.31	10	7.6	0	0	10	Idmiston Neighbourhood Plan
NP/S06	Land on north side of Winterslow Rd, adjoining P1A to the east P1B	e			1.03	10	9.7	0	0	10	Idmiston Neighbourhood Plan
NP/S07	Land on north side of Winterslow Rd, east of rail bridge, Porton P1A				0.9	10	11.1	0	0	10	Idmiston Neighbourhood Plan
NP/S08	Land off Buller Park, opposite Porton Hotel, Porton P4B				0.39	5	12.8	0	0	5	Idmiston Neighbourhood Plan
NP/S09	Land off Gomeldon Road, West Gomeldon G1				0.21	1	4.8	0	0	1	Idmiston Neighbourhood Plan
IP/S10	Land at St Judes, East Gomeldon Rd, East Gomeldon G5				0.06	1	16.7	0	0	1	Idmiston Neighbourhood Plan

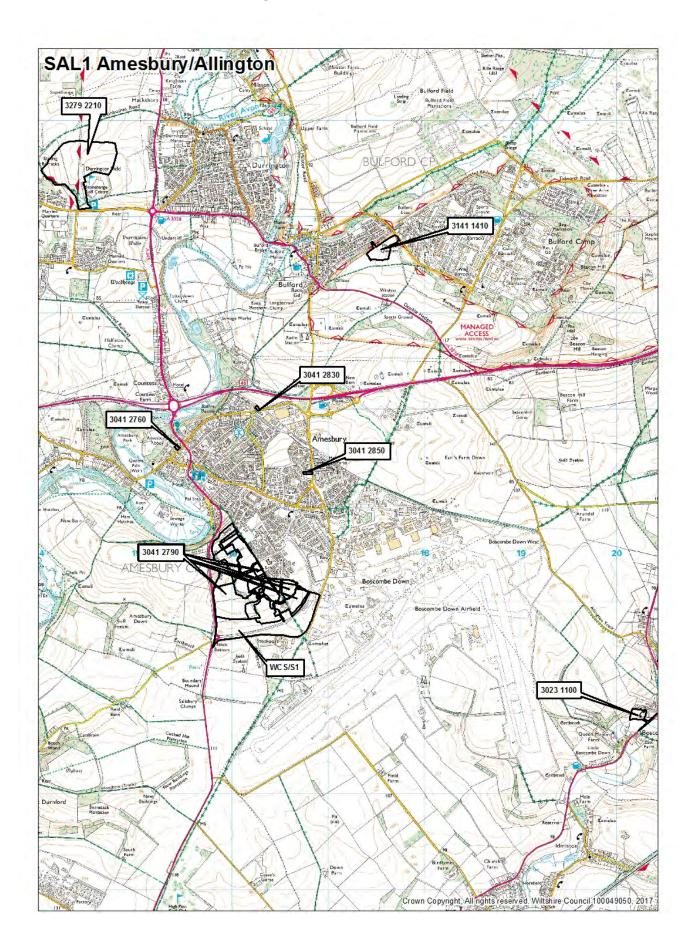
Table 4.16 : Mere Community Area Ref.no Location Developer/applicant Applic. no. Perm. type Area Dwllgs. Density \_\_\_\_\_ Dwellings Notes (ha.) built u/c n/s Mere (Map SAL3) 3421 2870 Land at The Hill Brush Co Ltd Woodlands Road C G Fry Ltd 14.678 O/L 2.22 75 33.8 0 0 75 Remainder of Outline permission 3421 2870 Land at The Hill Brush Co Ltd Woodlands Road C G Fry Ltd 14.678 Full 1.75 59 33.7 0 0 59 Demolition factory and build 134 dwellings 0 0 134 3.97

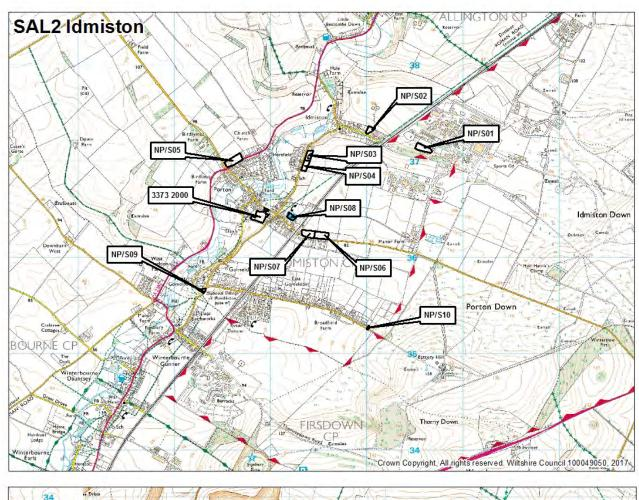
Ref.no	Location	Developer/applicant	Applic. no.	Perm. type	Area D	wllgs. D	ensity	Dv	vellings		Notes
				,,,-	(ha.)	9		built	u/c	n/s	
isbury (N	Map SAL4)										
11 1020	Castle Road	Trustees of M.J. Benson	74.0059	Full	1.21	33	27.3	0	0	33	Minimal site works prevents expiry.
00 1664	Area 2, Castle View	Persimmon Homes (Wessex) Ltd	07.1485	Det.	2.74	78	28.5	78	0	0	Completed since March 2016
00 1730	Local Centre, Old Sarum	Persimmon Homes (Wessex) Ltd	12.1829	Det.	0.67	30	44.8	16	14	0	Shops and doctors surgery the flats above. Permitted on Appeal.
100 1750	Area 9A/9B Old Sarum	Persimmon Homes (Wessex) Ltd	14.5623	Full	2.58	38	14.7	33	5	0	Erection of 38 dwellings
		-			15.56	678	43.6	678	0	0	Sites completed up to March 2015
		Total Old Sarum			21.55	824	38.2	805	19	0	
00 1720	Land North, West and South of Bishopdown Farm	David Wilson Homes	09.1943	Full	15.00	500	33.3	466	30	4	
00 1740	Land to the East of A345 and West of Old Sarum	Catesby Land Limited	15.7253	Detail	49.16	673	13.7	146	32	495	
PA/11	Old Manor Hospital South					5		0	0	5	Remainder of allocation in the Adopted Salisbury District Local Plan
511 9830	Land Adjoining the Old Manor Hospital Wilton Road		15.946	5 Full	0.93	71	12.1	0	71	0	71 assisted living extra care units (C2 use)
					0.33	4	12.1	4	0	0	Sites completed up to March 2014
		Total Old Manor Hospital			1.26	80	63.5	4	71	5	
511 9090	Grove House Surgery, 18 Wilton Road		13.7176	Full	0.16	12	75.0	0	0	12	Block of 10 new flats & conversion of surgey to 2 flats on first floor.
511 9290	Milford House 43-55 Milford Street	Store Property Investments Ltd	14.10997	PNCOU	0.24	31	129.2	0	0	31	Change of use of existing property from office to 31 no. flats
511 9020	United Kingdom House, Castle Street		14.3037	PNCOU	0.92	78	84.8	0	0	78	Conversion of an office to 78 residential units
511 9240	15-17 Middleton Road	MQL Developments	14.9204	Full	0.1	12	120.0	12	0	0	Completed since March 2016
511 9480	Wiltshire & Dorset Bus Co Ltd 8 Endless Street		14.10042	Full	0.25	47	188.0	0	47	0	47 retirement (sheltered) apartments including communal facilities
759 1380	Fugglestone Red, Salisbury		12.0814	O/L	75.99	1109	14.6	0	0	1109	Remainder of Outline permission
759 1380	Land to the North West of Fugglestone Red	Persimmon Homes Ltd	15.5120	Full	9.98	141	14.1	4	77	60	Phase A1 of outline application, demolition of existing house.
		Total			85.97	1250	14.5	4	77	1169	
511 9620	23-25 Milford Street Salisbury		16.0550	Full	0.07	10	142.9	0	0	10	10 Apartments
11 9840	Milford Hill House Milford Hill		16.3966	Full	1.19	15	12.6	0	0	15	Retirement properties- 11 houses & 4 apartments
LA/116	Castle Works Castle Road Salisbury				1.63	60	36.8	0	0	60	Outline application S14.6650
LPA/41	Land at Odstock Hospital					45		0	0	45	Allocation in the Adopted Salisbury District Local Plan.
CS/S4	Churchfields and Engine Sheds, Salisbury					1100		0	0	1100	Allocation in the Adopted South Wiltshire Core Strategy.
/CS/S5	Central Car Park, Salisbury					200		0	0	200	Allocation in the Adopted South Wiltshire Core Strategy.

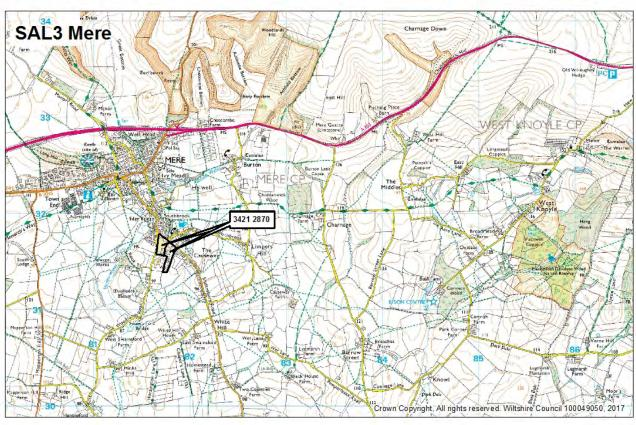
Table 4.1	B: Wilton Community Are
D. (	Lander

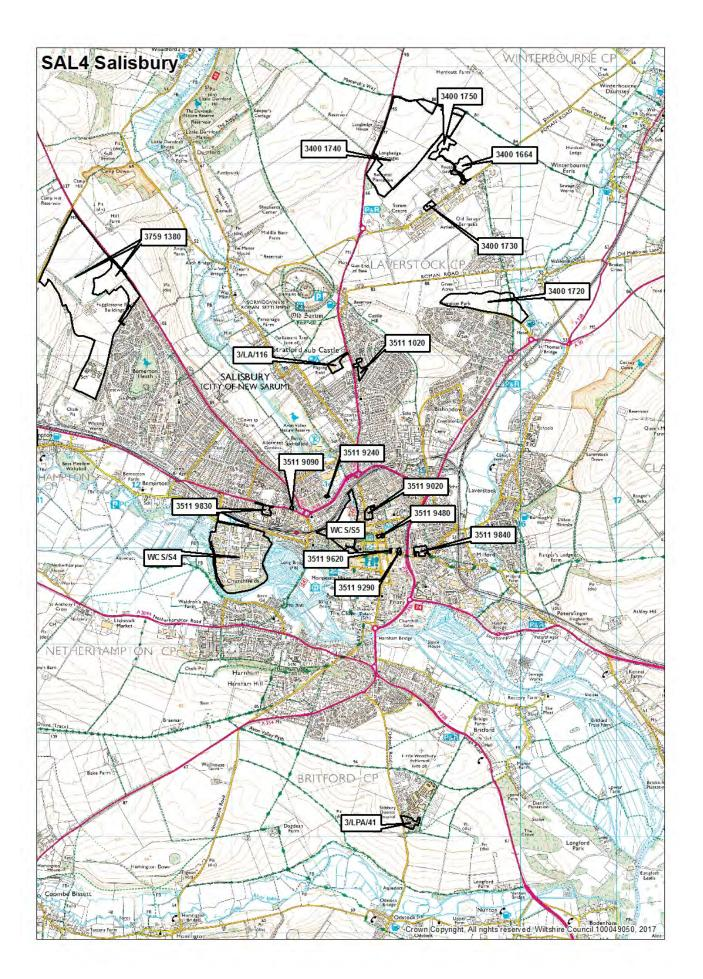
Ref.no	Location	Developer/applicant	Applic. no.	Perm. type	Area	Dwllgs.	Density	-	Owellings		Notes
				. 71	(ha.)	3-		built	u/c	n/s	
Vilton (Maj	SAL5)										
710 1900	Erskine Barracks		11.0517	O/L	4.33	1	3 4.2	. 0	0	18	Remainder of Outline Application
711 1900	Erskine Barracks	Redrow Homes	13.4870	Full	10.53	29	2 27.7	198	22	72	Hybrid application Full
3712 1900	Erskine Barracks	Redrow Homes	13.4871	O/L	0.51	4	78.4	0	0	40	Hybrid application Outline
711 1870	Erskine Barracks	Redrow Homes	14.12101	Detail	0.36	4	) 111.1	40	0	0	40 retirement homes. Completed since March 2016
711 1900	Erskine Barracks	Redrow Homes	15.9129	Detail	0.91	6	0 65.9	0	0	60	Description is for 65 dwellings, however only 60 are self-contained and count towards housing requirement
		Total Erskine Barracks			16.6	45	27.0	238	22	190	
LPA/36	South-west of Bulbridge Estate					4	5	0	0	45	Allocation in the Adopted Salisbury District Local Plan.
nton (Ma	p SAL6)										
/LPA/38	RAF Baverstock					3	)	0	0	30	Allocation in the Adopted Salisbury District Local Plan.
able 4.19	Southern Wiltshire Community Area										
ef.no	Location	Developer/applicant	Applic. no.	Perm. type		Dwllgs.	Density		Owellings		Notes
					(ha.)			built	u/c	n/s	
ownton (N	flap SAL7)										
251 3110	Bishops Mead (Land to the West of Salisbury Road)	Charles Church	14.6561	Full	3.63	9	9 27.3	28	35	36	
251 2160	Scotts House Salisbury Road		15.8510	O/L	0.79	1	7 21.5	0	0	17	
lderbury (	Map SAL8)										
LA/119	Matrons College Farm Castle Lane Whaddon		13.2543	O/L	1.43	2	3 19.6	0	0	28	Permitted 24/04/2017
interslow	(Map SAL9)										
741 2530	Fralex Middleton Road Winterslow Wiltshire	Southcott Homes (Fareham) Ltd	15.9902	Full	0.57	1	3 22.8	0	13	0	

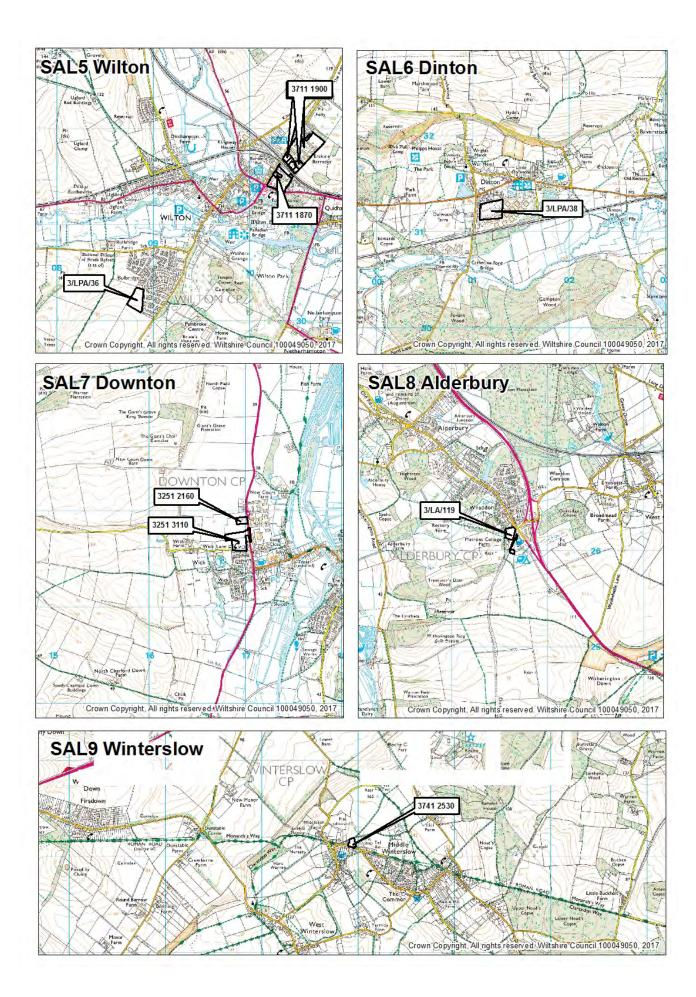
# South - site location maps











# Table 4.20 - replacement dwellings on large sites This table gives details of those large sites (sites of 10 or more dwellings) of replacement dwellings by housing market area

Site														Total	Under	Not
reference	Location	Originals	06/	07/	08/	09/	10/	11/	12/	13/	14/	15/	16/	built	construction	started
			07	08	09	10	11	12	13	14	15	16	17			
East																
1381 2070	Erskine House, High St, Ludgershall	29		21										21		
1521 2240	Aston House, Aston CI, Pewsey	34			32									32		
North & West																
South																
3141 1390	Canadian Estate, Bulford Barracks. Military Housing.	125							260					260		

Table 5 - permitted gypsy, traveller and showpeople pitches
This table gives details of all permitted Gypsy and Traveller pitches from April 2006 to March 2017

		mitted Gypsy and Traveller pitches from April 2006 to March 20											
Site reference	Date permission given	Location	Community area		06/	08 09	09/	10/ 11	1/ 12/ 2 13	13/	14/ 1:	5/ 16	2006/
								_	_		_	$\bot$	2017
East Wiltshi	re HMA				H		+++					+-	
	02/03/2011 nent permissions	Specks Caravan Site, The Bungalow, Clench Common	Marlborough	Certificate of Lawfulness for use of The Bungalow & 1 caravan	0	0 0		1	0 0	0	0	0 0	
						0 0	, 0		0 0	-	-	0 0	
North and W W06 1652	Vest Wiltshire HMA 06/11/2007	Land opposite The Laurels. Hawkeridge Road	Trowbridge	Site for travelling showmans equipment and residential caravans - temp 5 yrs		6						+	_
N08.1347	31/07/2008	Bridge Paddock, Land at Braydon Road	Royal Wootton Bassett & Cricklade	Change of use to include the stationing of caravans for 1 gypsy pitch with retention of existing use for stabling of horses		1							
W07.3870 N08.2352	31/07/2008 28/01/2009	Land adj West Wiltshire Crematorium, Littleton Purdys Farm, Wood Lane	Melksham  Poval Wootton Parcett & Cricklado	Change of use to private caravan site for 3 pitches, 8 caravans for single extended family for occupation by travellers Change of use of land to form a 2 pitchy gypsy site with ancillary hardstanding and settlement tank		3	3	-	+	$\vdash$	-	+	
W09.0407	12/01/2010	Littleton Stables, Littleton	Malksham	Retrospective erection of dwelling, deteched day room and touring caravan for residential use			1						
N09.2243 N10.0907	27/01/2010 05/05/2010	9 Old Court Land adi Framptons Farm	Royal Wootton Bassett & Cricklade Chippenham	Retention of existing mobile home and associated external amenities Change of use of land to 4 no. Gypsy pitches, including erection of day rooms and associated works			1	_				+	
N10.1204	10/06/2010	Land adj Framptons Farm Land adj Calcutt Farm, Calcutt Land opposite 6 Hawkeridge Road, Heywood	Royal Wootton Bassett & Cricklade	Change of use to include the stationing of caravans for 14 residential gypsy pitches. (Re-submission of 09.00912.FUL) Siting of one mobile home & hard standing				14					1
W11.0196	22/03/2011	Land opposite 6 Hawkeridge Road, Heywood	Westbury	Siting of one mobile home & hard standing				19	0 0			0 0	
Total tempor N07.0462	27/09/2007	Melbourne View	Malmesbury	Variation of Condition 2 (04.03614.FUL) Relating to no more than 5 touring caravans and alteration to access	U	1	2	19	0 0	-	U	0 0	
W07.3063 N06.3014	19/11/2007 14/02/2008	Land West of Penn Farm, Capps Lane The Paddock, Heath Lane	Westbury Chippenham	Site for 1 gypsy family - twin mobile unit and day room - personal permission Change of use to residential Gypsy site inc. road, 2 hard-standings, amenity unit, cesspit, fencing and storage shed		1						+	
N07.0494	12/03/2008	Land adi Swindon & Cricklade Railway Tadnole Lane	Royal Wootton Bassett & Cricklade	Stationing of 2 caravans with associated hardstanding for 2 touring vans.		2					_	+-+	
W08.1665 N07.1926	31/07/2008 03/10/2008	Land at Lower Westbury Road Land adi OS7920 adi Swiss Cottage, Sambourne Road	Westbury Malmeshury	Mobile home, utility block and touring caravan Change of use to 16 pitch gypsy site and erection of 16 day rooms and septic tanks		16	,					+	_
W08.1209	23/02/2009	Land adj Hisomley Farmhouse, Hisomley, Dilton Marsh	Westbury	Siting of mobile home, day room and touring caravan		1							
N08.1929 N09.1477	01/07/2009	Melbourne View Glenville Nurseries, Marlborough Road	Malmesbury	Enlargement of gypsy site for 3 extra touring caravans  Change of use of land for 7 mobile homes for romany gypsy family and associated development			0		_		_		
		Land south of the railway (southwest of Bonnie Farm), Court					- /				_	+-+	
W09.2386 W09.2622	05/05/2010	Lane, Bratton	Westbury	Mobile home and day room				1				$\bot$	
N09.1033	12/05/2010 18/01/2011	Land At Capps Lane Bratton Land adj Framptons Farm	Westbury Chippenham	Mobile home and day more Stationing of 1 touring caravan & 1 mobile home, the erection of a day room building and hardstanding for 1 gypsy pitch Change of use to 4 no. gypsy caravan pitches including erection of day rooms and hard standing	L		Ħ	1		±٠		17	_
N11.0974 N10.3915	04/05/2011 02/09/2011	Framptons Farm, High Street, Sutton Benger	Chippenham	Change of use to 4 no. gypsy caravan pitches including erection of day rooms and hard standing Removal of time-limited condition attached to N.10.00794	H		П	-	4	H	Ŧ	#	
W10.4066	01/11/2011	Bridge Paddock, Bryadon Road, Leigh Land Adjoining Railway Line, Court Lane, Bratton	Westbury	The siting of a mobile home, touring caravan and dayroom	ᅡ		шt		1	廿		<del></del> +	
N11 2037	02/11/2011	Calcutt Park, Calcutt, Cricklade Melbourne View, Brinkworth	Royal Wootton Bassett & Cricklade Malmesbury	Removal of Condition 1 of 10/01204/FLII to make the use permanent for 14 residential gynsy nitches	П	_	П	1	4	Ħ	Ŧ	H	14
N11.3424 N11.3115	23/11/2011	Purdy's Farm, Wood Lane, Brinkworth	Malmesbury	Change of use of land for enlarging existing gypsy site for 1 extra touring caravan  Removal of condition 1 of 08/02352/S73A to continue use of land as a two pitch gypsy caravan site			H		2	ш		±	
W11.1206	24/02/2012 14/06/2012	Land adj to West Wiltshire Crematorium, Littleton Land Adjacent Framptons Farm	Melksham	Change of use to gypsy & traveller site for 3 pitches and keeping of horses Stationing of 2no Additional Gypsy Pitches.	F	_	П	7	3	Ħ	7	Ħ	
N12.0593 N12.0594	19/09/2012	Land Adjacent Framptons Farm Four Oaks Park. Liddard Plain	Chippenham Royal Wootton Bassett & Cricklade	Stationing of Zino Additional Gypsy Phtches. 5 additional permanent gypsy pitches Change of Use to a Caravan Site for Occupation by Six Gypsy and Traveller Families	H	-	+	+	5	+	+	+	
N12.0595 N12.0619	28/09/2012 10/10/2012	Rose Field. Hullavington	Chippenham Malmeshury	Change of Use to a Caravan Site for Occupation by Six Gypsy and Traveller Families  Permanent Stationing of Caravan For 1 Gypsy Pitch.	П	_	П	Ŧ	6	Ħ	Ŧ	H	
N12.0619 N12.3062	10/10/2012 18/10/2012	Bridge Paddocks, Leigh Frampton Farm, High Street, Sutton Benger	Malmesbury Chippenham	Permanent Stationing of Caravan For 1 Gypsy Pitch. Stationing of 2no Additional Gypsy Pitches Change of use for one Romany family. The use hereby permitted shall be carried on only by Mr William Sherred (the applicant),	ᅡ		±+	_	1 2	±+	_	→	1
	05/12/2012			Change of use for one Romany family. The use hereby permitted shall be carried on only by Mr William Sherred (the applicant),	П		П	Т	Τ.	П	Т		
W12.1412		Land South Of Four Winds 81 Yambrook Road West Ashton	Trowbridge	his mother and his resident dependants.  Removal of condition 1 of planning permission W/06/01652/FUL (Site for travelling showmans equipment and residential	H	+	+	+	+1	++	+	+	1
W12.1925	02/02/2013	Land opposite The Laurels	Trowbridge	caravans) to allow the use of the site on a permanent basis Erection of mobile home, utility dayroom and siting of one touring caravan. The occupation of the site hereby permitted shall be	ш		ш		5	$\perp \perp$		$\perp \perp$	
W12.0537	08/03/2013	Land at Poplar Tree Lane, Southwick	Trowbridge	carried on only by the Mr Laurence (Lawrence) Cash and family					1				1
N13.0408	03/10/2013	Frampton Farm, High Street, Sutton Benger	Chippenham	Change of Use of Land to 2no. Gypsy Caravan Pitches and Erection of Day Room and Associated Works.						2			
N13.3555	05/12/2013	Melbourne View Swindon Road Brinkworth Land at Chelworth (also known as "Hicks Leaze" and/or "the	Malmesbury	Variation of Condition 3 of 11/03424/FUL to Include Two Mobile Homes & Eight Touring Caravans	H	_	+	_	+	0	-	+	
		Gallows"and/or "the Gallons" and/or "land adjoining the		Enforcement Appeal - APP/Y3940/C/12/2173623									
2173623	10/12/2013	Gallons''l Lower Green Cricklade Littleton Stables Littleton Semington Trowbridge	Royal Wootton Bassett & Cricklade	Change of use of land to mixed for the keeping of horses and as a residential caravan site for one gypsy family with three			-	_	+	1	-	+	
W12.2050	07/01/2014	Ettietori Stables Ettietori Serningtori Trowonoge	Melksham	caravans including laying of hardstanding						1			1
W12.0832	14/01/2014	Land Between Railway Line And Sand Pit Lane Dilton Marsh	Westbury	Change of use to traveller site comprising 2 static and 2 touring pitches						_			
		Melbourne View, Brinkworth, Chippenham, Wiltshire, SN15			$\vdash$				_	-		+-	
N14.3251 N14.3393	14/05/2014 20/05/2014	5DA The Stables Calcutt Swindon Wiltshire SN6 6.IR	Malmesbury	Variation of Condition 3 of 11/03424/FUL To Allow 3 Mobile Homes & 7 Touring Caravans Change Of Use To Gyosy And Traveller Pitch And Erection Of Day Room. (Resubmission Of N/13/00559/FUL)							0	+	0
		Land South Side Of Whaddon Lane Hilperton	Royal Wootton Bassett & Cricklade	Change of use of land to mixed for the keeping of horses and as a residential caravan site for one gypsy family with three			++	_	+	+	-	+	
W12.2069 N13.5525	10/06/2014 19/06/2014	The Paddock Hook Wiltshire SN4 8EA	Trowbridge Royal Wootton Bassett & Cricklade	caravans including laving of hardstanding							1	$\bot$	
		Land South of Four Winds 81 Yarnbrook Road West Ashton	Royal Wootton Bassett & Cricklade	Siting of 2 Mobile Homes, 2 Dayrooms, Two Touring Caravans & Hardstanding, Personal condition added.  Variation of conditions 2 and 3 of W/12/01412/FUL - to allow for general Gypsy and Traveller use and to allow up to 4 caravans							- 2	+-+	
W14.1798	19/06/2014		Trowbridge	on site of which no more than 2 would be static caravans.  Variation Of Condition 3 of 11/03790/FUL Relating To The Cessation Of The Use Of The Site.							1	$\bot$	
N14.2869	23/06/2014	Rose Field. Hullavinaton. SN16 0HW Glenville Nurseries Marlborough Road Wootton Bassett	Chippenham								0	+-+	
N14.4847	17/09/2014	Wootton Bassett Wiltshire SN4 7SA	Royal Wootton Bassett & Cricklade	Change Of Use Of Land To 2no. Gypsy Caravan Pitches, Erection Of Day Rooms & Associated Works.							2	$\bot$	2
N14.0567	17/09/2014	Land at Glenville Park Marlborough Road Wootton Bassett Wiltshire SN4 7SA	Royal Wootton Bassett & Cricklade	Use Of Land For 2 Gypsy Caravan Pitches, Erection Of Day Rooms & Associated Works.							2		2
W14.8114	20/10/2014	Land opposite 6 Hawkeridge Road, Heywood	Westbury	Change of use of land to Gypsy pitch and keeping of horses, including 1 mobile home, 1 touring caravan Retention of existing gypsy and traveller site and change of use of agricultural land to create 4 additional pitches with associated							1		1
W13.6123	24/10/2014	Lansdowne Littleton Seminaton	Melksham	Retention of existing gypsy and traveller site and change of use of agricultural land to create 4 additional pitches with associated ancillary development							4		4
N14.8266	04/12/2014	Melbourne View Brinkworth Chippenham	Malmesbury	Variation of Conditions 3 & 8 of Planning Permission 14/03251 - Relating to Number of Caravans/Mobile Homes.							1		
W14 11130	02/02/2015	Ernie's Yard Bradley Road Warminster BA12.7 IV	Warminster	Change of use of land to 2 No. Romani Gypsy pitches including 2 No. mobile homes, 2 No. dayrooms, 2 No. touring caravans, 1 No. septic tank, and hard standing.					1		2		9
		Ernie's Yard, Bradley Road, Warminster, BA12 7JY Greenacres Mobile Park (Land adjacent to West Wiltshire			H		Ħ		1	Ħ	7	$\pm \pm$	
W14.10797	22/04/2015	Crematorium), Semington, Trowbridge, BA14 6HL The Poplars Residential Park, Poplar Tree Lane, Southwick,	Melksham	Change of use of agricultural land to create 6 additional Gypsy and Traveller pitches Change of use of agricultural land to extend existing Gypsy and Traveller site to accommodate two additional pitches. Erection of	$\vdash$	+	++	+	+	++	+	6	6
	21/08/2015	Trowbridge Wiltshire BA14 9NB	Trowbridge	Use of Land for 4no. Gypsy/Traveller Pitches, Including Erection of Dayrooms and Associated Works	Ш					$\sqcup \bot$		2	2
N15.4420	07/10/2015	Frampton Farm, High Street, Sutton Benger	Chippenham	Use of Land for 4no. Gypsy/Traveller Pitches, Including Erection of Dayrooms and Associated Works Alterations to an approved gypsy and traveller site from 5 approved pitches to 7 together with associated ancillary development.	$\vdash$	_	+	+	+	++	-	4	4
W15.8789	02/11/2015	Lansdowne Littleton Semington Wiltshire BA14 6JJ	Melksham	(amendment to 13/06123/FUL)	ш				_	$\sqcup$		2	2
W15.8374	10/02/2016	Land Adjacent 89 Bath Road Warminster BA12 8PA	Warminster	Change of use of land to 4 Romani Gypsy pitches and associated works including 4 mobile homes, 4 dayrooms, 4 touring caravans, 1 septic tank, hard standing and new access		-	Ιſ		1	Ιſ	- [ -	4	_
N16.1556	24/07/2016	Bridge Paddocks, Leigh Land At Sunnyside Yambrook Road West Ashton	Malmesbury	Caravaris, 1 septic fails, fails stanting and new accesss  2 Additional Gypsy Pitches, Each Pitch Consisting of 1 Permanent Pitch and 1 Pitch for a Touring Caravan  Decided on Appeal and this site is only for a change of layout. No new pitches.	ш		ш			口		2	
W15.10492	28/10/2016	Land At Sunnyside Yambrook Road West Ashton Land Adjacent Old Telephone Exchange Seagry Hill Sutton	Trowbridge	Decided on Appeal and this site is only for a change of layout. No new pitches.  Change of use of land to one gypsy and traveller pitch, the erection of a day room, siting of a static home together with space for	H	$-\Gamma$	H	-	ΗΞ	$\vdash \vdash$	-F	0	(
N16.10934	08/02/2017	Benger Wiltshire SN15 4SA	Chippenham	the parking of two cars, a mobile home, space for a garden and the siting of a cess pit.	Ш	$\perp$	ш	$\perp$	$\perp$	Ш		1	1
W16 110E0	14/09/2017	Land adjacent Hisomley Farmhouse Hisomley Dilton Mash BA13 4DD	Westbury	Extension of existing day room and change of use of land to accommodate 2 additional gypsy pitches comprising 2 mobile	ΙТ		ΙТ			ΙТ			_
		Land opposite 6 Hawkeridge Road, Heywood, Wiltshire,	** COLDUI Y	homes, 2 touring caravans, 2 dayrooms and associated works 1 no. Gypsy Traveller pitch and associated works including, 1 no. mobile home, 1 no. touring caravan, 1 no. dayroom and	$\vdash$	+	+		+	+		$\pm \pm$	
W16.11414	22/09/2017	BA13 4LE Easton Lane Gypsy and Traveller Site Easton Lane		amendments to the existing dayroom  Change of use of land with associated ancillary development, to five gypsy and traveller pitches, erection of stables, equestrian	$\vdash \vdash$	+	+	+	+	+	+	+	0
N17.5462	16/10/2017	Chinnenham	Corsham	Change or use of land with associated anclinary development, to live gypsy and traveller pitches, erection of stables, equestions storage and turmout area (part retrospective)  The change of use of land to 1 no. Gypsy Traveller pitch and associated works including, 1 no. mobile home, 1 no. touring	ᄔ		ᄔ		1	LΙ			
N17.7276	18/10/2017	Land Adjacent to 40 Marlborough Road Royal Wootton Bassett Wiltshire SN4 7SA	Royal Wootton Roseott & Cristiania	The change of use of land to 1 no. Gypsy Traveller pitch and associated works including, 1 no. mobile home, 1 no. touring caravan, 1 no. dayroom and hardstanding	П		П	$\top$	Т	П	$\top$		
	nent permissions	COLOR TYMORIE CHY / ON	royal receipt passed a cricklade	eararan, 1 no. augreen and narastatiumg	0	6 18	7	3 2	6 23	6	17 1	8 3	127
South Wiltsl	Line UMA				F		П	Ŧ	Ť	F		Ħ	=
S08.0708	14/09/2009	Tricky's Paddock, Brickworth Road	Southern	Change of use of land to site a mobile home for use by a gypsy family	$\vdash$	+	1	+	+	++	+	++	
S10.0245	25/05/2010	79 Southampton Road, Clarendon	Southern	Mobile home (retrospective application)				1			0	0 0	1
Total tempor S11.0590	ary permissions 08/07/2011	Braemar, Shaston Drove, Coombe Bissett	Downton	Retrospective application for a single mobile home for use by a gypsy traveller, storage shed and septic tank	0	U C	1	1	1 0	0	U	U 0	1
S12.1278	05/11/2012	Braemar, Shaston Drove, Coombe Bissett	Downton	Neurospective appreciation for a simple insolute form of use of a typish (avenue), storage shed and septic ank  One additional mobile home, sceptic tank, drainage and parking.  Vary condition 1 & 3, remove condition 2 of S/2008/708 to allow permanent occupation of the site, remove personal occupation					1	ш		$\pm$	
S12 1307	06/09/2013	Trickeys Paddock, Brickworth Road, Whiteparish	Southern	Vary condition 1 & 3, remove condition 2 of S/2008/708 to allow permanent occupation of the site, remove personal occupation restriction to allow use as unrestricted gypsy and traveller site, and allow an additional touring caravan on site		-	Ιſ		1	4	- [ -	1 [	-
S12.1307 S13.3834	15/04/2014	Dillions Farm Dean Road East Grimstead	Southern Southern Wiltshire	addition of 1 extra mobile home and amenity block	ᅡ		шt		士	┲╫	1	<del></del>	1
				Remove condition 1 of S/2004/1544 (stationing and residential occupation of two touring caravans retrospective)to allow the			$\Box$					TT	
S14.1523	28/04/2014	Badgers Rest, Pitton Road, Salisbury	Southern Wiltshire	permanent stationing and occupation of the mobile homes	$\vdash \downarrow$		$\vdash$		-	₩	1	+	1
S14.10556	15/07/2015	Land at west side of B3092 Mapperton Hill Mere, BA12 6LH	Mere	Change of use of land to 1 No. Romani Gypsy pitch & associated works including 1 No. mobile home, 1 No. day room, 1 No. touring caravan, 1 No. septic tank, stables, hard standing, new access, and keeping of horses								1	1
S15.10530	12/01/2016	79 Southampton Road, Clarendon, Salisbury, SP5 3DG Land north of Broken Cross Bridge road Winterbourne Earls	Southern	Permanent siting and occupation of mobile home (retrospective)								1	1
S16.5231	15/08/2017	Salisbury Wiltshire SP4 6DS	Southern	Change of use of land to use as a residential caravan site for one gypsy family									c
Total perman	nent permissions				0	0 0	0	0	1 1	1	2	2 0	
			· · · · · · · · · · · · · · · · · · ·	· · · · · · · · · · · · · · · · · · ·						_	_		

Table 6 - nursing homes - permitted planning applications

This table gives details of all permitted nursing homes, C2, at March 2017

This table gives d	etails of all pern	mitted nursing ho	mes, C2, at N	March 2017							,						
Site Ref	Application Type	Decision Date	Status	Site Address	Community Area	Brownfield	Previous use	Proposed use	Proposed Development (Rooms)	Proposed Loss (Rooms)	Under Construction	Complete	Lost	Year of completion	n De	veloper	PROPOSAL
East HMA																	
E11.0556	Detail	09/07/2011	Complete	Land at Bureau West, Horton Road, Devizes	Devizes	Brownfield	B1	C2	8	0 (	0	8	0	0 2	2015 Re	drow Homes (South West)	80 Bed Nursing Home
E14.6173	Full	04/08/2014	Complete	Cashel Cottage 39 Raffin Lane	Pewsey	Brownfield	C2	СЗ		0 4			0	4 2	2015		Change of use from residential care home to single dwelling
E14.1649	Full	03/10/2014	Extant	Former Wiltshire Council Depot, Salisbury Road	Marlborough	Brownfield	Vacant	C2	6	4 (		6	4	0 2	2017		28 assisted living units (self contained C2 use) and 64 bed care home (Institution C2 use)
E14.9866	Full	25/11/2014	Complete	41 Ball Road	Pewsey	Brownfield	C2	СЗ		0 12			0 1	2 2	2016		Change of use from care home to residential dwelling
E14.10763	CLU	29/12/2014	Complete	102 Wilcot Road	Pewsey	Brownfield	C2	СЗ		0 6		,	0	6 2	2015		Change of use of care home to single residential dwelling
E14.10983	Full	06/01/2015	Extant	Land at Green Lane Hospital Marshall Road	Devizes	Greenfield	Hospital curtilage	C2		9 (		,	9	0 2	2017		Erection of a new 9-bed residential care unit (Class C2) and associated works
E14.10471	E-3	20/02/2015		Southfield House Victoria Road	Devizes	Brownfield	C2	Ca						2	2016 W	Itshire Council	Demolition of existing 42 place residential care home and construction of 47 new extra care apartments together with communal facilities.
	7 011						-			,	ľ				2010 111	admic Council	Demolition of existing Mayfield Residential Home and construction of new 47-bed residential
E16.2023	FUL	26/05/2016		Mayfield Care Home 99 Nursteed Road Devizes	Devizes	Brownfield	C2	C2	4	7 20	9		0	0			dementia care home
E16.11230	FUL	15/03/2017	Current	Anzac House, London Road, Devizes	Devizes	Brownfield	C2	C2	6	6 30	0	1	0	0	LN	T Care Developments	Demolition of existing Care Home and erection of 3 storey, 66 bed care home  Change of use from C3 Residential to C2 Residential Institution (Nursing Home) with a single
E17.0876	FUL	22/03/2017	Extant	50 Broadfields, PEWSEY	Pewsey	Brownfield	C3	C2		2 (	) 2	2	0	0			storey side extention
North & West HM	A.																
N09.0362	Full	20/05/2010	Extant	Hill House Nursing Home	Malmesbury	Brownfield	C2	C2	4	5 19	7		0 1	9	Co	untry Care Homes	Conversion of 19 bed Care Home to 45 Bed Nursing Home with 12 Extra Care units
N10.2378	Full	01/06/2011	Complete	Chippenham Golf Club, Malmesbury Road	Chiopenham	Greenfield	Golf Course	C2	6	1 (	0	6	1	0 2	2014 Tel	tlow Kina Plannina	Erection of 61 Bed Care Home
N10.4093	Full	22/06/2011	Complete	Royal Arthur Park, Westwells Road	Corsham	Brownfield	C2. Residential Trainin	c C2	7	5 (	0	7:	5	0 2	2016 Lui	nney Assets Corp	Retirement Complex including 75 bed care home
W11.2381	Full	30/11/2011		The Beckford Centre, 6 Gipsy Lane	Warminster	Brownfield	D1	C2	8	0 (	0	8	0			rthcote Ryder Ltd	New 80 bed Nursing Home
W11.2357	Full	05/01/2012		Bradford on Avon Hospital, Berryfield Road	Bradford on Avon	Greenfield	Grounds to hospital	C2	6	3 (		6	3				
N12.0941	Full	31/05/2012		Ballards Ash Farm, Brinkworth Road	Royal Wootton Bassett & Cricklade	Greenfield	Garden	C2		1 (		,	1		2016	.,	Erection of 63 bed Care Home Extension of an Existing Care Home. Creation of lounge on G/Floor and 1 extra bedroom on F/Floor
W12 0972	Full	06/08/2012		324 Frome Road	Trowbridge	Brownfield	C3	C2		5 (			5		2014		Change of use of dwelling to 5 hed Care Home
N12.0222	Full	27/11/2012		Box Wharf	Corsham	Brownfield	D0	02						-		ueview Properties Ltd	Erection of 65 bed nursing home
	Full						82	C2	6			. 6:	5 52			Jeview Properties Ltd	
N13.0244	Full	05/06/2013		8 Willowbrook & Ashgrove House	Roval Wootton Bassett & Cricklade	Brownfield	C3. C2	C2		5 1	0		5	1 2	2015		Demolition of Existing Dwelling and Erection of New Building & Link to Adjacent Nursing Home.
N14.7172	Outline	17/07/2013		Land at Copenacre, Bath Road	Corsham	Brownfield		C2	8	0 (	0		0	0			80 Bed Nursing Home
W13.1153	Full	13/08/2013		Blenheim House Care Centre, 27 Shurnhold	Melksham	Brownfield	Care Home	C2	5	8 70	0	5	8 7			ejestic 3 Ltd	Construction of replacement care home Demolition of existing care home and erection of new 64 bed care home with associated car
W14.1797	Full	22/07/2014	Complete	The Paddocks Hilperton Road	Trowbridge	Brownfield	C2	C2	6	4 30	0	6	4 3	0 2	2017		parking, bin store, handyman store, chemical store and associated landscaping
W14.4406	Full	08/10/2014	Current	Sutton Veny House Nursing Home	Warminster	Brownfield	C2	C2		3 2		1	0	0			Alterations and extensions to existing care home.
N13.3489	Full	23/01/2015		Goldenley Care Home Forest Lane	Chippenham	Brownfield	C2	C2	4	5 18			0	0	Ch	ilippenham Ltd	Extension to Provide Additional Bedrooms and Communal Areas
W14.11296	Full	02/02/2015	Current	Old Orchard 16 Wellhead Lane	Westbury	Brownfield	C3	C2		4 (		,	4	0 2	2017		Change of use to a 4-bed care home for young adults with autism
W14.2929	Full	05/02/2015	Current	Ravenscroft Nursing Home 44 Hilperton Road	Trowbridge	Brownfield	C2	C2	1	9 (	0		0	0			Proposed extension and demolition of the existing bungalow within the curtilage Conv and ext of 23 bed sheltered housing scheme and warden's house into independent living
W14.12035	Full	12/02/2015	Current	Bell Orchard	Westbury	Brownfield	C2	С3		0 23		)	0 2	3 2	2017 Se	lwood Housing	accommodation
N15.1009	Full	30/03/2015	Current	Kington House, Kington St Michael	Chicoenham	Brownfield	C2	С3		0 10		)	0 1	0 2	2017		Change of Use of Nursing Home to 2 no. three bed maisonettes
W15.1542	Full	23/04/2015	Complete	Director's House 67/68 Fore Street	Trowbridge	Brownfield	C2	C4		0 10	0	) (	0 1	0 2	2016		Change of use from C2 (Residential Institution) to C4 (House in Multiple Occupation)
W14.5980	Full	15/05/2015	Complete	Fairview House Gipsy Lane	Warminster	Brownfield	C2	C3		0 10	0	) (	0 1	0 2	2016		
N14.8832	Full	24/07/2015	Extant	Burnham House Hodge Lane Malmesbury	Malmesbury	Brownfield	C2	C3		0 20		,	0 2	0 2	2016		Construction of ExtraCare Facility and Associated Works
N15.11360	Full	18/01/2016	Current	Miranda House Nursing Home 77 High Street	Royal Wootton Bassett & Cricklade	Brownfield	Vacant	C2	1	4 (	0		0	0			Two Storey Front/Side Extension to an Existing Care Home.
W15.12282	Full	04/02/2016	Current	Greenacres 2A Cleveland Gardens	Trowbridge	Brownfield	C2	СЗ		0 1		,	0 1	1 2	2017		Conversion of former nursing home to 7 residential units. Change of use from class C2 to class C3
N15.12198	Full	02/03/2016	Current	Cote House 24 Rowden Hill Chippenham	Chippenham	Greenfield	Garden	C2		3 (		)	0	0			Proposed 3no. Bed Residential Care Home (C2)
W16.4576	Full	04/07/2016		Old Orchard 16 Wellhead Lane	Westbury	Brownfield	Garage	C2		1 (			0	0			Convert linked single storey garage into further accommodation for Care Home - 1 extra bedroom
W16.4490	Full	21/07/2016			Bradford on Avon	Greenfield	Garden	C2	1	0 (			0	0			Demolition of part of existing nursing home, new single and two-storey extension to nursing home.
W16.3974	Full	09/12/2016		Charter House Seymour Road	Trowbridge	Brownfield	C2	C3	,	0 2			0 3	4 .	2047 14-	Carthy & Stone Retirement Lifestyles Ltd	Erection of retirement living apartments ( category 2 type ) with communal facilities and car parking
South HMA	T GIII	00/12/2010	Complete	Orante Feder Ceymour redu	Tronblinge	Diominicia	02	00		u .	1	1		7 4	2017 [MC	Cartny & Stone Retirement Lifestyles Ltd	Economic remains a supermission of caregory 2 type ) wan communical accesses and care parking
							-			_							
S11.1175	Full	30/09/2011		Glenside Manor, Warminster Road	Wilton	Brownfield	UZ	U2	1	ь 15	C	11	ь 1			enside Manor healthcare	Demolition of care home and constrcution of new 2 storey care home facility
\$12.0201	Full		Complete	3 Christie Miller Road Land adjacent to The Portway, Ramsbury Drive, Old	Salisbury	Brownfield	C3	C2		7 (	0		7		2014		Convert and extend dwelling into a 7 no. Bedroom residential care home
\$12.0521	Full		Complete	Sarum	Southern Wiltshire	Greenfield	Vacant	C2	12	0 (	0	12	0			e Order of St John Care Trust	120 Bed Care Home
S13.1405	Full	28/10/2013	Complete	Holmhurst Downton Road Harnham	Salisbury	Brownfield	C1	C2		9 (	0		9	0 2	2015		Conversion of the existing Guest House to a Residential Care Home  Demolition of existing buildings and the erection of a pair of interlinked 27 bed care homes with
\$14.4255	Full	15/08/2014	Complete	27 Toligate Road and 1 & 2 Fowlers Hill	Salisbury	Brownfield	C2 & C3	C2	5	4 21	0	5	4 2	1 2	2016		Demolition of existing buildings and the erection of a pair of interlinked 27 bed care nomes with associated parking, access and landscaping
S14.9180	Full	09/03/2015	Complete	39 Castle Road	Salisbury	Brownfield	C2	C3		,		, ,	0	6 3	2016		Change of Use from C2 (Residential Institution) to C3 (Dwellinghouse)
										1		T '		1			Change of Use from a registered care home (use class C2) to a supported living service (use class
S15.7740	Full	06/11/2015		40 Spiders Island Alderbury	Southern Wiltshire	Brownfield	C2	C3		0 5	0	1	0	5 2	2016		C3(b))  Change of use from residential (C3) to residential care home (C2) for adults of working age with
\$15.8539	Full	30/11/2015	Current	19 & 20 Woodstock Road Salisbury Wiltshire	Salisbury	Brownfield	House	C2	1	8 (			0	0	_		mental health conditions.
\$16.2694	Full	13/05/2016	Current	Bramley House, Castle Street	Mere	Brownfield	Vacant	C2	1	3	) (	0	0	0			Variation of conditions to 15/12639 - Proposed construction of detached 13 bedroom specialist car unit within the grounds of existing residential care home. New part single storey/part two storey bedroom extension at Bramley House Residential Care
\$16.8599	Full	26/10/2016	Current	Bramley House, Castle Street	Mere	Brownfield	Vacant	C2		6 (	0	,	0	0		-	New part single storey/part two storey bedroom extension at Bramley House Residential Care Home
S16.10594	Full	09/01/2017		Hillcote 22 Manor Road	Salisbury	Brownfield	C2	Residential		0 10		,	0	0			Change of use of care home to two dwellings - demolish rear extension
\$16.9735	Full	21/03/2017		Cleveland Lodge Church Lane Fighelddean	Amesbury	Brownfield	C2	Residential		0 11		,	0	0			Partial demolition & conversion of existing wing of care home into two dwellings.
010.8730	p vill	21/03/2017	Califoli		remoteury	Drownieu	102	productividi	1	- 1		· ·	· 1	-1			and the second of examing unity of contract of the cure lines.

Dwelling (C3) losses from developments in this tables are recorded in tables 1-3 Close care units are recorded in tables 1-3

This document was published by Spatial Planning, Economic Development and Planning, Wiltshire Council. For further information please visit the following website:

http://www.wiltshire.gov.uk/planninganddevelopment/planningpolicy/planningpolicyevidencebase/housinglandavailabilityreport.htm