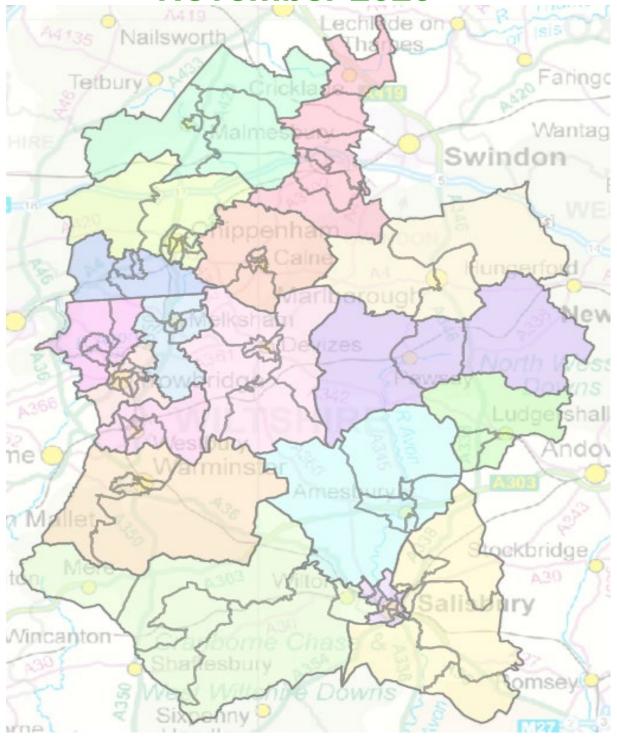


# **Area Board Boundary Review 2020**

# Final Recommendations of the Electoral Review Committee

**November 2020** 



#### **Contents** 1) Purpose 3 3 2) Area Boards 3) Background to the Review 3 3 4) The Electoral Review Committee 5) Preparation of and Consultation on Draft Recommendations 4 6) Preparation of Final Recommendations and Next Steps 4 7) Current Area Board Boundaries 5 8) Current allocation of Electoral Divisions to Area Boards 6 9) Incoming Electoral Divisions 9 10) Final Recommendations 10 10 a) Amesbury b) Bradford on Avon 14 c) Calne 16 d) Chippenham and Villages 19 e) Corsham 21 23 f) <u>Devizes</u> 26 g) Malmesbury h) Marlborough 28 i) Melksham 33 36 i) Pewsey k) Royal Wootton Bassett and Cricklade 40 I) Salisbury 43 m) Southern 47 n) South West Wiltshire 51 o) Tidworth 54

#### **Links**

Terms of Reference of the Electoral Review Committee

11) Proposed Area Board Boundary Map 2021

12) Proposed allocation Electoral Divisions to Area Boards 2021

Background Info

**Councillor Session Notes** 

LGBCE info on new Divisions

Consultation Responses (Surveys)

p) Trowbridge

q) Warminster

r) Westbury

Consultation Responses (Additional)

Contact <u>CGR@wiltshire.gov.uk</u> or Democratic Services, County Hall, Trowbridge, BA14 8JN for information.

58

60

62

64

65

## **Purpose**

1. This document sets out the details of the Final Recommendations of the Electoral Review Committee for the Area Board Boundary Review, along with reasoning and descriptions of the process followed.

#### **Area Boards**

- 2. An Area Board is a committee of Wiltshire Council ("The Council") which covers a defined geographical area.
- 3. Its purpose is to promote the development of stronger and more resilient communities through:
  - Efficient, transparent and accountable decision making;
  - Effective collaboration with public, voluntary and private sector partners locally to meet the aspirations of local people;
  - Shaping the delivery of local services;
  - Addressing local issues;
  - Building community leadership and local engagement.
- 4. To enable this, each Area Board has authority delegated from the Leader of the Council, including authority to determine community grant funding, local highways funding and more.
- 5. In accordance with the Constitution of the Council, each Member of the Council is assigned to a single Area Board.
- 6. The geographical area covered by each Area Board is defined by which Electoral Divisions, and therefore which parishes, are included within it.
- 7. In all but one case for the present arrangements, the area covered by the Area Board is referred to as the Community Area. The existing South West Wiltshire Area Board comprises three community areas.

#### **Background to the Review**

- 8. Between 2017-2019 the Local Government Boundary Commission for England carried out an Electoral Review of Wiltshire Council.
- 9. This process reviewed the council's governance arrangements and ultimately concluded to retain the number of unitary Elected Members at 98.
- 10. However, although the number of Divisions remained the same, the areas covered by those Divisions in some cases was significantly altered.
- 11. As a result, the existing Area Board boundaries would no longer align to the Electoral Divisions as required, when they come into effect in May 2021.

#### The Electoral Review Committee

12. In accordance with Paragraph 2.10.10 of Part 3B of the Constitution, the Council has

delegated responsibility to the Electoral Review Committee ("The Committee") to oversee any Area Board Boundary Review.

- 13. This is a politically proportionate committee of ten elected Wiltshire Councillors to oversee the process and prepare final recommendations relating to any review to a meeting of Full Council, who will make the decision.
- 14. The members of the Committee are as follows:

Cllr Richard Clewer (Chairman) Cllr Gavin Grant (Vice-Chairman)

Cllr Ian Blair-Pilling Cllr Clare Cape

Cllr Ian McLennan Cllr Christopher Newbury

Cllr Ashley O'Neill Cllr Jonathon Seed Cllr Stuart Wheeler Cllr Graham Wright

# **Preparation of and Consultation on Draft Recommendations**

- 15. In July 2020 the Committee arranged sessions with the members of each existing Area Board to discuss the changes to Electoral Divisions as a result of the Electoral Review, and potential implications for any future Area Board Boundaries. Notes from those sessions were provided to all members of each Area Board.
- 16. Following those sessions, the Committee at its meeting on 13 August 2020 agreed a draft Area Board boundary proposal.
- 17. As an administrative arrangement of the Council the Committee was not required to undertake additional information gathering or consultation before submitting a recommendation to Full Council.
- 18. However, it was agreed that the Draft Recommendations of the Committee would be circulated at Area Board meetings and made publicly available, in order to seek the views of parish councils, the public and other interested parties.
- 19. The Committee welcomed any views on the Draft Recommendations, including alternative submissions on how the Area Boards should be organised.
- 20. The consultation ran from 10 September 2020 31 October 2020. 95 online survey responses and 13 additional responses were received.

#### **Preparation of Final Recommendations and Next Steps**

- 21. The Committee reviewed all information received during the consultation at its meeting on 12 November 2020. It then agreed a Final Recommendations proposal to be considered at the meeting of Full Council on 24 November 2020.
- 22. If approved, the revised boundaries would come into effect following the next Unitary elections, scheduled for May 2021.



# **Current allocation of Parishes to Area Boards**

#### Amesbury Area Board

Divisions - Amesbury East, Amesbury West, Bourne and Woodford Valley, Bulford, Allington and Figheldean, Durrington and Larkhill, Till and Wylye Valley.

Parishes - Allington, Amesbury, Berwick St James, Bulford, Cholderton, Durnford, Durrington, Flgheldean, Great Wishford, Idmiston, Milston, Newton Toney, Orcheston, Shrewton, Stapleford, Steeple Langford, Tilshead, Wilsford cum Lake, Winterbourne, Winterbourne Stoke, Woodford, Wylye.

## Bradford on Avon Area Board

Divisions - Bradford on Avon North, Bradford on Avon South, Holt and Staverton, Winsley and Westwood.

Parishes - Bradford on Avon, Holt, Limpley Stoke, Monkton Farleigh, South Wraxall, Staverton, Westwood, Wingfield, Winsley.

## Calne Area Board

Divisions - Calne North, Calne Central, Calne Chilvester and Abberd, Calne South and Cherhill, Calne Rural.

Parishes - Bremhill, Calne, Calne Without, Cherhill, Compton Bassett, Heddington, Hilmarton.

# Chippenham Area Board

Divisions - By Brook, Kington, Chippenham Cepen Park and Derriards, Chippenham Cepen Park and Redlands, Chippenham Hardenhuish, Chippenham Hardens and England, Chippenham Monkton, Chippenham Lowden and Rowden, Chippenham Pewsham, Chippenham Queens and Sheldon.

Parishes - Biddestone, Castle Combe, Chippenham, Chippenham Without, Christian Malford, Grittleton, Hullavington, Kington Langley, Kington St Michael, Langley Burrell Without, Nettleton, North Wraxall, Seagry, Stanton St Quintin, Sutton Benger, Yatton Keynell.

#### Corsham Area Board

Divisions - Box and Colerne, Corsham Pickwick, Corsham Town, Corsham Without and Box Hill.

Parishes - Box, Colerne, Corsham, Lacock.

#### **Devizes Area Board**

Divisions – Bromham, Rowde and Potterne, Devizes and Roundway South, Devizes East, Devizes North, Roundway, The Lavingtons and Erlestoke, Urchfont and the Cannings.

Parishes - All Cannings, Bishops Cannings, Bromham, Cheverell Magna, Cheverell Parva, Devizes, Easterton, Erlestoke, Etchilhampton, Market Lavington, Marston, Potterne, Rowde, Stert, Urchfont, West Lavington, Worton.

#### Malmesbury Area Board

Divisions - Brinkworth, Malmesbury, Minety, Sherston.

Parishes - Ashton Keynes, Brinkworth, Brokenborough, Charlton (nr Malmesbury), Crudwell, Dauntsey, Easton Grey, Great Somerford, Hankerton, Lea and Cleverton, Leigh, Little Somerford, Luckington, Malmesbury, Minety, Norton, Oaksey, Sherston, Sopworth, St Paul Malmesbury Without.

## Marlborough Area Board

Divisions - Aldbourne and Ramsbury, Marlborough East, Marlborough West, West Selkley.

Parishes - Aldbourne, Avebury, Baydon, Berwick Bassett, Broad Hinton, Chilton Foliat, East Kennett, Froxfield, Fyfield, Marlborough, Mildenhall, Ogbourne St Andrew, Ogbourne St George, Preshute, Ramsbury, Savernake, West Overton, Winterbourne Bassett, Winterbourne Monkton.

#### Melksham Area Board

Divisions - Melksham Central, Melksham North, Melksham South, Melksham Without North, Melksham Without South, Summerham and Seend.

Parishes - Atworth, Broughton Gifford, Bulkington, Great Hinton, Keevil, Melksham, Melksham Without, Poulshot, Seend, Semington, Steeple Ashton.

## Pewsey Area Board

Divisions - Pewsey, Pewsey Vale, Burbage and the Bedwyns.

Parishes - Alton, Beechingstoke, Charlton, Chirton, Easton, Manningford, Marden, Milton Lilbourne, North Newnton, Patney, Pewsey, Rushall, Stanton St Bernard, Upavon, Wilcot (and Huish), Wilsford, Woodborough, Wootton Rivers, Burbage, Buttermere, Grafton, Ham, Great Bedwyn, Little Bedwyn, Shalbourne.

#### Royal Wootton Bassett and Cricklade Area Board

Divisions - Cricklade and Latton, Lyneham, Purton, Royal Wootton Bassett East, Royal Wootton Bassett North, Royal Wootton Bassett South.

Parishes - Braydon, Broad Town, Clyffe Pypard, Cricklade, Latton, Lydiard Milicent, Lydiard Tregoze, Lyneham and Bradenstoke, Marson Maisey, Purton, Royal Wootton Bassett, Tockenham.

# Salisbury Area Board

Divisions - Salisbury Bemerton, Salisbury Fisherton and Bemerton Village, Salisbury Harnham, Salisbury St Edmund and Milford, Salisbury St Francis and Stratford, Salisbury St Mark's and Bishopdown, Salisbury St Martins and Cathedral, Salisbury S Paul's.

Parishes - Salisbury, Laverstock and Ford (Bishopdown Farm area only).

# South West Wiltshire Area Board

Divisions - Fovant and Chalke Valley, Mere, Nadder and East Knoyle, Tisbury, Wilton and Lower Wylye Valley.

Parishes - Alvediston, Ansty, Barford St Martin, Berwick St John, Berwick St Leonard, Bishopstone, Bowerchalke, Broadchalke, Burcombe Without, Chicklade, Chilmark, Compton Chaberlayne, Dinton, Donhead St Andrew, Donhead St Mary, East Knoyle,

Ebbesborne Wake, Fonthill Gifford, Kilmington, Mere, Netherhampton, Quidhampton, Sedgehill and Semley, South Newnton, Stourton with Gasper, Stratford Tony, Sutton Mandeville, Swallowcliffe, Teffont, Tisbury, Tollard Royal, West Knoyle, West Tisbury, Wilton, Zeals.

#### Southern Area Board

Divisions - Alderbury and Whiteparish, Downton and Ebble Valley, Laverstock, Ford and Old Sarum, Redlynch and Landford, Winterslow.

Parishes - Alderbury, Britford, Clarendon Park, Coombe Bissett, Downton, Firsdown, Grimstead, Landford, Laverstock, Odstock, Pitton and Farley, Redlynch, West Dean, Whiteparish, Winterslow.

## Tidworth Area Board

Divisions - Ludgershall and Perham Down, Tidworth, The Collingbournes and Netheravon.

Parishes - Chute, Chute Forest, Collingbourne Ducis, Collingbourne Kingston, Enford, Everleigh, Fittleton, Ludgershall, Netheravon, Tidcombe and Fosbury, Tidworth.

#### Trowbridge Area Board

Divisions - Hilperton, Southwick, Trowbridge Adcroft, Trowbridge Central, Trowbridge Drynham, Trowbridge Grove, Trowbridge Lambrok, Trowbridge Park, Trowbridge Paxcroft.

Parishes - Hilperton, North Bradley, Southwick, Trowbridge, West Ashton.

#### Warminster Area Board

Divisions - Warminster Broadway, Warminster Copheap and Wylye, Warminster East, Warminster West, Warminster Without.

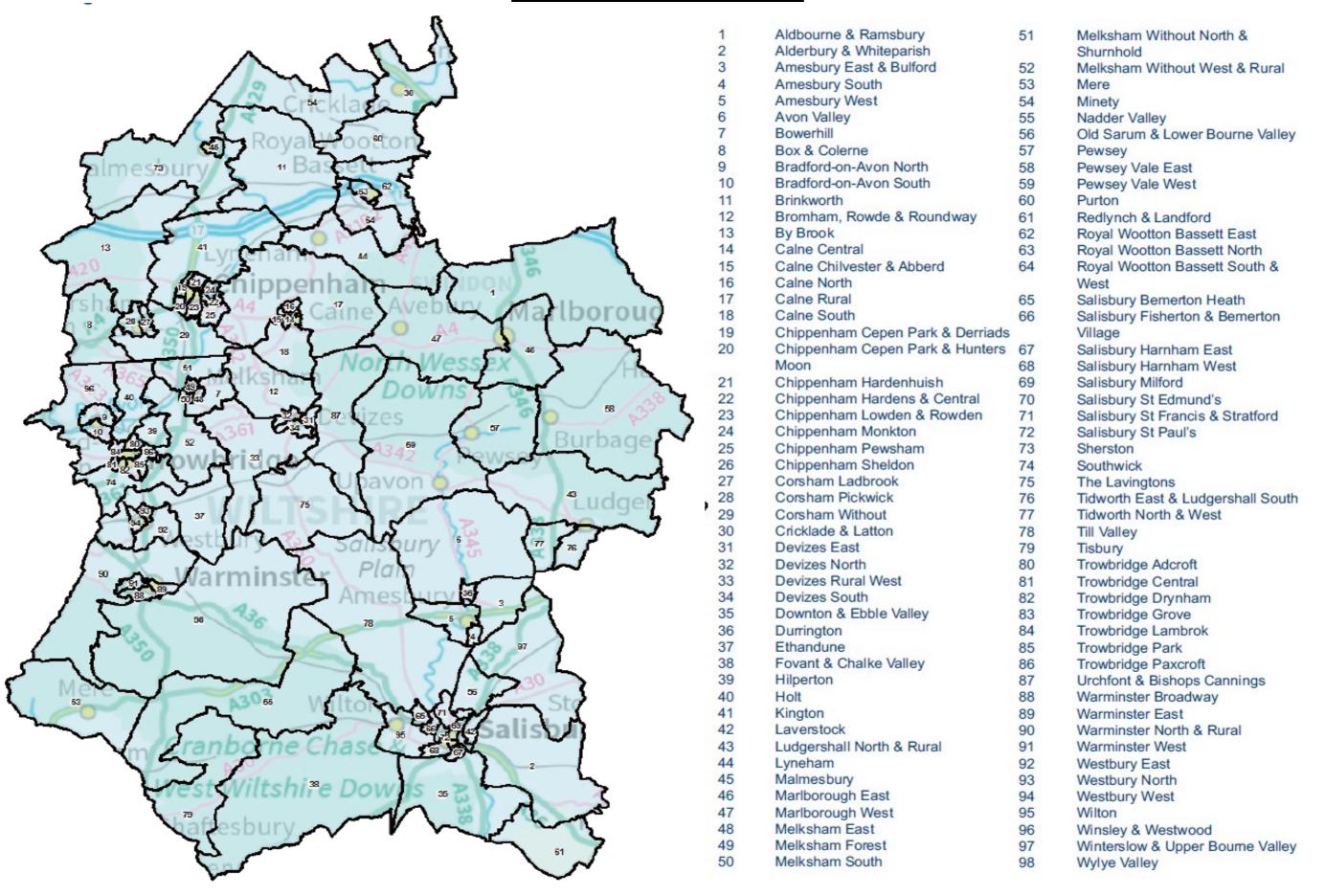
Parishes - Bishopstrow, Boyton, Brixton Deverill, Chapmanslade, Chitterne, Codford, Corsley, Heytesbury, Horningsham, Kingston Deverill, Knook, Longbridge Deverill, Maiden Bradley with Yarnfield, Norton Bavant, Sherrington, Stockton, Sutton Veny, Upton Lovell, Upton Scudamore, Warminster.

#### Westbury Area Board

Divisions - Ethandune, Westbury East, Westbury North, Westbury West.

Parishes - Bratton, Coulston, Dilton Marsh, Edington, Heywood, Westbury.

# **Incoming Electoral Divisions (May 2021)**



## **Final Recommendations**

## **Amesbury**

#### **Current Area Board**

1. The existing Area Board comprises the Divisions of Amesbury East, Amesbury West, Bourne and Woodford Valley, Bulford, Allington and Figheldean, Durrington and Larkhill, and Till and Wylye Valley.



#### Preparation of Draft Recommendation

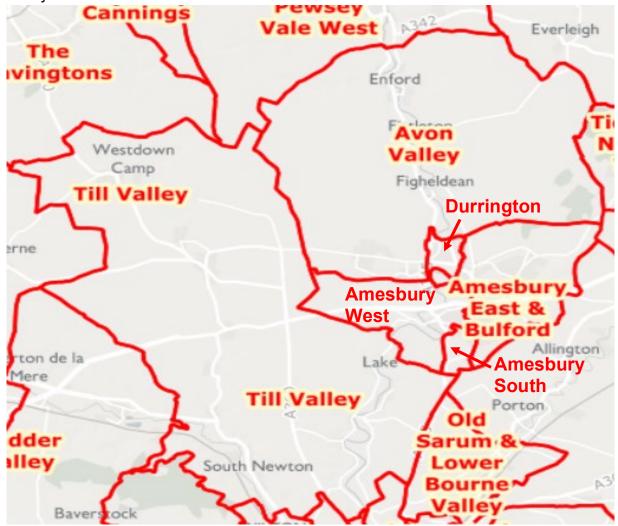
- 2. As a result of the Electoral Review of Wiltshire Council, the parish of Durrington was divided between the Unitary Divisions of Durrington, and Avon Valley. The latter Division includes several parishes previously within the Tidworth Area Board.
- 3. The Committee did not believe splitting parishes between Area Boards was sensible or desirable, and considered that the parishes of the Avon Valley running south from Enford along the A345 naturally looked more to Amesbury than Tidworth, whereas Durrington had no appreciable connection with Tidworth. Therefore, it considered those Divisions should be within the Amesbury Area Board.
- 4. Despite a few changes in the parishes included within it, the Till Valley Division remained an appropriate inclusion given its connections with Amesbury. It was not considered that the Nadder Valley or Wylye Valley Divisions had sufficient connections with the area to be included.
- 5. The former Bourne and Woodford Valley Division was now divided between the Winterslow and Upper Bourne Valley Division and the Old Sarum and Lower Bourne Valley Division. Both of those Divisions included areas previously within the Southern Area Board.

Area Board Boundary Review 2020 - Final Recommendations of the Electoral Review Committee

- 6. Additionally, the parish of Idmiston had been split between those two divisions by the LGBCE. The Committee therefore considered both should be in the same Area Board. The Parish of Laverstock & Ford, moreover, was split between the Old Sarum and Lower Bourne Valley Division and the Laverstock Division. To avoid splitting a parish between Area Boards, all three would therefore need to be included in the same area.
- 7. The Committee did not consider creating a three-member Area Board of just those Divisions was justified or appropriate, given they would be dominated by Laverstock & Ford, and it would mean a further three-member Board to the south, with associated problems for a quorum for decision making.
- 8. Therefore, the Committee had to decide if the three Divisions should be within the Amesbury Area Board or a Southern Wiltshire focused Area Board.
- 9. In terms of projected electorate, the majority had previously been within the Southern Area Board, though significant numbers had not. Connections between the Upper Bourne Valley and the southern area were not extensive, however the nature of the Division, which the Council had objected to, could not be altered. Winterslow was the most significant settlement of that Division and including all three Divisions with Amesbury would create an extremely large community area stretching from Enford to the borders of Salisbury. Therefore, on balance, it was considered that the three divisions most appropriately fitted with the South East area.
- 10. The Committee did not consider a merger with the Tidworth area Divisions would be appropriate.

#### Proposed Area Board

11. Accordingly, it was proposed that the Area Board comprise the Divisions of Amesbury East and Bulford, Amesbury South, Amesbury West, Avon Valley, Durrington and Till Valley.



### Consultation on Draft Recommendations

- 12.6 responses were received to the online survey, with 5 in agreement and 1 in disagreement. Comments in agreement included that Till Valley had a natural link with Amesbury, that it was a cohesively linked area, and was more representative for the area.
- 13. The comment in disagreement was in fact in relation to the boundaries of the Electoral Divisions, which have already been determined by the LGBCE, rather than the composition of Electoral Divisions within the proposed Area Board.
- 14. Comments were also received from Amesbury Town Council and Tilshead Parish Council raising no objections to the proposal.
- 15. Following consideration of comments and discussion, it was therefore agreed to recommend Full Council approve the Amesbury Area Board as proposed in the Draft Recommendations.

Area Board Boundary Review 2020 - Final Recommendations of the Electoral Review Committee

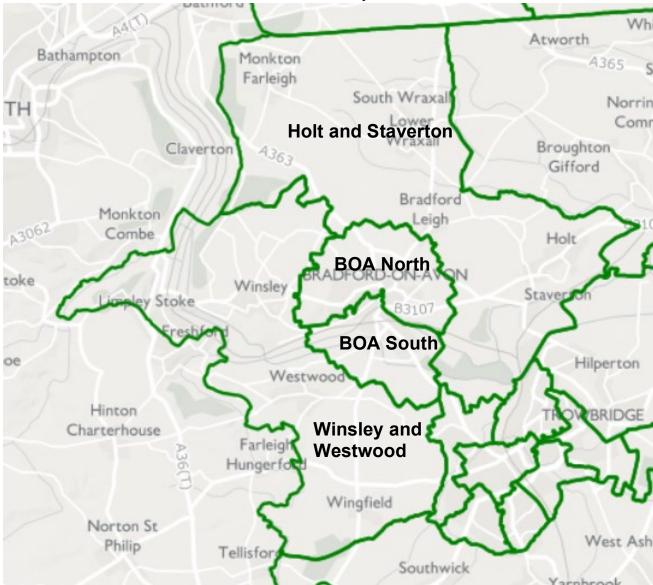
# **Recommendation 1**

That Amesbury Area Board comprise the Divisions of Amesbury East and Bulford, Amesbury South, Amesbury West, Avon Valley, Durrington and Till Valley.

# **Bradford on Avon**

Current Area Board

16. The existing Area Board comprises the Divisions of Bradford on Avon North, Bradford on Avon South, Holt and Staverton and Winsley and Westwood.

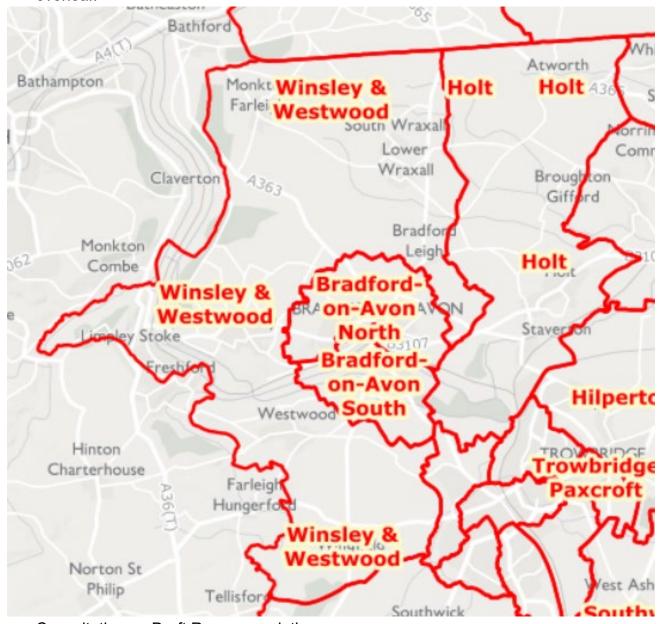


# **Preparation of Draft Recommendations**

- 17. The only change for the incoming Divisions was the inclusion of the parish of Atworth in the Holt Division. Atworth had previously been within the Melksham Area Board. However, given the larger part of the Division was within Bradford on Avon and Atworth's location between the two main towns, it was agreed Holt should be within the Bradford on Avon Area Board. This would also ensure the area had four members.
- 18. It was not considered there was any reason to expand the area to include Divisions to the north and south, and that Hilperton Division was closely aligned to Trowbridge.

# Proposed Area Board

19. Accordingly, it was proposed that the Area Board comprise the Divisions of Bradford on Avon North, Bradford on Avon South, Holt and Winsley and Westwood, as listed overleaf.



# Consultation on Draft Recommendations

- 20.1 comment was received to the online survey. This was marked as an amendment, stating that Area Boards should be reformed 'to become democratic assemblies of all elect representatives in the area unitary, town and parish'. The Committee only has responsibility for recommending boundaries for Area Boards to Full Council.
- 21. Following consideration of comments and discussion, it was therefore agreed to recommend Full Council approve the Bradford-on-Avon Area Board as proposed in the Draft Recommendations, for the reasons set out above.

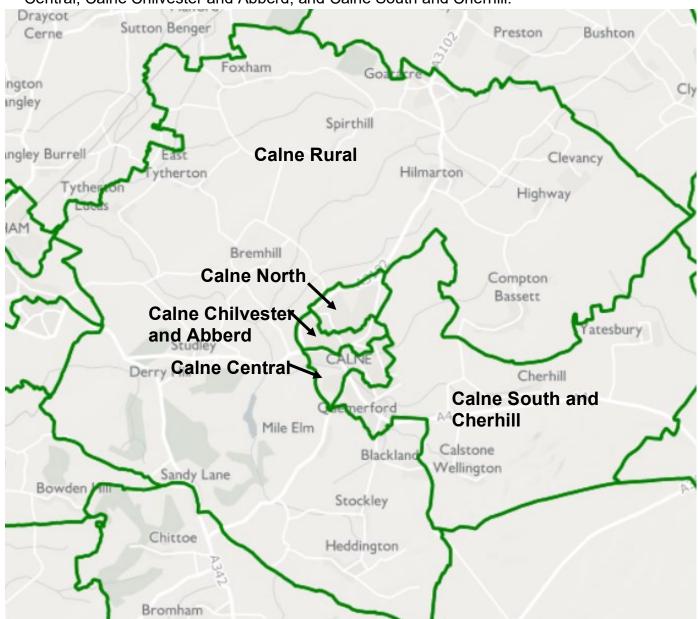
# **Recommendation 2**

That Bradford-on-Avon Area Board comprise the Divisions of Bradford-on-Avon North, Bradford-on-Avon South, Holt, and Winsley & Westwood.

# <u>Calne</u>

# Current Area Board

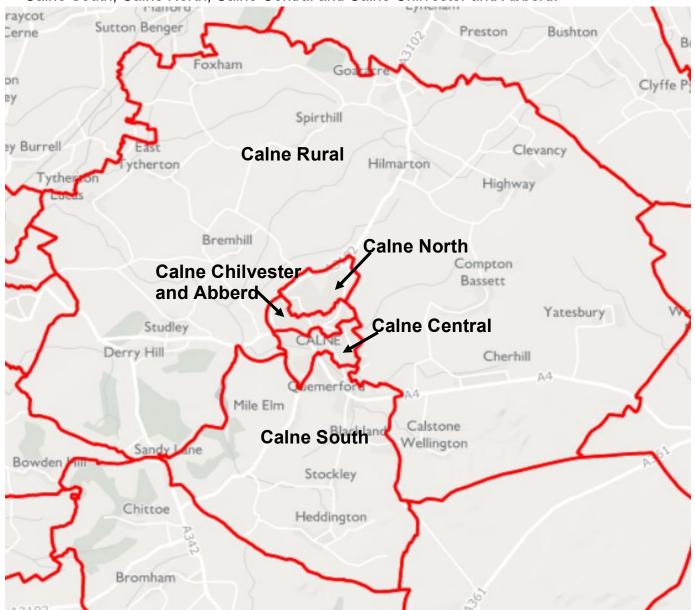
22. The existing Area Board comprises the Divisions of Calne Rural, Calne North, Calne Central, Calne Chilvester and Abberd, and Calne South and Cherhill.



# <u>Preparation of Draft Recommendations</u>

23. The Committee did not consider there were any reasons of geography or community, or changes arising from the incoming divisions, to amend the existing boundaries of the Area Board.

24. Accordingly, it was proposed that the Area Board comprise the Divisions of Calne Rural, Calne South, Calne North, Calne Central and Calne Chilvester and Abberd.



#### Consultation on Draft Recommendations

- 25.2 comments were received to the online survey, with 1 in agreement and 1 which was stated to be in disagreement. This comment raised issues regarding the Sutton Benger Surgery, a branch of Patford House Partnership, which is based in Calne.
- 26. It was noted that the parish of Sutton Benger is within the Kington Division, which is currently proposed to remain within the Chippenham Area Board and includes the parishes of Chippenham Without, Kington St Michael, Kington Langley, Langley Burrell Without, Christian Malford, Seagry and Stanton St Quintin, and appropriate within that Area Board.
- 27. Following consideration of comments and discussion, the Committee agreed to recommend Full Council approve the Calne Area Board as originally proposed in the Draft Recommendations, for the reasons set out above.

# **Recommendation 3**

That Calne Area Board comprise the Divisions of Calne Central, Calne Chilvester and Abberd, Calne North, Calne Rural, and Calne South.

# **Chippenham and Villages**

Current Area Board

28. The existing Chippenham Area Board comprises the Divisions of By Brook, Kington, Chippenham Cepen Park and Redlands, Chippenham Cepen Park and Derriads, Chippenham Hardens and England, Chippenham Hardenhuish, Chippenham Lowden and Rowden, Chippenham Monkton, Chippenham Pewsham, and Chippenham Queens and Sheldon.

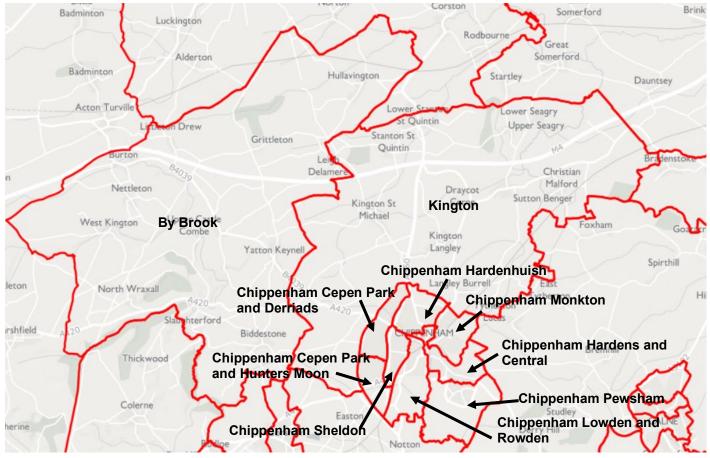


# Preparations of Draft Recommendations

- 29. The Committee noted that the incoming Divisions had not amended the external boundaries of the current Area Board. It noted that Kington, while being rurally focused, included communities closely linked by proximity to the town of Chippenham.
- 30. The Committee did consider whether By Brook Division should remain in the Area Board, given it had no boundary to any Chippenham Town Division and was of rural character, noting the implementation of a rural village forum for the current Area Board to give greater representation to the non-urban parishes.
- 31. However, the Committee felt there was no superior arrangement than the present situation, and that on balance By Brook looked to Chippenham more than it would to other places such as Malmesbury or Corsham.
- 32. Following the Community Governance Review decision by Full Council on 9 September 2020, Lacock Parish would not be split between Area Boards by the proposal.

Area Board Boundary Review 2020 - Final Recommendations of the Electoral Review Committee Proposed Area Board

33. Accordingly, it was proposed that the Area Board comprise the Divisions of By Brook, Kington, Chippenham Cepen Park and Derriads, Chippenham Cepen Park and Hunters Moon. Chippenham Hardens and Central, Chippenham Hardenhuish, Chippenham Lowden and Rowden, Chippenham Monkton, Chippenham Pewsham and Chippenham Sheldon.



#### Consultation on Draft Recommendations

- 34.1 comment was received to the online survey, which was in agreement on behalf of Chippenham Town Council.
- 35. Additionally, at its meeting on 7 October 2020 the Unitary Members of the Area Board supported recommending that it be renamed as the 'Chippenham and Villages Area Board' in order to reflect the large rural parts of the community area.
- 36. Following consideration of comments and discussion, it was therefore agreed to recommend Full Council approve the Area Board as proposed in the Draft Recommendations, for the reasons set out above, but with the name of 'Chippenham and Villages Area Board' as reflecting the views of local Members on appropriate terminology.

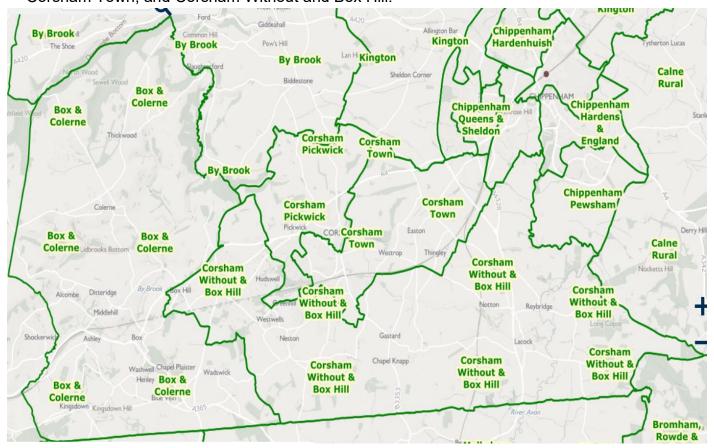
#### Recommendation 4

That the Chippenham and Villages Area Board comprise the Divisions of By Brook, Chippenham Cepen Park and Derriards, Chippenham Cepen Park and Hunters Moon, Chippenham Hardenhuish, Chippenham Hardens and Central, Chippenham Lowden and Rowden, Chippenham Monkton, Chippenham Pewsham, Chippenham Sheldon, and Kington.

#### **Corsham**

# **Current Area Board**

37. The existing Area Board comprises the Divisions of Box and Colerne, Corsham Pickwick, Corsham Town, and Corsham Without and Box Hill.

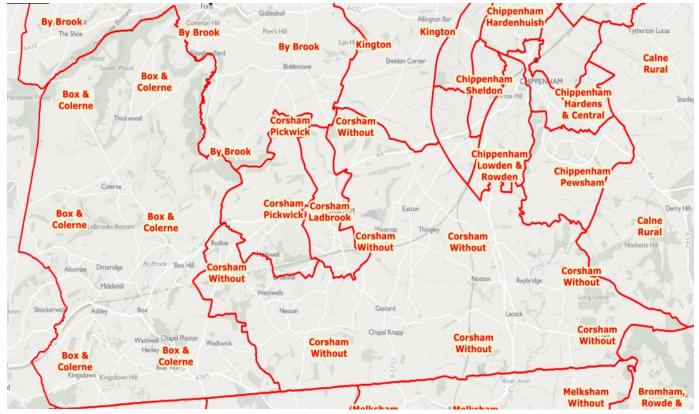


# Preparations of Draft Recommendations

- 38. It was not considered there were any community connections sufficient to include further Divisions from the north and south, and the current inclusion of four Divisions together including four parishes, was appropriate.
- 39. Following the Community Governance Review decision by Full Council on 9 September 2020, Lacock Parish would not be split between Area Boards by the proposal.

## Proposed Area Board

40. Accordingly, it was proposed that the Area Board comprise the Divisions of Box and Colerne, Corsham Ladbrook, Corsham Pickwick, and Corsham Without.



# Consultation on Draft Recommendations

- 41.3 comments were received to the online survey, with all being in agreement. Comments included that the proposals incorporated all parishes in the Corsham Area.
- 42. A comment was also received from Box Parish Council raising no objections to the proposal.
- 43. Following consideration of comments and discussion, it was therefore agreed to recommend Full Council approve the Area Board as proposed in the Draft Recommendations, for the reasons set out above.

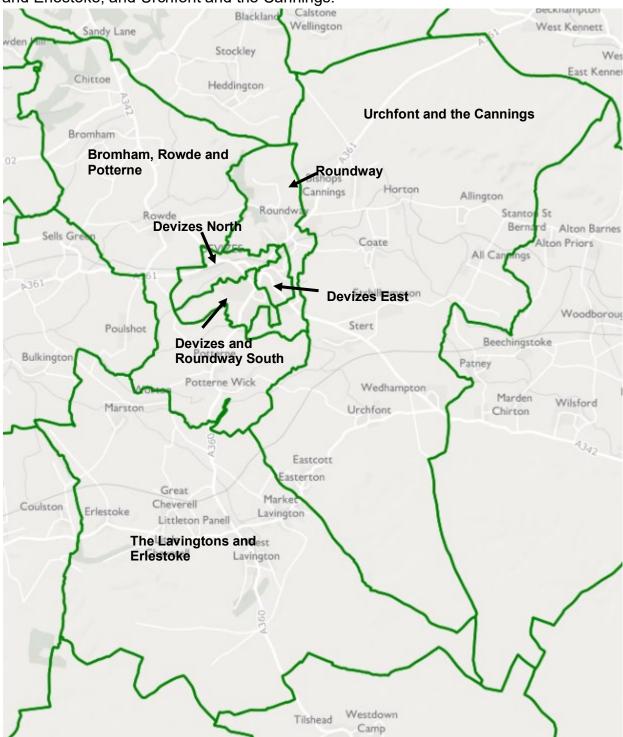
# **Recommendation 5**

That the Corsham Area Board comprise the Divisions of Box & Colerne, Corsham Ladbrook, Corsham Pickwick, and Corsham Without.

#### **Devizes**

## Current Area Board

44. The existing Area Board comprises the Divisions of Bromham, Rowde and Potterne, Devizes East, Devizes North, Devizes and Roundway South, Roundway, The Lavingtons and Erlestoke, and Urchfont and the Cannings.



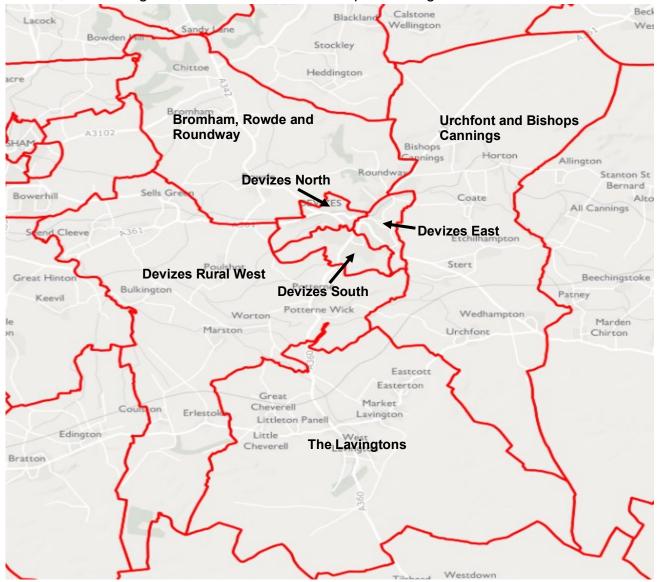
# Preparation of Draft Recommendations

45. As a result of the Electoral Review of Wiltshire Council the parishes of Seend, Bulkington and Poulshot, currently part of Melksham Area Board, had been included within the Devizes Rural West Division, along with the parish of Coulston, currently a part of Westbury Area Board. The parish of All Cannings had been included with the Pewsey Vale West Division.

- 46. The Committee noted that a significant part of the Devizes Rural West Division was presently associated with the Melksham area, although the majority of the electorate of the area was associated with Devizes. Communities such as Potterne were closely linked with the town, whilst the parish of Seend lay between Melksham and Devizes, with other parishes relatively isolated but sharing character as smaller, rural communities.
- 47. On balance, the Committee considered that the overall Division was most closely aligned with Devizes and noted that given its name inclusion in another area would be a confusing arrangement. It therefore resolved to recommend the inclusion of the Division within Devizes Area Board.
- 48. It was not considered there was any justification for inclusion of further divisions within the area, noting the cohesive arrangements around Calne, the strong community links of the Pewsey Vale, and the geographic separation from other communities within the Warminster and Amesbury areas. Urchfont and Bishops Cannings was closely linked with Devizes and would not appropriately fit within another area.

# Proposed Area Board

49. Accordingly, it was proposed that the Area Board comprise the Divisions of Bromham, Rowde and Roundway, Devizes East, Devizes North, Devizes South, Devizes Rural West, The Lavingtons, and Urchfont and Bishops Cannings.



Area Board Boundary Review 2020 - Final Recommendations of the Electoral Review Committee Consultation on Draft Recommendations

- 50.12 comments were received to the online survey, 10 in agreement, 1 in disagreement and 1 suggesting an amendment. Comments in agreement included that the proposals fairly represented the communities which look to Devizes as their market or principal town, that it was geographically sensible, and it recognised local sentiments.
- 51.1 of those survey comments confirmed that Devizes Town Council supported the proposals. An additional comment was also received from Easterton Parish Council raising no objections to the proposal.
- 52. The comment in disagreement enquired why the parish of All Cannings was being moved to Pewsey when it has many links with Etchilhampton.
- 53. The parish of All Cannings is presently in the Electoral Division of Urchfont and the Cannings, which is within Devizes Area Board. The parish of Etchilhampton is also within that Electoral Division. However, from May 2021 All Cannings will be within the Electoral Division of Pewsey Vale West, whilst Etchilhampton will be within the Electoral Division of Urchfont and Bishops Cannings. The Pewsey Vale West Electoral Division also includes the parishes of Stanton St Bernard, Alton, Wilcot, Huish and Oare, Woodborough, Manningford, Patney, Beechingstoke, North Newnton, Upavon, Rushall, Charlton, Wilsford, Marden, and Chirton.
- 54. A submission was also received from Seend Parish Council, noting its links with Melksham which would be ongoing with many local issues, and their distance from Devizes, and their wish to remain with Melksham Area Board. This was also requested in the survey comment seeking amendment to the proposal.
- 55. The parish of Seend is presently within the Summerham and Seend Electoral Division, which is included as part of Melksham Area Board. From May 2021 it will be part of the Devizes Rural West Electoral Division.
- 56. The Devizes Rural West Electoral Division also includes the parishes of Poulshot, Potterne, Bulkington, Worton, Erlestoke and Coulston. Approximately 57% of the projected electorate of the Electoral Division is presently within the Devizes Area Board, 39% presently within the Melksham Area Board, and 4% presently within the Westbury Area Board. The Committee considered, on balance, that the Division most appropriately fit with Devizes Area Board, given all the parishes involved.
- 57. Following consideration of comments and discussion, it was therefore agreed to recommend Full Council approve the Area Board as initially proposed in the Draft Recommendations, for the reasons originally set out above.

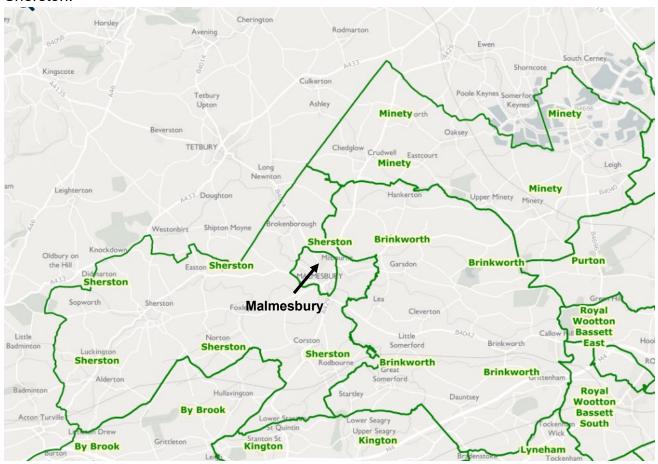
# Recommendation 6

That the Devizes Area Board comprise the Divisions of Bromham, Rowde and Roundway, Devizes East, Devizes North, Devizes Rural West, Devizes South, The Lavingtons, and Urchfont and Bishops Cannings.

#### **Malmesbury**

#### **Current Area Board**

58. The existing Area Board comprises the Divisions of Malmesbury, Minety, Brinkworth and Sherston.

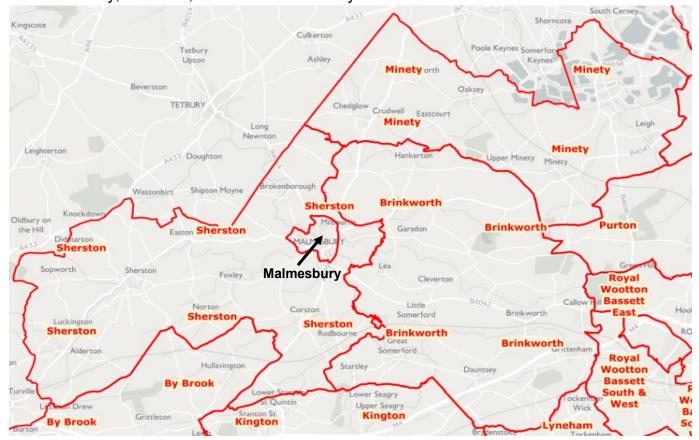


#### Preparation of Draft Recommendations

- 59. No areas external to the current Area Board had been included within the incoming Divisions, with the only change being inclusion of part of Malmesbury in the Sherston Division.
- 60. The Committee did consider whether the Divisions of By Brook or Kington might be included as part of the Malmesbury area, but concluded that although By Brook in particular had some separation from Chippenham, neither Division had closer connections with Malmesbury than with Chippenham.
- 61. Additionally, it was not considered that any Divisions to the East such as Cricklade and Latton had any community connections sufficient to suggest inclusion within the area.

# Area Board Boundary Review 2020 - Final Recommendations of the Electoral Review Committee Proposed Area Board

62. Accordingly, it was proposed that the Area Board continue to comprise the Divisions of Malmesbury, Sherston, Brinkworth and Minety.



# Consultation on Draft Recommendations

- 63.1 comment was received to the online survey, which was in agreement with the proposal. Malmesbury Town Council also confirmed they were in support of the proposal.
- 64. Following consideration of comments and discussion, it was therefore agreed to recommend Full Council approve the Area Board as proposed in the Draft Recommendations, for the reasons set out above.

# **Recommendation 7**

That the Malmesbury Area Board comprise the Divisions of Brinkworth, Malmesbury, Minety and Sherston.

#### **Marlborough**

#### **Current Area Board**

65. The existing Area Board comprises the Divisions of Aldbourne and Ramsbury, Marlborough East, Marlborough West, and West Selkley.



## Preparation of Draft Recommendations

- 66. As a result of the Electoral Review of Wiltshire Council the parishes of Broad Hinton and Winterbourne Bassett had been include as part of the Lyneham Division, presently within the Royal Wootton Bassett and Cricklade Area Board.
- 67.it was noted that 86% of the projected electorate for the Division were presently contained within Royal Wootton Bassett and Cricklade Area Board. Given this, and the links between the new parishes and Broad Town, the Committee recommended that Lyneham remain within that community area.
- 68. Marlborough Town had been included in two Divisions, each with a number of rural parishes attached.
- 69. As a result, this would leave the Marlborough area with only three electoral divisions, meaning it would be vulnerable to becoming inquorate in the event of absence or conflict of a single Member.
- 70. The Committee considered whether the Marlborough area could be merged into a single area board with Pewsey, as the South West Wiltshire Area Board also contained more than a single community area. Both areas were large, rural areas with three Divisions. However, it was considered each had strong individual characters and that it would not be appropriate to merge the two together.

- 71. It was therefore considered whether to include the two areas in an area committee, which would enable Members from one to substitute for the other if necessary. Such an arrangement was presently in place for Pewsey and Tidworth.
- 72. The Committee felt that the present arrangements for Pewsey and Tidworth had ensured effective administration whilst retaining the community cohesiveness of both areas, and that the approach was suitable for Marlborough and Pewsey.
- 73. As Tidworth would also continue to only have three members, the Committee considered whether such an arrangement could be extended to cover all three areas in an Eastern Wiltshire Area Committee. Despite the distance between Tidworth and Marlborough, the Committee did not consider such cooperation would be inappropriate given other arrangements such as the Eastern Area Planning Committee and agreed all three community areas could appropriately substitute for one another.

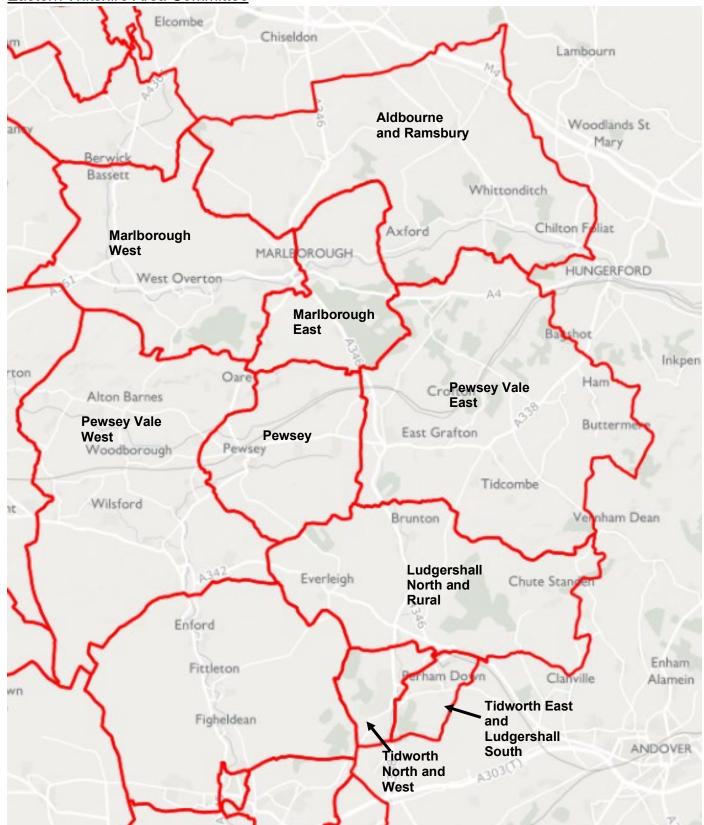
# Proposed Area Board

74. Accordingly, it was proposed that the Area Board comprise the Divisions of Aldbourne and Ramsbury, Marlborough East and Marlborough West.



- 75. The Committee also agreed that there should be an Eastern Wiltshire Area Committee, shown overleaf, which would appoint members to Marlborough, Pewsey and Tidworth Area Boards to enable substitution between the Area Boards.
- 76. Whilst each Area Board would meet separately, appoint their own chairmen and decide on community grants, the Committee did recommend that the Eastern Wiltshire Area Committee should meet as a group several times a year in order to enable closer cooperation on wider community issues.

Eastern Wiltshire Area Committee



#### Consultation on Draft Recommendations

- 77.9 comments were received to the online survey, with 3 in agreement and 6 in disagreement with the proposal. Comments in agreement included it being simpler.
- 78.5 of the comments in disagreement referenced objections to being included within the Pewsey Vale East Division or Pewsey generally, referencing matters including local

Area Board Boundary Review 2020 - Final Recommendations of the Electoral Review Committee surgeries being in Ramsbury and connections of the parish of Froxfield with Aldbourne and Ramsbury and lack of connections with Pewsey.

- 79. The parish of Froxfield was previously within the Aldbourne and Ramsbury Electoral Division, which is within Marlborough Area Board, but from May 2021 will be part of the Pewsey Vale East Electoral Division, which is proposed to be within Pewsey Area Board.
- 80. Many of the objections are a continuation of objections raised during the Electoral Review of Wiltshire Council to the inclusion of Froxfield within the Pewsey Vale East Division, the composition of which has been confirmed by Parliament.
- 81. Under the constitution with an Electoral Division only able to be in one Area Board and were Froxfield to be included in the Marlborough Area Board this would mean the entire Division would need to be included. Other parishes in Pewsey Vale East include Little Bedwyn, Great Bedwyn, Burbage, Grafton, Shalbourne, Ham, Buttermere and Tidcombe & Fosbury.
- 82. This would also result in Pewsey Area Board containing only 2 Electoral Divisions under present proposals.
- 83. A further comment in objection was from Marlborough Town Council in disagreement with the proposals. The comments objected to the use of a substitute arrangement to avoid the risk of becoming inquorate for decision making and raised concerns of political balance.
- 84. As an Area Committee, rules on political proportionality do not apply to Area Boards. The council's two current Area Boards with only 3 Electoral Divisions, Pewsey and Tidworth, have operated as independent boards with a substitute arrangement since 2009, which the proposals recommend be extended to include the new 3 member Marlborough Area Board, for rare occasions when it might be needed. Any member who was to be absent would be able to choose which member they wished to substitute in their place.
- 85. The Committee noted the comments received, many of which were more in relation to the Division and did not consider it appropriate in respect of governance or community to amend its Draft Recommendations in respect of the proposed Divisions.
- 86. Additionally, it was satisfied that extending the substitute arrangement already in place for Pewsey and Tidworth to include Marlborough was a suitable administrative arrangement which would not negatively impact the Board arrangements.
- 87. Therefore, following consideration of comments and discussion, it was agreed to recommend Full Council approve the Area Board as proposed in the Draft Recommendations, for the reasons set out above.

# **Recommendation 8**

That the Marlborough Area Board comprise the Divisions of Aldbourne & Ramsbury, Marlborough East and Marlborough West.

Area Board Boundary Review 2020 - Final Recommendations of the Electoral Review Committee

That the Eastern Wiltshire Area Committee comprise the Divisions of Marlborough, Pewsey and Tidworth Area Boards, to enable where appropriate the use of substitution arrangements.

#### **Melksham**

#### **Current Area Board**

88. The existing Area Board comprises the Divisions of Melksham Central, Melksham North, Melksham South, Melksham Without North, Melksham Without South, and Summerham and Seend.



## **Preparation of Draft Recommendations**

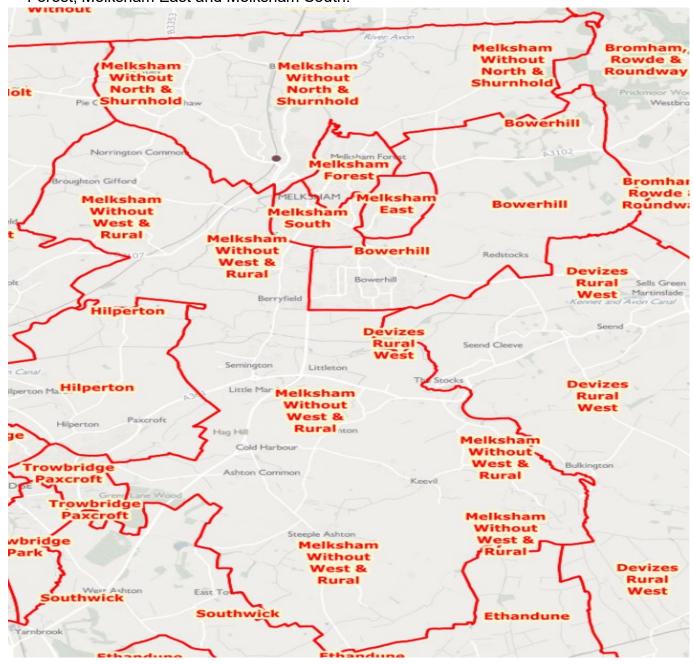
- 89. As a result of the Electoral Review of Wiltshire Council the parishes of Seend, Bulkington and Poulshot, had been included within the Devizes Rural West Division. The parish of Atworth was included within the Holt Division.
- 90. The Committee noted that a significant part of the Devizes Rural West Division was presently associated with the Melksham area, although the majority of the electorate of the area was associated with Devizes. Communities such as Potterne were closely linked with the town, whilst the parish of Seend lay between Melksham and Devizes, with other parishes relatively isolated but sharing character as smaller, rural communities.
- 91. On balance, the Committee considered that the overall Division was most closely aligned

Area Board Boundary Review 2020 - Final Recommendations of the Electoral Review Committee with Devizes and noted that given its name inclusion in another area would be a confusing arrangement. It therefore resolved to recommend the inclusion of the Division within Devizes Area Board rather than Melksham Area Board.

- 92. Whilst Atworth lay between Bradford-on-Avon and Melksham and might have closer links with the latter, the large majority of the Holt Division was presently part of the Bradford-on-Avon Area Board. Furthermore, if the Division were included within Melksham, this would result in the Bradford-on-Avon Area Board being reduced to only three Divisions and requiring some form of substitution arrangement.
- 93. The Committee did not consider that would be appropriate, and therefore recommended that Holt Division remain within Bradford-on-Avon Area Board.

# Proposed Area Board

94. Accordingly, it was proposed that the Area Board comprise the Divisions of Bowerhill, Melksham Without North and Shurnhold, Melksham Without West and Rural, Melksham Forest. Melksham East and Melksham South.



Area Board Boundary Review 2020 - Final Recommendations of the Electoral Review Committee Consultation on Draft Recommendations

- 95.6 comments were received to the online survey. 2 comments were in agreement, stating that there are historic links with villages to the south of the town, Semington in particular.
- 96.4 comments suggested an amendment. 1 stated that the Area Board should still include the parish of Atworth but not Steeple Ashton. 3 stated that the parish of Seend should be included within Melksham Area Board, rather than Devizes Area Board, given the connections with Melksham more than Devizes.
- 97. From May 2021 the parish of Atworth will be part of the Holt Electoral Division, which is presently proposed to be part of the Bradford-on-Avon Area Board, and also includes the parishes of Holt and Staverton. The parish of Steeple Ashton will be part of the Melksham Without West and Rural Electoral Division, including the parishes of Semington, Great Hinton, Keevil and part of the parish of Melksham Without.
- 98. A submission was also received from Seend Parish Council, noting its links with Melksham which would be ongoing with many local issues, and their distance from Devizes, and their wish to remain with Melksham Area Board.
- 99. As noted under the Devizes section, the parish of Seend is presently within the Summerham and Seend Electoral Division, which is within Melksham Area Board. From May 2021 it will be part of the Devizes Rural West Electoral Division. Under the constitution each Division may only be in one Area Board. The Devizes Rural West Electoral Division also includes the parishes of Poulshot, Potterne, Bulkington, Worton, Erlestoke and Coulston. Approximately 57% of the projected electorate of the Electoral Division is presently within the Devizes Area Board, 39% presently within the Melksham Area Board, and 4% presently within the Westbury Area Board.
- 100. The Committee continued to considered, on balance, that the Division most appropriately fit with Devizes Area Board, given all the parishes involved.
- 101. Therefore, following consideration of comments and discussion, it was agreed to recommend Full Council approve the Area Board as proposed in the Draft Recommendations, for the reasons set out above.

#### **Recommendation 9**

That the Melksham Area Board comprise the Divisions of Bowerhill, Melksham Without North and Shurnhold, Melksham Without West and Rural, Melksham Forest, Melksham East and Melksham South.

#### **Pewsey**

#### **Current Area Board**

- 102. The existing Area Board comprises the Divisions of Burbage and the Bedwyns, Pewsey, and Pewsey Vale.
- 103. The Area Board was currently appointed as part of the Pewsey and Tidworth Area Committee, including the Divisions of The Collingbournes and Netheravon, Tidworth, and Ludgershall and Perham Down, to enable substitution arrangements as a result of having only three Divisions.



#### Preparation of Draft Recommendations

- 104. A number of parishes including All Cannings, Tidcombe and Fosbury, and Froxfield had been moved into Pewsey area Divisions.
- 105. The Committee considered whether it was appropriate to merge the Area Board with Marlborough for a single six-Division area board, noting both areas were large and rural with a major town or large village as a focal point. However, the Committee felt that each area had a distinct character, noting the strong community connections of the Pewsey Vale, and so did not resolve to recommend such an option.
- 106. It was therefore considered whether to include the two areas in an area committee, which would enable Members from one to substitute for the other if necessary. Such an arrangement was presently in place for Pewsey and Tidworth.
- 107. The Committee felt that the present arrangements for Pewsey and Tidworth had ensured effective administration whilst retaining the community cohesiveness of both areas, and that the approach was suitable for Pewsey and Marlborough.

108. As Tidworth would also continue to only have three members, the Committee considered whether such an arrangement could be extended to cover all three areas in an Eastern Wiltshire Area Committee. Given the existing arrangement with Tidworth and Pewsey, the Committee did not consider such cooperation would be inappropriate given other arrangements such as the Eastern Area Planning Committee and agreed all three community areas could appropriately substitute for one another.

## **Proposed Area Board**

109. Accordingly, it was proposed that the Area Board comprise the Divisions of Pewsey, Pewsey Vale East and Pewsey Vale West.



- 110. The Committee also agreed that there should be an Eastern Wiltshire Area Committee, shown overleaf, which would appoint members to Marlborough, Pewsey and Tidworth Area Boards to enable substitution between the Area Boards.
- 111. Whilst each Area Board would meet separately, appoint their own chairmen and decide on community grants, the Committee did recommend that the Eastern Wiltshire Area Committee should meet as a group several times a year in order to enable closer cooperation on wider community issues.

Eastern Wiltshire Area Committee Elcombe Chiseldon Lambourn Aldbourne Woodlands St. and Ramsbury Mary Basserr Whittonditch Chilton F Axford Marlborough West MARLE OROUGH HUNGERFORD West Overton Marlborough East Inkpen rton **Pewsey Vale** Alton Barnes East **Pewsey Vale** Buttern East Grafton West Pewsey Woodborough Tidcombe Wilsford Brunton ham Dean Ludgershall Everleigh Chute Stan North and Rural Enford Enham Fittleton Alamein **Tidworth East** Figheldean Ludgershall ANDOVER South Tidworth North and West

## Consultation on Draft Recommendations

- 112. 17 comments were received to the online survey, with 3 in agreement and 13 in disagreement. Comments in agreement included that it was an efficient way to meet the needs of parishes and would not affect the efficiency of the current Area Board.
- 113. 1 Comment was listed as an amendment, stating that a reference to the parish of Chirton should be corrected to Chirton and Conock Parish Council. Council information is that the legal name of the parish is Chirton, however a request could be made to amend this at a future date if the parish wished.

- 114. Many of the comments in disagreement directly referenced the parish of Froxfield and its connections with Marlborough and the current Marlborough Area Board, stating it has limited community or geographic links with Pewsey Area Board. Other comments referred to a parish or parish council they state has relationships and connections with Marlborough and were from postcodes in the Froxfield area.
- 115. As noted under the Marlborough summary, above, the Parish of Froxfield will be within the Pewsey Vale East Electoral Division from May 2021. Including Pewsey Vale East within the Marlborough Area Board would leave only two Electoral Divisions within Pewsey Area Board under the current proposals, which would have governance implications as it could not be quorate for decision making.
- 116. A comment was also received from Wilcot, Huish and Oare Parish Council, stating continued opposition to any amalgamation of the Pewsey Area Board with Marlborough or Tidworth.
- 117. It was noted that the Pewsey Area Board is administratively at present a Sub-Committee of the Pewsey and Tidworth Area Committee, to enable substitution arrangements as each Board has only three Electoral Divisions. The Draft Recommendations proposal extends the arrangement to include Marlborough as it would also now have only three Electoral Divisions, but each area would retain its own Area Board as is the case at present.
- 118. The Committee in discussion noted the comments received, many of which were more in relation to the Division and did not consider it appropriate in respect of governance or community to amend its Draft Recommendations in respect of the proposed Divisions.
- 119. Additionally, it was satisfied that extending the substitute arrangement already in place for Pewsey and Tidworth to include Marlborough was a suitable administrative arrangement which would not negatively impact the Board arrangements for those areas already within such an arrangement as with Pewsey
- 120. Therefore, following consideration of comments and discussion, it was agreed to recommend Full Council approve the Area Board as proposed in the Draft Recommendations, for the reasons set out above.

## Recommendation 10

That the Pewsey Area Board comprise the Divisions of Pewsey, Pewsey Vale East and Pewsey Vale West

That the Eastern Wiltshire Area Committee comprise the Divisions of Marlborough, Pewsey and Tidworth Area Boards, to enable where appropriate the use of substitution arrangements.

## **Royal Wootton Bassett and Cricklade**

#### **Current Area Board**

121. The existing Area Board comprises the Divisions of Cricklade and Latton, Purton, Royal Wootton Bassett East, Royal Wootton Bassett South, Royal Wootton Bassett North and Lyneham.



#### Preparation of Draft Recommendations

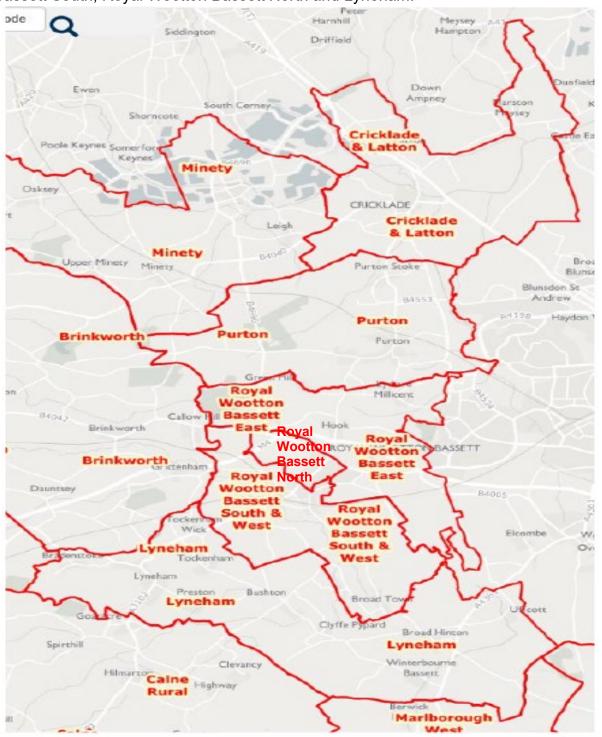
- 122. As a result of the Electoral Review of Wiltshire Council, the Division of Lyneham will now include the parishes of Broad Hinton and Winterbourne Bassett, currently within the West Selkley Division of Marlborough Area Board.
- 123. In reviewing the area, the Committee did not consider there was any justification in including the Divisions of Brinkworth or Minety in the community area. Geographically the two Divisions were separated from the communities focusing around Cricklade and Royal

Area Board Boundary Review 2020 - Final Recommendations of the Electoral Review Committee Wootton Bassett and along the border with Swindon. Equally, neither the Cricklade and Latton or Purton Divisions had closer connections to the Malmesbury area than with Royal Wootton Bassett.

124. In respect of the Lyneham Division, it was noted that 86% of the projected electorate for the Division were presently contained within Royal Wootton Bassett Area Board. Given this, and the links between the new parishes and Broad Town, the Committee recommended that Lyneham remain within the community area.

# Proposed Area Board

125. Accordingly, it was proposed that the Area Board continue to comprise the following Divisions: Cricklade and Latton, Purton, Royal Wootton Bassett East, Royal Wootton Bassett South, Royal Wootton Bassett North and Lyneham.



Area Board Boundary Review 2020 - Final Recommendations of the Electoral Review Committee Consultation on Draft Recommendations

- 126. 5 comments were received to the online survey, with 4 being in agreement and 1 in disagreement.
- 127. Comments in agreement included that it was logical and the only change of two additional parishes was realistic as a result of the Electoral Division changes.
- 128. The comment in disagreement was on behalf of the joint Parish Council of Broad Hinton and Winterbourne Bassett, however the objection was focused upon the composition of the Lyneham Electoral Division and the inclusion of those two parishes within that Division, not the composition of the Area Board. The inclusion of the parishes within the Lyneham Electoral Division has already been determined by the LGBCE and approved by Parliament and could not be revisited and changed as the parish council requested.
- 129. The Committee continued to consider that as set out for the Draft Recommendations the nature of the incoming Divisions and their composition meant that for reasons of community and governance Lyneham should remain within the Royal Wootton Bassett and Cricklade Area Board.
- 130. Therefore, following consideration of comments and discussion, it was agreed to recommend Full Council approve the Area Board as proposed in the Draft Recommendations, for the reasons set out above.

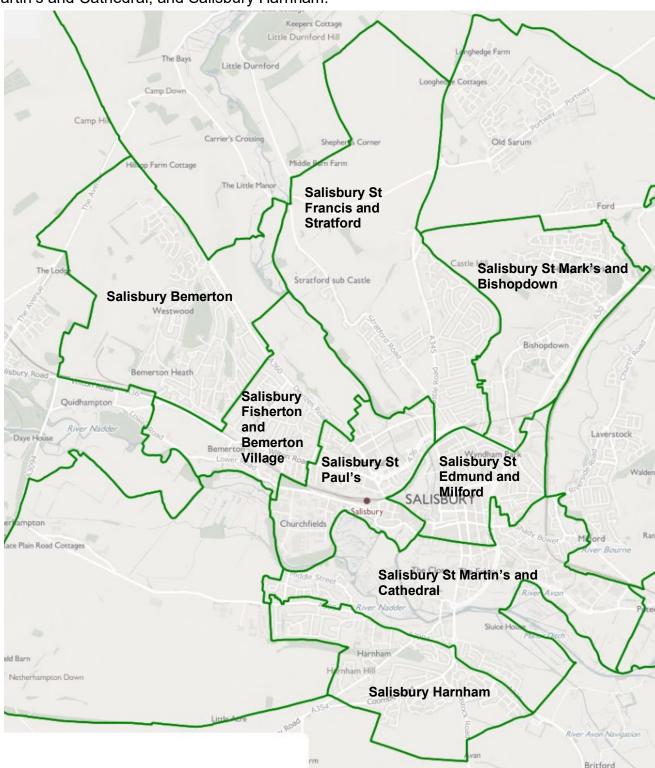
# **Recommendation 11**

That the Royal Wootton Bassett and Cricklade Area Board comprise the Divisions of Cricklade and Latton, Purton, Royal Wootton Bassett East, Royal Wootton Bassett South, Royal Wootton Bassett North and Lyneham.

#### **Salisbury**

## **Current Area Board**

131. The existing Area Board comprises the Divisions of Salisbury Bemerton, Salisbury Fisherton and Bemerton Village, Salisbury St Paul's, Salisbury St Francis and Stratford, Salisbury St Mark's and Bishopdown, Salisbury St Edmund and Milford, Salisbury St Martin's and Cathedral, and Salisbury Harnham.



# Preparation of Draft Recommendations

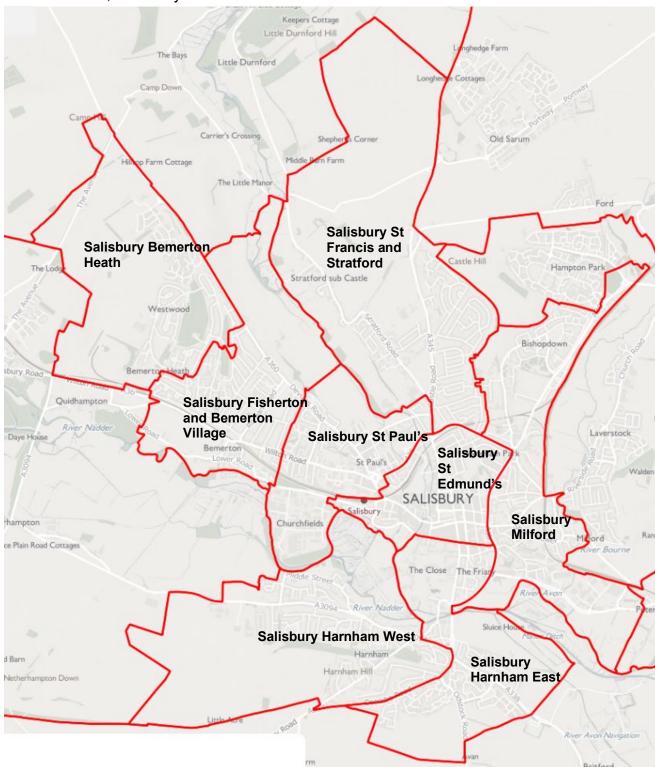
132. The existing Salisbury Area Board was the only Area Board where a parish was split between different Area Boards, with part of the parish of Laverstock and Ford within the Salisbury St Mark's and Bishopdown Division. Since the establishment of the Area Board

Area Board Boundary Review 2020 - Final Recommendations of the Electoral Review Committee in 2009, more of the area had been transferred from the parish of Salisbury to Laverstock and Ford.

- 133. The Committee did not believe splitting parishes between Area Boards was sensible or desirable given the potential administrative confusion and community difficulty this could, and had, created in the past. It therefore resolved not to split a parish between different Area Boards.
- 134. Following the Community Governance Review decision by Full Council on 9 September 2020, Netherhampton Parish would not be split between Area Boards by the proposal.
- 135. There was some discussion of whether the smaller, more urban Division of Wilton would appropriately fit within the Salisbury Area Board. However, despite the proximity of the two areas, it was considered that Wilton's strong character apart from the city meant it should remain in its present Area Board.
- 136. It was also not considered appropriate that the Area Board expand to cover the rural parishes to the south and east of the city, given the strength of the communities as distinct from the city-based divisions.
- 137. In considering whether any other Divisions should be included within the Area Board the Committee noted as above its consideration that parishes not be split between Area Boards.
- 138. The former Bourne and Woodford Valley Division, currently within Amesbury Area Board, was now divided between the Winterslow and Upper Bourne Valley Division and the Old Sarum and Lower Bourne Valley Division. Both of those Divisions included areas previously within the Southern Area Board.
- 139. Additionally, the parish of Idmiston had been split between those two divisions by the LGBCE. The Committee therefore considered both should be in the same Area Board. The Parish of Laverstock and Ford, moreover, was split between the Old Sarum and Lower Bourne Valley Division and the Laverstock Division. To avoid splitting a parish between Area Boards, all three would need to be included in the same area.
- 140. The Committee did not consider creating a three-member Area Board of just those Divisions was justified or appropriate, given they would be dominated by Laverstock & Ford, and it would mean a further three Member Board to the south, with associated problems for a quorum for decision making.
- 141. As such, it was not considered that there was any justification based on community or geography to extend the Salisbury Area Board to include an area covering through the Bourne Valley to Cholderton or to the border of Wiltshire at Winterslow. It was not appropriate to include only the Laverstock Division, separated from a significant portion of the rest of the Laverstock and Ford parish.

# Area Board Boundary Review 2020 - Final Recommendations of the Electoral Review Committee Proposed Area Board

142. Accordingly, it was proposed that the Area Board comprise the Divisions of Salisbury Bemerton Heath, Salisbury Fisherton and Bemerton Village, Salisbury St Paul's, Salisbury St Francis and Stratford, Salisbury St Edmund's, Salisbury Milford, Salisbury Harnham East, Salisbury Harnham West.



#### Consultation on Draft Recommendations

- 143. No comments were received regarding Salisbury Area Board during the consultation.
- 144. Therefore, it was agreed to recommend Full Council approve the Area Board as proposed in the Draft Recommendations, for the reasons set out above.

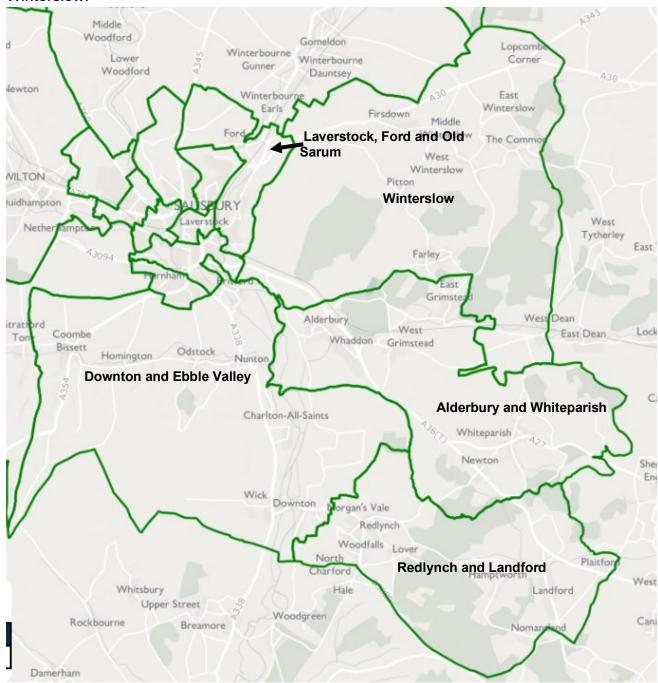
# **Recommendation 12**

That the Salisbury Area Board comprise the Divisions of Salisbury Bemerton Heath, Salisbury Fisherton and Bemerton Village, Salisbury St Paul's, Salisbury St Francis and Stratford, Salisbury St Edmund's, Salisbury Milford, Salisbury Harnham East, Salisbury Harnham West.

#### **Southern**

#### **Current Area Board**

145. The existing Area Board comprises the Divisions of Laverstock, Ford and Old Sarum, Alderbury and Whiteparish, Redlynch and Landford, Downton and Ebble Valley, and Winterslow.



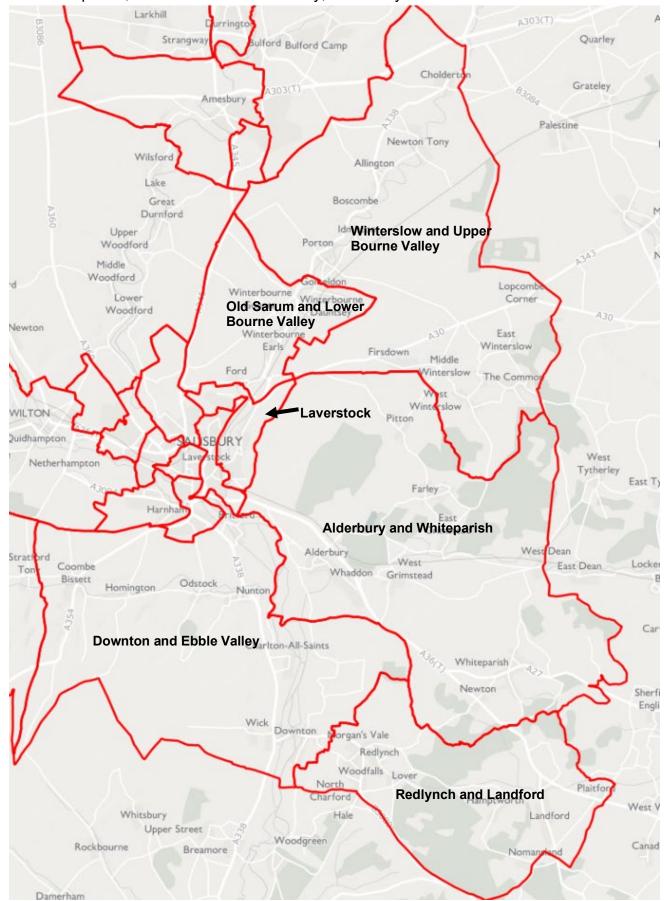
#### **Preparation of Draft Recommendations**

- 146. The Committee did not believe splitting parishes between Area Boards was sensible or desirable given the potential administrative confusion and community difficulty this could, and had, created in the past. It therefore resolved not to split a parish between different Area Boards.
- 147. The former Bourne and Woodford Valley Division presently within Amesbury Area Board was now divided between the Winterslow and Upper Bourne Valley Division and the Old Sarum and Lower Bourne Valley Division. Both of those Divisions included areas

Area Board Boundary Review 2020 - Final Recommendations of the Electoral Review Committee previously within the Southern Area Board.

- 148. Additionally, the parish of Idmiston had been split between those two divisions by the LGBCE. The Committee therefore considered both should be in the same Area Board. The Parish of Laverstock and Ford, moreover, was split between the Old Sarum and Lower Bourne Valley Division and the Laverstock Division. To avoid splitting a parish between Area Boards, all three would need to be included in the same area.
- 149. The Committee did not consider creating a three-member Area Board of just those Divisions was justified or appropriate, given they would be dominated by Laverstock and Ford, and it would mean a further three Member Board to the south, with associated problems for a quorum for decision making.
- 150. Therefore, the Committee had to decide if the three Divisions should be within the Amesbury Area Board or a South East Wiltshire Area Board.
- 151. In terms of projected electorate, the majority had previously been within the Southern Area Board, though significant numbers had not. Connections between the Upper Bourne Valley and the southern area were not great, however the nature of the Division, which the Council had objected to, could not be altered. Winterslow was the most significant settlement of that Division and including all three Divisions with Amesbury would create an extremely large community area stretching from Enford to the borders of Salisbury.
- 152. Therefore, on balance, it was considered that the three divisions most appropriately fitted with the South East area.
- 153. It was discussed whether other areas could be included within the Area Board, such as Wilton or Fovant and Chalke Valley, however it was not felt that there were sufficient connections to justify such an arrangement.

154. Accordingly, it was proposed that the Area Board comprise the Divisions of Laverstock, Old Sarum and Lower Bourne Valley, Winterslow and Upper Bourne Valley, Alderbury and Whiteparish, Downton and Ebble Valley, and Redlynch and Landford.



Area Board Boundary Review 2020 - Final Recommendations of the Electoral Review Committee Consultation on the Draft Recommendations

- 155. 3 comments were received to the online survey, with 12 in agreement and 1 in disagreement.
- 156. Comments in agreement included that the proposals retained Laverstock & Ford in one Area Board, that it was a sensible area, but also noting that some areas may feel a bit isolated. 1 comment stated that renaming the area to South East [Wiltshire] Area Board might address concerns of areas around Porton and Idmiston, previously within the Amesbury Area Board, about the expanded area. Others confirmed that Pitton and Farley Parish Council and Britford Parish Council were in agreement with the proposal.
- 157. The comment in disagreement stated it would prefer to retain the title of Southern Area Board as more reflective of the Geography of the area.
- 158. At its meeting on 1 October 2020, a majority of the Unitary Members of the Southern Area Board supported retaining the name of Southern Area Board for the proposed area. An additional comment was also received from the Chairman of the Area Board affirming the name Southern Wiltshire Area Board.
- 159. A comment from Winterslow Parish Council supported the makeup of South East Wiltshire Area Board, as did Winterbourne Parish Council, so that the Bourne Valley parishes were all in the same Board.
- 160. The Committee considered the comments and noted no disagreement had been received on the composition of Divisions within the Area Board, and so upheld its Draft Recommendations.
- 161. In respect of the name while there were some comments in support of the Draft Recommendation name, there was a clear view that retaining the present naming arrangements was most appropriate. There was some confusion over how the current Area Board was referred to, and the Committee considered that it was most commonly referred to as the Southern Area Board and therefore this should be the name of the Board officially.
- 162. Therefore, following consideration of comments and discussion, it was agreed to recommend Full Council approve the Area Board as proposed in the Draft Recommendations, for the reasons set out above, with the name Southern Area Board.

## Recommendation 13

That the Southern Area Board comprise the Divisions of Laverstock, Old Sarum and Lower Bourne Valley, Winterslow and Upper Bourne Valley, Alderbury and Whiteparish, Downton and Ebble Valley, and Redlynch and Landford.

## **South West Wiltshire**

#### **Current Area Board**

164. The existing Area Board comprises the Divisions of Mere, Nadder and East Knoyle, Tisbury, Fovant and Chalke Valley, and Wilton and Lower Wylye Valley.

165. The Area Board includes the community areas of Mere, Tisbury and Wilton.



## <u>Preparation of Draft Recommendations</u>

- 166. As a result of the Electoral Review of Wiltshire Council the parishes of Steeple Langford and Wylye had been included within the Nadder Valley Division, and the parish of South Newton within the Till Valley Division.
- 167. As the vast majority of the area and population of the Nadder Valley Division was comprised of areas within the current South West Wiltshire Area Board it was recommended to remain within that Board. As the vast majority of the area and population of the Till Valley Division comprised of areas within the current Amesbury Area Board, it was recommended the Division remain within that Board.
- 168. It was discussed whether the smaller scale and more urban focus of the Wilton Division meant it might be appropriately included within the Salisbury Area Board, but the distinct character of the area as separate to the city meant the Committee did not consider this appropriate.
- 169. It was not considered that any other divisions had stronger connections with other areas.

# Area Board Boundary Review 2020 - Final Recommendations of the Electoral Review Committee Proposed Area Board

170. Accordingly, it was proposed that the Area Board comprise the Divisions of Mere, Nadder Valley, Tisbury, Fovant and Chalke Valley, and Wilton.



#### Consultation on Draft Recommendations

- 171. 5 comments were received to the online survey, with 3 in agreement, 1 in disagreement and 1 suggesting an amendment. A comment in agreement stated it was in line with what had been asked for by the parish council and was listed as being from Swallowcliffe parish. Another from Steeple Langford Parish Council did not object, but made various comments on consultation, integration within the Area Board, grant funding and other matters.
- 172. The suggested amendment stated that the Wilton area had a far more urban characteristic than the very rural south west.
- 173. The comment in disagreement stated that South Newton has much stronger links and affiliation with Wilton than Amesbury.
- 174. The parish of South Newton is presently in the Wilton and Lower Wylye Valley Electoral Division, part of South West Wiltshire Area Board. From May 2021 it will be within the Till Valley Electoral Division, proposed to be within the Amesbury Area Board. The incoming Electoral Division also includes the parishes of Tilshead, Orcheston, Shrewton, Winterbourne Stoke, Berwick St James, Wilsford cum Lake, Woodford, Durnford,

Area Board Boundary Review 2020 - Final Recommendations of the Electoral Review Committee Stapleford and Great Wishford.

- 175. The Committee did not consider the comments provided sufficient reason to change its original recommendation in respect of the Board.
- 176. Therefore, following consideration of comments and discussion, it was agreed to recommend Full Council approve the Area Board as proposed in the Draft Recommendations, for the reasons set out above.

## **Recommendation 14**

That the South West Wiltshire Area Board comprise the Divisions of Mere, Nadder Valley, Fovant & Chalke Valley, Tisbury and Wilton.

#### **Tidworth**

#### **Current Area Board**

- 177. The existing Area Board comprises the Divisions of Tidworth, Ludgershall and Perham Down, and The Collingbournes and Netheravon.
- 178. The Area Board was currently appointed as part of the Pewsey and Tidworth Area Committee, including the Divisions of Pewsey, Pewsey Vale, and Burbage and the Bedwyns, to enable substitution arrangements as a result of having only three Divisions.



## **Preparation of Draft Recommendations**

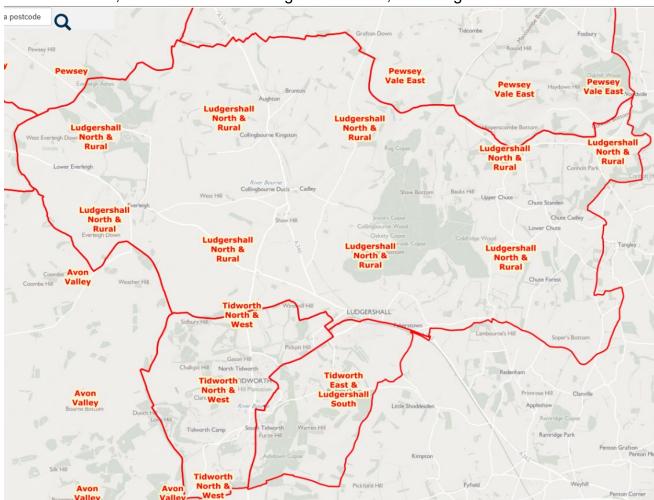
- 179. A number of parishes including Enford and Netheravon were now included within the Avon Valley Division. This included part of the parish of Durrington, the remainder of which was included within the Durrington Division. Durrington was presently within the Amesbury Area Board, and very closely connected with the town of Amesbury.
- 180. The Committee did not believe splitting parishes between Area Boards was sensible or desirable given the potential administrative confusion and community difficulty this could, and had, created in the past. It therefore resolved not to split a parish between different Area Boards.
- 181. In addition to not wishing to split a parish by including the Avon Valley Division within Tidworth Area Board, the Committee considered that the parishes running south from Enford in any case had closer connections to the Amesbury notwithstanding their previous inclusion within the Tidworth community area.
- 182. As such, Tidworth area would continue to comprise only three divisions. As noted above at present there was an administrative arrangement with Pewsey. It was not considered appropriate to merge Tidworth with Amesbury given the disparity in size, character and focus.
- 183. It was therefore appropriate to continue to include the areas of Pewsey and Tidworth in an area committee, which would enable Members from one to substitute for the other if

Area Board Boundary Review 2020 - Final Recommendations of the Electoral Review Committee necessary.

- 184. The Committee felt this had ensured effective administration whilst retaining the community cohesiveness of both areas, and that the approach was suitable for Pewsey and Marlborough.
- 185. As the Marlborough area would now also only have three members, the Committee considered whether such an arrangement could be extended to cover all three areas in an Eastern Wiltshire Area Committee. Given the existing arrangement with Tidworth and Pewsey, the Committee did not consider such cooperation would be inappropriate given other arrangements such as the Eastern Area Planning Committee and agreed all three community areas could appropriately substitute for one another.

## Proposed Area Board

186. Accordingly, it was proposed that the Area Board comprise the Divisions of Tidworth North and West, Tidworth East and Ludgershall South, and Ludgershall North and Rural.



- 187. The Committee also agreed that there should be an Eastern Wiltshire Area Committee, shown overleaf, which would appoint members to Marlborough, Pewsey and Tidworth Area Boards to enable substitution between the Area Boards.
- 188. Whilst each Area Board would meet separately, appoint their own chairmen and decide on community grants, the Committee did recommend that the Eastern Wiltshire Area Committee should meet as a group several times a year in order to enable closer cooperation on wider community issues.

Eastern Wiltshire Area Committee Elcombe Chiseldon Lambourn Aldbourne Woodlands St and Ramsbury Mary Whittonditch Chilton F Axford Marlborough West OROUGH MARLE HUNGERFORD West Overton Marlborough East Inkpen rton Ham **Pewsey Vale** Alton Barnes East **Pewsey Vale** Buttern East Grafton West Pewsey Woodborough Tidcombe Wilsford Brunton ham Dean Ludgershall Everleigh Chute Stan North and Rural Enford Enham Fittleton Alamein **Tidworth East** Figheldean Ludgershall ANDOVER South Tidworth North and West

## Consultation on Draft Recommendations

- 189. 9 comments were received to the online survey, with 8 being in agreement and 1 being in disagreement.
- 190. Comments in agreement included that the proposal evened out the population in each area and represented the natural community area. A comment confirmed Tidworth Town Council supported the proposals, including the use of a substitute arrangement with Pewsey and Marlborough.

- 191. The comment in disagreement was in fact disagreeing with the extent of one of the Electoral Divisions, which have already been confirmed by the LGBCE.
- 192. Therefore, following consideration of comments and discussion, the Committee agreed to recommend Full Council approve the Area Board as proposed in the Draft Recommendations, for the reasons set out above.

# **Recommendation 15**

That the Tidworth Area Board comprise the Divisions of Tidworth North and West, Tidworth East and Ludgershall South, and Ludgershall North and Rural.

That the Eastern Wiltshire Area Committee comprise the Divisions of Marlborough, Pewsey and Tidworth Area Boards, to enable where appropriate the use of substitution arrangements.

#### **Trowbridge**

#### **Current Area Board**

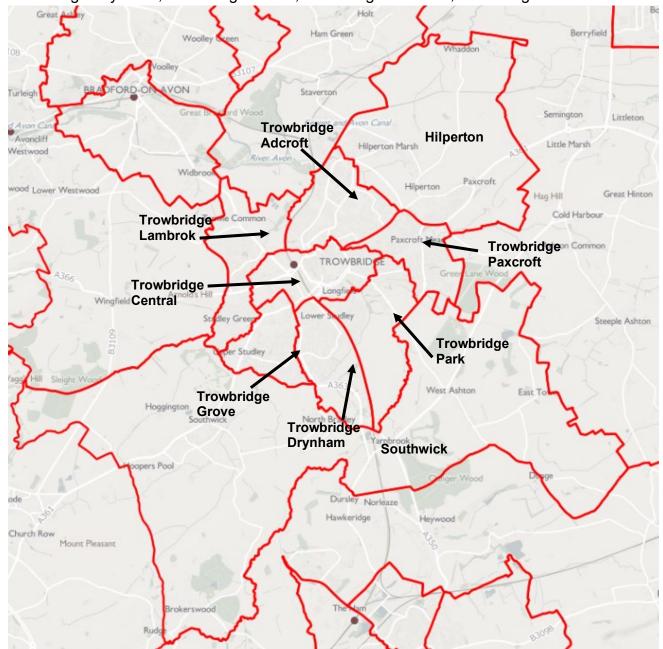
193. The existing Area Board comprises the Divisions of Hilperton, Southwick, Trowbridge Adcroft, Trowbridge Paxcroft, Trowbridge Park, Trowbridge Drynham, Trowbridge Grove, Trowbridge Lambrok, Trowbridge Central.



# **Preparation of Draft Recommendations**

- 194. No changes had been made to the external boundaries of the area as a result of the Electoral Review of Wiltshire Council. It was not considered there was any justification for the inclusion of additional Divisions.
- 195. The Committee agreed that it remained appropriate that the Divisions of Southwick and Hilperton remain within the Area Board, as given the close proximity of the town there were no other areas more appropriate to include them with.

196. Accordingly, it was proposed that the Area Board continue to comprise the Divisions of Hilperton, Southwick, Trowbridge Adcroft, Trowbridge Paxcroft, Trowbridge Park, Trowbridge Drynham, Trowbridge Grove, Trowbridge Lambrok, Trowbridge Central.



#### Consultation on Draft Recommendations

- 197. No comments were received on the proposal on the online survey. An additional comment was received from North Bradley Parish Council accepting the proposal.
- 198. Therefore, it was agreed to recommend Full Council approve the Area Board as proposed in the Draft Recommendations, for the reasons set out above.

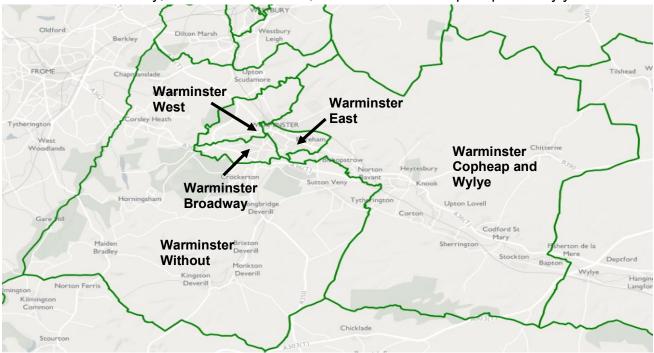
#### **Recommendation 16**

That the Trowbridge Area Board comprise the Divisions of Hilperton, Southwick, Trowbridge Adcroft, Trowbridge Paxcroft, Trowbridge Park, Trowbridge Drynham, Trowbridge Grove, Trowbridge Lambrok, and Trowbridge Central.

#### **Warminster**

#### Consultation on Draft Recommendations

199. The existing Area Board comprises the Divisions of Warminster West, Warminster East, Warminster Broadway, Warminster Without, and Warminster Copheap and Wylye.

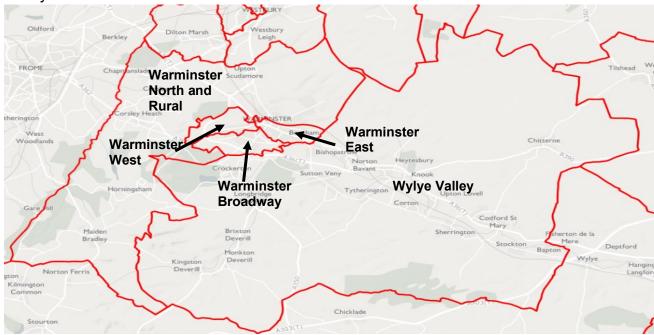


# **Preparation of Draft Recommendations**

- 200. No areas external to the present Area Board were included in the incoming Divisions as a result of the Electoral Review of Wiltshire Council.
- 201. The Committee did not consider there were reasons of community or geography to include other Divisions such as Till Valley or Mere.

## Proposed Area Board

202. Accordingly, it was proposed that the Area Board comprise the Divisions of Warminster West, Warminster East, Warminster Broadway, Warminster North and Rural, and Wylye Valley.



Area Board Boundary Review 2020 - Final Recommendations of the Electoral Review Committee Consultation on Draft Recommendations

- 203. 3 comments were received to the online survey, all in agreement with the proposal. It was stated that the proposal included all villages with good links to Warminster and use its facilities. 1 comment was from Upper Deverills Parish Council noting no impact on its parishes.
- 204. A comment was also received from Chapmanslade Parish Council, who raised no concerns with the proposal.
- 205. There being no concerns raised, it was therefore agreed to recommend Full Council approve the Area Board as proposed in the Draft Recommendations, for the reasons set out above.

## **Recommendation 17**

That the Warminster Area Board comprise the Divisions of Warminster West, Warminster East, Warminster Broadway, Warminster North and Rural, and Wylye Valley.

#### Westbury

#### **Current Area Board**

206. The existing Area Board comprises the Divisions of Westbury North, Westbury East, Westbury West, and Ethandune.



# Preparation of Draft Recommendations

- 207. The parish of Coulston was no longer within the Ethandune Division, but no areas external to the current Area Board had been included with the incoming Divisions.
- 208. It was not considered appropriate to include any Divisions from within the Warminster area, the closest of which included part of Warminster Town, which would therefore split the parish if included with Westbury. The parishes to the north were all in close proximity to Trowbridge and appropriately included in that community area.

# Proposed Area Board

209. Accordingly, it was proposed that the Area Board continue to comprise the Divisions of Westbury West, Westbury East, Westbury North, and Ethandune.



- Area Board Boundary Review 2020 Final Recommendations of the Electoral Review Committee Consultation on Draft Recommendations
- 210. 2 comments were received to the online survey, both in agreement with the proposal with 1 noting there was no change in the Electoral Divisions included.
- 211. There being no concerns raised, it was therefore agreed to recommend Full Council approve the Area Board as proposed in the Draft Recommendations, for the reasons set out above.

# **Recommendation 18**

That the Westbury Area Board comprise the Divisions of Westbury East, Westbury North, Westbury West, and Ethandune.



## **Proposed allocation of Electoral Divisions to Area Boards 2021**

#### Amesbury Area Board

Divisions - Amesbury East and Bulford, Amesbury West, Amesbury South, Avon Valley, Durrington, Till Valley.

Parishes - Amesbury, Berwick St James, Bulford, Durnford, Durrington, Enford, Figheldean, Fittleton cum Haxton, Great Wishford, Milston, Netheravon, Orcheston, Shrewton, South Newton, Stapleford, Tilshead, Wilsford cum Lake, Winterbourne Stoke, Woodford.

## Bradford on Avon Area Board

Divisions - Bradford on Avon North, Bradford on Avon South, Holt, Winsley and Westwood.

Parishes - Atworth, Bradford on Avon, Holt, Limpley Stoke, Monkton Farleigh, South Wraxall, Staverton, Westwood, Wingfield, Winsley.

#### Calne Area Board

Divisions - Calne North, Calne Central, Calne Chilvester and Abberd, Calne South, Calne Rural.

Parishes - Bremhill, Calne, Calne Without, Cherhill, Compton Bassett, Heddington, Hilmarton.

## Chippenham and Villages Area Board

Divisions - By Brook, Kington, Chippenham Cepen Park and Derriards, Chippenham Cepen Park and Hunters Moon, Chippenham Hardenhuish, Chippenham Hardens and Central, Chippenham Monkton, Chippenham Lowden and Rowden, Chippenham Pewsham, Chippenham Sheldon.

Parishes - Biddestone, Castle Combe, Chippenham, Chippenham Without, Christian Malford, Grittleton, Hullavington, Kington Langley, Kington St Michael, Langley Burrell Without, Nettleton, North Wraxall, Seagry, Stanton St Quintin, Sutton Benger, Yatton Keynell.

#### Corsham Area Board

Divisions - Box and Colerne, Corsham Pickwick, Corsham Ladbrook, Corsham Without and Box Hill.

Parishes - Box, Colerne, Corsham, Lacock.

#### **Devizes Area Board**

Divisions - Bromham, Rowde and Roundway, Devizes South, Devizes East, Devizes North, Devizes Rural West, The Lavingtons, Urchfont and Bishops Cannings.

Parishes - Bishops Cannings, Bromham, Bulkington, Cheverell Magna, Coulston, Devizes, Easterton, Erlestoke, Etchilhampton, Little Cheverell, Market Lavington, Marston, Potterne, Poulshot, Rowde, Seend, Stert, Urchfont, West Lavington, Worton.

#### Malmesbury Area Board

Divisions - Brinkworth, Malmesbury, Minety, Sherston.

Parishes - Ashton Keynes, Brinkworth, Brokenborough, Charlton (nr Malmesbury),

Area Board Boundary Review 2020 - Final Recommendations of the Electoral Review Committee Crudwell, Dauntsey, Easton Grey, Great Somerford, Hankerton, Lea and Cleverton, Leigh, Little Somerford, Luckington, Malmesbury, Minety, Norton, Oaksey, Sherston, Sopworth, St Paul Malmesbury Without.

## Marlborough Area Board

Divisions - Aldbourne and Ramsbury, Marlborough East, Marlborough West.

Parishes - Aldbourne, Avebury, Baydon, Berwick Bassett, Chilton Foliat, East Kennett, Froxfield, Fyfield, Marlborough, Mildenhall, Ogbourne St Andrew, Ogbourne St George, Preshute, Ramsbury, Savernake, West Overton, Winterbourne Monkton.

#### Melksham Area Board

Divisions - Bowerhill, Melksham East, Melksham Forest, Melksham South, Melksham Without North and Shurnhold, Melksham Without West and Rural.

Parishes - Broughton Gifford, Great Hinton, Keevil, Melksham, Melksham Without, Semington, Steeple Ashton.

## Pewsey Area Board

Divisions - Pewsey, Pewsey Vale East, Pewsey Vale West.

Parishes - All Cannings, Alton, Beechingstoke, Charlton, Chirton, Easton, Froxfield, Manningford, Marden, Milton Lilbourne, North Newnton, Patney, Pewsey, Rushall, Stanton St Bernard, Upavon, Wilcot, Huish and Oare, Wilsford, Woodborough, Wootton Rivers, Burbage, Buttermere, Grafton, Ham, Great Bedwyn, Little Bedwyn, Shalbourne, Tidcombe and Fosbury.

# Royal Wootton Bassett and Cricklade Area Board

Divisions - Cricklade and Latton, Lyneham, Purton, Royal Wootton Bassett East, Royal Wootton Bassett North, Royal Wootton Bassett South and West.

Parishes - Braydon, Broad Town, Broad Hinton, Clyffe Pypard, Cricklade, Latton, Lydiard Milicent, Lydiard Tregoze, Lyneham and Bradenstoke, Marston Maisey, Purton, Royal Wootton Bassett, Tockenham, Winterbourne Bassett.

#### Salisbury Area Board

Divisions - Salisbury Bemerton, Salisbury Fisherton and Bemerton Village, Salisbury Harnham East, Salisbury Harnham West, Salisbury St Edmund's, Salisbury St Francis and Stratford, Salisbury Milford, Salisbury St Paul's.

Parishes - Salisbury

#### Southern Area Board

Divisions - Alderbury and Whiteparish, Downton and Ebble Valley, Laverstock, Old Sarum and Lower Bourne Valley, Redlynch and Lanford, Winterslow and Upper Bourne Valley

Parishes - Alderbury, Allington, Britford, Cholderton, Clarendon Park, Coombe Bissett, Downton, Firsdown, Grimstead, Idmiston Landford, Laverstock &Ford, Newton Tony, Odstock, Pitton and Farley, Redlynch, West Dean, Whiteparish, Winterbourne, Winterslow.

#### South West Wiltshire Area Board

Divisions - Fovant and Chalke Valley, Mere, Nadder Valley, Tisbury, Wilton. Parishes - Alvediston, Ansty, Barford St Martin, Berwick St John, Berwick St Leonard, Bishopstone, Bowerchalke, Broadchalke, Burcombe Without, Chicklade, Chilmark, Compton Chaberlayne, Dinton, Donhead St Andrew, Donhead St Mary, East Knoyle, Ebbesborne Wake, Fonthill Gifford, Kilmington, Mere, Netherhampton, Quidhampton, Sedgehill and Semley, Stourton with Gasper, Steeple Langford, Stratford Tony, Sutton Mandeville, Swallowcliffe, Teffont, Tisbury, Tollard Royal, West Knoyle, West Tisbury, Wilton, Wylye, Zeals.

#### Tidworth Area Board

Divisions - Tidworth North and West, Tidworth East and Ludgershall South, Ludgershall North and Rural

Parishes - Chute, Chute Forest, Collingbourne Ducis, Collingbourne Kingston, Everleigh, Ludgershall, Tidworth.

## Trowbridge Area Board

Divisions - Hilperton, Southwick, Trowbridge Adcroft, Trowbridge Central, Trowbridge Drynham, Trowbridge Grove, Trowbridge Lambrok, Trowbridge Park, Trowbridge Paxcroft.

Parishes - Hilperton, North Bradley, Southwick, Trowbridge, West Ashton.

#### Warminster Area Board

Divisions - Warminster Broadway, Warminster North and Rural, Warminster East, Warminster West, Wylye Valley.

Parishes - Bishopstrow, Boyton, Brixton Deverill, Chapmanslade, Chitterne, Codford, Corsley, Heytesbury, Horningsham, Kingston Deverill, Knook, Longbridge Deverill, Maiden Bradley with Yarnfield, Norton Bavant, Sherrington, Stockton, Sutton Veny, Upton Lovell, Upton Scudamore, Warminster.

#### Westbury Area Board

Divisions - Ethandune, Westbury East, Westbury North, Westbury West.

Parishes - Bratton, Dilton Marsh, Edington, Heywood, Westbury.